

Government Gazette

OF THE STATE OF

NEW SOUTH WALES

Week No. 43/2013

Friday, 25 October 2013

Published under authority by Department of Premier and Cabinet Level 23, 50 Bridge Street, SYDNEY NSW 2000

Phone: 9321 3356 Fax: 9232 4796 Email: nswgazette@pco.nsw.gov.au

CONTENTS

Number 138	
SPECIAL SUPPLEMENT	
Department of Trade and Investment, Regional Infrastructure and Services – Lands – Grafton Office	4559
Animal Diseases and Animal Pests (Emergency Outbreaks) Act 1991	4560
Randwick City Council – Renaming of Road	
Kandwick City Council – Kenanning of Koad	4300
Number 139	
SPECIAL SUPPLEMENT	
Rural Fires Act 1997	4561
Number 140	
SPECIAL SUPPLEMENT	
Rural Fires Act 1997	4565
Number 141	
Number 141 LEGISLATION	
	4569
LEGISLATION Online notification of the making of Statutory	4569
LEGISLATION Online notification of the making of Statutory Instruments	
LEGISLATION Online notification of the making of Statutory Instruments OFFICIAL NOTICES Roads and Maritime Services	4570
LEGISLATION Online notification of the making of Statutory Instruments OFFICIAL NOTICES Roads and Maritime Services Department of Trade and Investment, Regional Infrastructure and Services	4570 4577
LEGISLATION Online notification of the making of Statutory Instruments OFFICIAL NOTICES Roads and Maritime Services Department of Trade and Investment, Regional Infrastructure and Services Primary Industries	4570 4577 4580
Legislation Online notification of the making of Statutory Instruments OFFICIAL NOTICES Roads and Maritime Services Department of Trade and Investment, Regional Infrastructure and Services Primary Industries	4570 4577 4580 4582
LEGISLATION Online notification of the making of Statutory Instruments	4570 4577 4580 4582 4602
Legislation Online notification of the making of Statutory Instruments OFFICIAL NOTICES Roads and Maritime Services Department of Trade and Investment, Regional Infrastructure and Services Primary Industries	4570 4577 4580 4582 4602
LEGISLATION Online notification of the making of Statutory Instruments	4570 4577 4580 4582 4602

DEADLINES

Attention Advertisers . . .

Government Gazette inquiry times are: Monday to Friday: 8.30 am to 4.30 pm

Phone: (02) 9321 3356 Fax: (02) 9232 4796 Email: nswgazette@pco.nsw.gov.au

GOVERNMENT GAZETTE DEADLINES

Close of business every Wednesday

Except when a holiday falls on a Friday, deadlines will be altered as per advice given on this page.

Special Supplements

A Special Supplement or Extraordinary Supplement is a document which has a legal requirement to commence on a certain date and time. Release of Publication is required on the same day. The request for a Supplement is received from the department to the *Government Gazette* by telephone. The copy must be accompanied by a letter or email requesting the Supplement and signed by a Minister or Head of a Department.

NOTE: Advance notice of a Special Supplement is essential as early as possible on the day required. On Thursdays early notice is a priority and when possible notice should be given a day prior being the Wednesday.

Please Note:

• Only electronic lodgement of Gazette contributions will be accepted. If you have not received a reply confirming acceptance of your email by the close of business on that day please phone 9321 3356.

Department of Finance and Services Tenders

SUPPLIES AND SERVICES FOR THE PUBLIC SERVICE

Information in relation to the Department of Finance and Services proposed, current and awarded tenders is available on:

http://www.tenders.nsw.gov.au

SEE the Government Gazette website at: http://nsw.gov.au/gazette



Government Gazette

OF THE STATE OF

NEW SOUTH WALES

Number 138 Friday, 18 October 2013

Published under authority by the Department of Premier and Cabinet

SPECIAL SUPPLEMENT

Department of Trade and Investment, Regional Infrastructure and Services

LANDS

GRAFTON OFFICE

49-51 Victoria Street, Grafton NSW 2460 (PO Box 2185, Dangar NSW 2309) Phone: 1300 886 235 Fax: (02) 6642 5375

NOTICE OF INTENTION TO CREATE RELEVANT INTEREST OVER CROWN RESERVE

I, ANDREW STONER, Minister administering the Crown Lands Act 1989, pursuant to section 34A (2) (b) of the Crown Lands Act 1989, provide notice that the Crown reserve specified in Column 3 is to be used or occupied under the relevant interest (a lease) for the purposes set out in Column 1 by the party specified in Column 2 of the Schedule.

ANDREW STONER, M.P.,

Minister for Regional Infrastructure and Services and Minister administering the Crown Lands Act 1989

SCHEDULE

Column 1

Airport Infrastructure:

Airport Infrastructure as a permitted use means any and all airport facilities, services, utilities and works associated with incidental to or ancillary to the lawful operations of Gold Coast Airport, including vegetation management to maintain the Obstacle Limitations Surface (OLS), installation and operation of an Instrument Landing System (ILS), aviation transport safety and security, and works associated with runway extension and/or enhancement.

and

Land Management:

Land Management as a permitted use means all land management practices and works related to the management of the Land including grazing management, vegetation management, weed control, pest control, fire control, soil management and erosion control, fencing and security. Land management may include works approved or required under development consent including environmental monitoring and remediation works. Management of the Land may extend also to the granting of rights of access and use to a third party e.g. for equestrian activities, investigations or research, grazing, environmental monitoring etc

Column 2 Column 3

Gold Coast Airports Reserve No.: 59360

Pty Limited Purpose: Public Recreation Notified: 3 Dec 1926

Land District: Murwillumbah Local Government Area: Tweed Shire Council

Parish: Terranora County: Rous

Locality: Tweed Heads West

File Ref: 09/15222

DEPARTMENT OF PRIMARY INDUSTRIES

ANIMAL DISEASES AND ANIMAL PESTS (EMERGENCY OUTBREAKS) ACT 1991

Section 28

Extension of Importation Order – Abalone (No. 10)

I, THERESE MARGARET WRIGHT, Deputy Chief Veterinary Officer, with the powers the Minister has delegated to me pursuant to section 67 of the Animal Diseases and Animal Pests (Emergency Outbreaks) Act 1991 ('the Act') and pursuant to sections 28 and 29 of the Act extend the operation of the importation order titled "Importation Order – Abalone (No. 10)" dated 20 September 2013 and published in the *NSW Government Gazette* No. 115 on 23 September 2013 at pages 4177-4179 for a further period of 30 days from the date this notice is published in the *NSW Government Gazette*.

Dated this 14th day of October 2013.

THERESE MARGARET WRIGHT, Deputy Chief Veterinary Officer

RANDWICK CITY COUNCIL

Renaming of Road

RANDWICK CITY COUNCIL advises that in accordance with section 162.1 of the Roads Act 1993 and Part 2, Division 2, Clauses 7-10, Roads Regulations 2008 it has renamed the following road:

Location/Description	Proposed Road Name
Day Lane, Kingsford between Borrodale Road and Gardeners Road	Mary Hamer Lane Origin: Naming in honour of the founding Principal of St Spyridon College who passed away recently

No objections to the proposed name were received during the advertising period. RAY BROWNLEE, General Manager, Randwick City Council, 30 Frances Street, Randwick NSW 2031. [7239]

Authorised to be printed TONY DUCKMANTON, Government Printer.

ISSN 0155-6320



Government Gazette

OF THE STATE OF NEW SOUTH WALES

Number 139 Monday, 21 October 2013

Published under authority by the Department of Premier and Cabinet

RURAL FIRES ACT 1997

NOTIFICATION UNDER SECTION 99

IN pursuance of the powers conferred upon me by section 99 of the Rural Fires Act 1997, I, SHANE ALAN FITZSIMMONS, Commissioner of NSW Rural Fire Service, under delegation dated 20 February 2012, from the Hon. Michael Gallacher, M.L.C., Minister for Police and Emergency Services, do, by this notification direct that the lighting, maintenance or use of all fires in the open air, with the exception of the classes of fire as specified in Schedules 1, 2, 3, 4, 5, 6, 7, 8, 9, 10, 11, 12, 13, 14, 15, 16, 17, and 18 hereto, is prohibited in the parts of the State set out in Schedule A hereto, from 00:01 hours on Sunday, 20 October 2013 until further notice.

Dated 21 October 2013.

SHANE FITZSIMMONS, A.F.S.M.,

Commissioner

Schedule 1	Fire Fighting Activities
Schedule 2	Emergency Operations
Schedule 3	Fireworks
Schedule 4	Religious/Sacred Ceremonies
Schedule 5	Services and Utilities – Essential Repairs Maintenance
Schedule 6	Disposal of Waste/Putrescent Material
Schedule 7	Sugar Cane Harvesting
Schedule 8	Bitumen Roadworks
Schedule 9	Disposal of Diseased Animal Carcasses
Schedule 10	Bee Hive "Smokers"
Schedule 11	Electric or Gas Barbeques
Schedule 12	Charcoal Production
Schedule 13	Mining Operations
Schedule 14	Building Construction/Demolition – Urgent and Essential
Schedule 15	Exhaust Stacks for Gas Exploration, Collection, Drainage, Refining Facilities, Oil Refineries and Steel Works
Schedule 16	Hot Air Balloons
Schedule 17	Olympic Cauldron

Schedule 18 Any Other Fire Approved by NSW RFS

Commissioner

SCHEDULE 1

Fire Fighting Activities

Fire lit, maintained or used for the purpose of suppressing or controlling any existing bush fire; or for urgent repairs and/or maintenance of any firefighting or associated plant or equipment; or to provide food and refreshments for fire fighting personnel where such fire is lit, maintained or used under the direction of the Commissioner of the NSW Rural Fire Service, any officer of the NSW Fire Brigades, any officer authorised by the State Forests of New South Wales, any officer authorised by the Director General of the NSW National Parks and Wildlife Service, or any NSW Rural Fire Service Deputy Captain, Captain, Deputy Group Captain, Group Captain or Officer of the rank of Inspector or above, appointed pursuant to the provisions of the Rural Fires Act 1997 (NSW).

SCHEDULE 2

Emergency Operations

Fire lit, maintained or used in association with any cutting, welding and/or grinding apparatus used by an emergency services organisation within the meaning of the State Emergency and Rescue Management Act 1989 (NSW) for the purpose of any emergency operations provided that, as far as is practicable:

- (a) the fire is lit and maintained in a manner which will prevent the escape of fire, sparks or incandescent or burning material from the site of the emergency; and
- (b) adequate fire fighting equipment is provided at the site of the emergency to prevent the escape or spread of the fire.

SCHEDULE 3

Fireworks

Fireworks lit and maintained during a Total Fire Ban as part of an organised public display, theatrical display or technical non-display purpose, provided that;

(a) the person in charge of the display ('the responsible person") holds a current Pyrotechnicians Licence or a Fireworks Single Use Licence (FSUL) issued by WorkCover NSW and;

- (b) the responsible person complies with the requirements of the WorkCover NSW publication "Operational Conditions FIREWORKS Pyrotechnics and Single Use Licence Holders" and;
- (c) all fire, sparks or incandescent or burning material is extinguished at the conclusion of the display and prior to the responsible person leaving the site;
- (d) the display is conducted in a manner, which minimises the likelihood that fire, sparks or burning or incandescent material will impact on the land surrounding the display causing a fire;
- (e) precautions are taken to prevent the escape of fire, sparks or incandescent or burning material from the surrounding area;

The abovementioned requirements stipulate that the responsible person must notify, during business hours, not less than forty eight hours prior to the commencement of the fireworks display:

- (i) the NSW Rural Fire Service Zone or District Manager for that District if the place where the display is to be held is within a rural fire district; or
- (ii) the Officer In Charge of the nearest Fire and Rescue NSW fire station if the place where the display is to be held is within a fire district.

and comply with any direction or additional condition which may be imposed by that Officer, which may include a direction that the fireworks not be lit.

SCHEDULE 4

Religious/Sacred Ceremonies

Fire lit, maintained or used as part of a religious or sacred ceremony, including candles lit or maintained as part of a "Carols by Candlelight" celebration, provided that:

- (a) approval to use of the land on which the ceremony or celebration is to be held has been obtained in writing from:
 - the local authority for the area in which the land is located, if the land is controlled or managed by a local authority; or
 - (ii) in any other case, the owner or occupier of the land on which site the ceremony or celebration will be held;
- (b) the ceremony or celebration is held on an open area of land so that any naked flame is surrounded by ground that is clear of all combustible material for a distance of at least 20 metres;
- (c) each fire or flame is constantly under the direct control or supervision of a responsible adult person;
- (d) each fire or flame is extinguished at the conclusion of the ceremony or celebration and prior to the person having control or supervision of the fire or flame leaving the site;
- (e) the person who obtained the consent of the local authority or the owner or occupier of the land to conduct the ceremony or celebration must ensure that all necessary steps are taken to prevent the escape of fire, sparks or incandescent or burning material from the site; and
- (f) the person who obtained the consent of the local authority or the owner or occupier of the land to conduct the ceremony or celebration must, not less

than six hours prior to the commencement of the ceremony or celebration, notify:

- the NSW Rural Fire Service Zone or District Manager for that district, If the place where the ceremony or celebration is to be held is within a rural fire district; or
- (ii) the Officer in Charge of the nearest NSW Fire Brigades fire station if the place where the ceremony or celebration is to be held is within a fire district

and comply with any direction or additional condition which may be imposed by that officer which may include a direction that the fire or candles not to be lit.

SCHEDULE 5

Services & Utilities – Essential Repairs/Maintenance

Fire lit, maintained or used by, or under the authority of, a provider of energy, telecommunications, water, transport or waste removal/disposal services, in connection with the urgent and essential:

- (a) repairs; or
- (b) maintenance

of facilities or equipment required for the continuation of the supply or provision of power, light, heat, cooling, refrigeration, communication, water, transport or sewerage provided that:

- (a) the fire is lit and maintained in a manner which will prevent the escape of fire, sparks or incandescent or burning material from the site of the works;
- (b) adequate fire fighting equipment is provided at the site of the works to prevent the escape or spread of the fire.

SCHEDULE 6

Disposal of Waste/Putrescent Material

Fire lit, maintained or used by a public authority as defined in the dictionary of the Rural Fires Act 1997 (NSW), for the disposal of waste or putrescent material likely to cause a health hazard provided that the fire is lit in a properly constructed incinerator designed to prevent the escape of fire, sparks or incandescent or burning material therefrom.

SCHEDULE 7

Sugar Cane Harvesting

Fire lit, maintained or used between the hours of 7 p.m. and 7 a.m. Australian Eastern Standard Summer Time for a purpose associated with the harvesting of sugar cane provided that:

- (a) the fire is lit and maintained in a manner which will prevent the escape of fire, sparks or incandescent or burning material from the area of cane which is to be harvested; and,
- (b) adequate fire fighting equipment is provided at the site of the fire to prevent the escape or spread of the fire,
- (c) the fire is under the direct control of a responsible adult person, present at all times until it is fully extinguished.
- (d) the person who lights the fire has complied with the requirements of section 87 of the Rural Fires Act 1997.

SCHEDULE 8

Bitumen Roadworks

Fire lit or maintained or used for the purpose of heating bitumen in tankers, sprayers, storage units, mobile asphalt plants, mobile asphalt pavers and pavement recycling machines for road repair and construction works provided that:

- (a) the fire is lit and maintained in a manner which will prevent the escape of fire, sparks or incandescent or burning material from the equipment; and
- (b) adequate fire fighting equipment is provided at the site of the works to prevent the escape or spread of the fire.

SCHEDULE 9

Disposal of Diseased Animal Carcasses

Fire lit or maintained or used for the purposes of disposal of diseased sheep, cattle, chicken or other deceased stock carcasses provided that:

- (a) the fire is lit and maintained in a manner which will prevent the escape of fire, sparks or incandescent or burning material from the site of the fire;
- (b) adequate fire fighting equipment is provided at the site of the fire to prevent the escape or spread of the fire:
- (c) the site of the fire is surrounded by ground that is clear of all combustible material for a distance of at least 30 metres;
- (d) a responsible adult person is present at the site of the fire at all times while it is burning; and
- (e) prior to lighting such a fire, the person in charge of the operation must notify:
 - (i) the NSW Rural Fire Service Zone or District Manager for that district if the place where the fire is to be lit is within a rural fire district; or
 - (ii) the Officer in Charge of the nearest NSW Fire Brigades fire station if the place where the fire is to be lit is within a fire district

and comply with any direction or additional condition which may be imposed by that officer which may include a direction that the fire not be lit.

SCHEDULE 10

Bee Hive "Smokers"

Fire lit and maintained in a metal canister, known as a "bee hive smoker" used by apiarists to produce smoke for use in connection with the management of bees and bee hives, provided that:

- (a) the canister is a commercially available "bee hive smoker" designed to prevent the escape of sparks or incandescent or burning material;
- (b) the fuel for the canister is lit inside a building or vehicle by a responsible adult person and the canister is sealed prior to leaving the building or vehicle and being taken to the hives;
- (c) fire, sparks or incandescent or burning material is not permitted to escape from the canister in the open air;

- (d) the canister is not to be left unattended while it is alight;
- (e) the fuel is totally extinguished inside a building or vehicle by the responsible adult person at the completion of use.

SCHEDULE 11

Electric or Gas Barbeques

- 1. Fire lit, maintained or used for the purpose of food preparation on a gas or electric appliance provided that:
 - (a) the appliance is under the direct control of a responsible adult person, present at all times while it is operating;
 - (b) no combustible material of any kind is allowed within two metres of the appliance while it is operating;
 - (c) a system of applying an adequate stream of water is available for immediate and continuous use; and
 - (i) the appliance is located on land on which is erected a permanent private dwelling and is not more than twenty metres from that dwelling; or
 - (ii) where the appliance is not on land on which is erected a permanent private dwelling, both the appliance and the land on which it is located have been approved for the purpose by:
 - the council of the area or:
 - if the land is acquired or reserved under the National Parks and Wildlife Act 1974, the National Parks and Wildlife Service; or
 - if the land is within a state forest, Forests NSW.

SCHEDULE 12

Charcoal Production

Fire lit, maintained or used in accordance with Regulation 28 (1) (a) of the Rural Fires Regulation 2002 (NSW), for the production of charcoal (but not for the destruction of waste arising therefrom) provided that:

- (a) the fire is lit and maintained in a manner which will prevent the escape of fire, sparks or incandescent or burning material from the site of the works; and
- (b) adequate fire fighting equipment is provided at the site of the works to prevent the escape or spread of the fire.

SCHEDULE 13

Mining Operations

Fire lit, maintained or used in association with the cutting, welding and/or grinding apparatus used for the purpose of the urgent and essential maintenance and repair of mining equipment provided that:

- (a) the cutting, welding and/or grinding apparatus is used in a manner which will prevent the escape of fire, sparks or incandescent or burning material from the site of the works; and
- (b) adequate fire fighting equipment is provided at the site of the works to prevent the escape or spread of the fire.

SCHEDULE 14

Building Construction/Demolition – Urgent and Essential

Fire lit, maintained or used in association with welding, cutting and grinding work undertaken in the course of urgent and essential construction or demolition of buildings provided that:

- (a) the fire is lit and maintained in a manner which will prevent the escape of fire, sparks or incandescent or burning material from the site of the works;
- (b) adequate fire fighting equipment is provided at the site of the works to prevent the escape or spread of the fire; and
- (c) if the work is to be carried out above the normal ground or floor level the area below the works must be totally free of combustible material and any fire, spark or incandescent material must be prevented from falling to that area.
- (d) prior to lighting the fire, the person in charge of the work must notify:
 - the NSW Rural Fire Service Zone or District Manager for that district, If the site of the work is within a rural fire district; or
 - (ii) the Officer in Charge of the nearest NSW Fire Brigades fire station if the site of the work is within a fire district

and comply with any direction or additional condition which may be imposed by that officer which may include a direction that the fire not to be lit.

SCHEDULE 15

Exhaust Stacks for Gas Exploration, Collection, Drainage, Refining Facilities, Oil Refineries and Steel Works

Fire lit, maintained or used to dispose of gaseous exhaust emissions through a chimney in connection with the exploration, collection, drainage, refining, manufacture or purification of gas, oil or metal provided that: the fire is lit and maintained in a manner which will prevent the escape of fire, sparks or incandescent or burning materials from the site of the exploration, collection, drainage, refining or manufacturing facility.

SCHEDULE 16 Hot Air Balloons

Fire lit, maintained or used in order to conduct commercial hot air balloon flying operations provided that:

- (a) not more than twelve hours prior to lighting such a fire the pilot must notify:
 - the NSW Rural Fire Service State Operations Centre on 1800 679 737 of the proposed flight; and
 - (ii) the NSW Rural Fire Service Zone or District Manager for the launch site if within the rural fire district and for each rural fire district on the proposed flight path; and

(iii) the NSWFB Officer in Charge of the nearest NSW Fire Brigades fire station if the launch site is within the NSWFB fire district,

and comply with any direction or additional condition, which may be, imposed by the RFS or NSWFB, which may include a direction that the fire is not to be lit. The contact details for the RFS Zone or District Manager/s may be obtained from the RFS State Operations Centre on 1800 679 737 and the contact details for NSWFB may be obtained from the NSWFB Communications Centre on 1800 422 281:

- (b) at the time the balloon is launched:
 - (i) the ambient air temperature is less than 30 degrees Celsius; and
 - (ii) the average wind speed measured at ground level is less than 20 kilometres per hour;
- (c) the take off site is clear of all combustible material within a 3 metre radius of the balloon burner;
- (d) the balloon has landed and all burners and pilot lights are extinguished by no later than 2 hours after sunrise;
- (e) any sighting of smoke or fire observed from the air is immediately reported to the NSW Fire Brigades via the Telstra "000" emergency system;
- (f) the fire is lit and maintained in a manner which will prevent the escape of fire, sparks or incandescent or burning material from the balloon; and
- (g) adequate fire fighting equipment is carried in the balloon and by the ground/retrieval party to prevent the escape or spread of the fire.

SCHEDULE 17

Olympic Cauldron

Fire lit and maintained by the Sydney Olympic Park Authority in the "Olympic Cauldron" erected at Sydney Olympic Park.

SCHEDULE 18

Any Other Fire Approved by NSW RFS Commissioner

Any fire, the lighting or maintenance of which is approved in writing by the Commissioner of the NSW Rural Fire Service, provided that the person who lights or maintains the fire complies with any conditions imposed by the Commissioner in relation to that fire.

SCHEDULE A

Greater Hunter Greater Sydney Region Illawarra/Shoalhaven Central Ranges

Authorised to be printed TONY DUCKMANTON, Government Printer.

ISSN 0155-6320



Government Gazette

OF THE STATE OF NEW SOUTH WALES

Number 140 Wednesday, 23 October 2013

Published under authority by the Department of Premier and Cabinet

RURAL FIRES ACT 1997

NOTIFICATION UNDER SECTION 99

IN pursuance of the powers conferred upon me by section 99 of the Rural Fires Act 1997, I, SHANE ALAN FITZSIMMONS, Commissioner of NSW Rural Fire Service, under delegation dated 20 February 2012, from the Hon. Michael Gallacher, M.L.C., Minister for Police and Emergency Services, do, by this notification direct that the lighting, maintenance or use of all fires in the open air, with the exception of the classes of fire as specified in Schedules 1, 2, 3, 4, 5, 6, 7, 8, 9, 10, 11, 12, 13, 14, 15, 16, 17, and 18 hereto, is prohibited in the parts of the State set out in Schedule A hereto, from 00:01 hours to 23:59 hours on Wednesday, 23 October 2013.

Dated 23 October 2013.

SHANE FITZSIMMONS, A.F.S.M.,

Commissioner

Schedule 1	Fire Fighting Activities
Schedule 2	Emergency Operations
Schedule 3	Fireworks
Schedule 4	Religious/Sacred Ceremonies
Schedule 5	Services and Utilities – Essential Repairs Maintenance
Schedule 6	Disposal of Waste/Putrescent Material
Schedule 7	Sugar Cane Harvesting
Schedule 8	Bitumen Roadworks
Schedule 9	Disposal of Diseased Animal Carcasses
Schedule 10	Bee Hive "Smokers"
Schedule 11	Electric or Gas Barbeques
Schedule 12	Charcoal Production
Schedule 13	Mining Operations
Schedule 14	Building Construction/Demolition – Urgent and Essential
Schedule 15	Exhaust Stacks for Gas Exploration, Collection, Drainage, Refining Facilities, Oil Refineries and Steel Works
Schedule 16	Hot Air Balloons
Schedule 17	Olympic Cauldron

Schedule 18 Any Other Fire Approved by NSW RFS

Commissioner

SCHEDULE 1

Fire Fighting Activities

Fire lit, maintained or used for the purpose of suppressing or controlling any existing bush fire; or for urgent repairs and/or maintenance of any firefighting or associated plant or equipment; or to provide food and refreshments for fire fighting personnel where such fire is lit, maintained or used under the direction of the Commissioner of the NSW Rural Fire Service, any officer of the NSW Fire Brigades, any officer authorised by the State Forests of New South Wales, any officer authorised by the Director General of the NSW National Parks and Wildlife Service, or any NSW Rural Fire Service Deputy Captain, Captain, Deputy Group Captain, Group Captain or Officer of the rank of Inspector or above, appointed pursuant to the provisions of the Rural Fires Act 1997 (NSW).

SCHEDULE 2

Emergency Operations

Fire lit, maintained or used in association with any cutting, welding and/or grinding apparatus used by an emergency services organisation within the meaning of the State Emergency and Rescue Management Act 1989 (NSW) for the purpose of any emergency operations provided that, as far as is practicable:

- (a) the fire is lit and maintained in a manner which will prevent the escape of fire, sparks or incandescent or burning material from the site of the emergency; and
- (b) adequate fire fighting equipment is provided at the site of the emergency to prevent the escape or spread of the fire.

SCHEDULE 3

Fireworks

Fireworks lit and maintained during a Total Fire Ban as part of an organised public display, theatrical display or technical non-display purpose, provided that;

(a) the person in charge of the display ('the responsible person") holds a current Pyrotechnicians Licence or a Fireworks Single Use Licence (FSUL) issued by WorkCover NSW and;

- (b) the responsible person complies with the requirements of the WorkCover NSW publication "Operational Conditions FIREWORKS Pyrotechnics and Single Use Licence Holders" and;
- (c) all fire, sparks or incandescent or burning material is extinguished at the conclusion of the display and prior to the responsible person leaving the site;
- (d) the display is conducted in a manner, which minimises the likelihood that fire, sparks or burning or incandescent material will impact on the land surrounding the display causing a fire;
- (e) precautions are taken to prevent the escape of fire, sparks or incandescent or burning material from the surrounding area;

The abovementioned requirements stipulate that the responsible person must notify, during business hours, not less than forty eight hours prior to the commencement of the fireworks display:

- (i) the NSW Rural Fire Service Zone or District Manager for that District if the place where the display is to be held is within a rural fire district; or
- (ii) the Officer In Charge of the nearest Fire and Rescue NSW fire station if the place where the display is to be held is within a fire district.

and comply with any direction or additional condition which may be imposed by that Officer, which may include a direction that the fireworks not be lit.

SCHEDULE 4

Religious/Sacred Ceremonies

Fire lit, maintained or used as part of a religious or sacred ceremony, including candles lit or maintained as part of a "Carols by Candlelight" celebration, provided that:

- (a) approval to use of the land on which the ceremony or celebration is to be held has been obtained in writing from:
 - the local authority for the area in which the land is located, if the land is controlled or managed by a local authority; or
 - (ii) in any other case, the owner or occupier of the land on which site the ceremony or celebration will be held;
- (b) the ceremony or celebration is held on an open area of land so that any naked flame is surrounded by ground that is clear of all combustible material for a distance of at least 20 metres;
- (c) each fire or flame is constantly under the direct control or supervision of a responsible adult person;
- (d) each fire or flame is extinguished at the conclusion of the ceremony or celebration and prior to the person having control or supervision of the fire or flame leaving the site;
- (e) the person who obtained the consent of the local authority or the owner or occupier of the land to conduct the ceremony or celebration must ensure that all necessary steps are taken to prevent the escape of fire, sparks or incandescent or burning material from the site; and
- (f) the person who obtained the consent of the local authority or the owner or occupier of the land to conduct the ceremony or celebration must, not less

than six hours prior to the commencement of the ceremony or celebration, notify:

- the NSW Rural Fire Service Zone or District Manager for that district, If the place where the ceremony or celebration is to be held is within a rural fire district; or
- (ii) the Officer in Charge of the nearest NSW Fire Brigades fire station if the place where the ceremony or celebration is to be held is within a fire district

and comply with any direction or additional condition which may be imposed by that officer which may include a direction that the fire or candles not to be lit.

SCHEDULE 5

Services & Utilities – Essential Repairs/Maintenance

Fire lit, maintained or used by, or under the authority of, a provider of energy, telecommunications, water, transport or waste removal/disposal services, in connection with the urgent and essential:

- (a) repairs; or
- (b) maintenance

of facilities or equipment required for the continuation of the supply or provision of power, light, heat, cooling, refrigeration, communication, water, transport or sewerage provided that:

- (a) the fire is lit and maintained in a manner which will prevent the escape of fire, sparks or incandescent or burning material from the site of the works;
- (b) adequate fire fighting equipment is provided at the site of the works to prevent the escape or spread of the fire.

SCHEDULE 6

Disposal of Waste/Putrescent Material

Fire lit, maintained or used by a public authority as defined in the dictionary of the Rural Fires Act 1997 (NSW), for the disposal of waste or putrescent material likely to cause a health hazard provided that the fire is lit in a properly constructed incinerator designed to prevent the escape of fire, sparks or incandescent or burning material therefrom.

SCHEDULE 7

Sugar Cane Harvesting

Fire lit, maintained or used between the hours of 7 p.m. and 7 a.m. Australian Eastern Standard Summer Time for a purpose associated with the harvesting of sugar cane provided that:

- (a) the fire is lit and maintained in a manner which will prevent the escape of fire, sparks or incandescent or burning material from the area of cane which is to be harvested; and,
- (b) adequate fire fighting equipment is provided at the site of the fire to prevent the escape or spread of the fire,
- (c) the fire is under the direct control of a responsible adult person, present at all times until it is fully extinguished.
- (d) the person who lights the fire has complied with the requirements of section 87 of the Rural Fires Act 1997.

SCHEDULE 8

Bitumen Roadworks

Fire lit or maintained or used for the purpose of heating bitumen in tankers, sprayers, storage units, mobile asphalt plants, mobile asphalt pavers and pavement recycling machines for road repair and construction works provided that:

- (a) the fire is lit and maintained in a manner which will prevent the escape of fire, sparks or incandescent or burning material from the equipment; and
- (b) adequate fire fighting equipment is provided at the site of the works to prevent the escape or spread of the fire.

SCHEDULE 9

Disposal of Diseased Animal Carcasses

Fire lit or maintained or used for the purposes of disposal of diseased sheep, cattle, chicken or other deceased stock carcasses provided that:

- (a) the fire is lit and maintained in a manner which will prevent the escape of fire, sparks or incandescent or burning material from the site of the fire;
- (b) adequate fire fighting equipment is provided at the site of the fire to prevent the escape or spread of the fire:
- (c) the site of the fire is surrounded by ground that is clear of all combustible material for a distance of at least 30 metres;
- (d) a responsible adult person is present at the site of the fire at all times while it is burning; and
- (e) prior to lighting such a fire, the person in charge of the operation must notify:
 - (i) the NSW Rural Fire Service Zone or District Manager for that district if the place where the fire is to be lit is within a rural fire district; or
 - (ii) the Officer in Charge of the nearest NSW Fire Brigades fire station if the place where the fire is to be lit is within a fire district

and comply with any direction or additional condition which may be imposed by that officer which may include a direction that the fire not be lit.

SCHEDULE 10

Bee Hive "Smokers"

Fire lit and maintained in a metal canister, known as a "bee hive smoker" used by apiarists to produce smoke for use in connection with the management of bees and bee hives, provided that:

- (a) the canister is a commercially available "bee hive smoker" designed to prevent the escape of sparks or incandescent or burning material;
- (b) the fuel for the canister is lit inside a building or vehicle by a responsible adult person and the canister is sealed prior to leaving the building or vehicle and being taken to the hives;
- (c) fire, sparks or incandescent or burning material is not permitted to escape from the canister in the open air;

- (d) the canister is not to be left unattended while it is alight;
- (e) the fuel is totally extinguished inside a building or vehicle by the responsible adult person at the completion of use.

SCHEDULE 11

Electric or Gas Barbeques

- 1. Fire lit, maintained or used for the purpose of food preparation on a gas or electric appliance provided that:
 - (a) the appliance is under the direct control of a responsible adult person, present at all times while it is operating;
 - (b) no combustible material of any kind is allowed within two metres of the appliance while it is operating;
 - (c) a system of applying an adequate stream of water is available for immediate and continuous use; and
 - the appliance is located on land on which is erected a permanent private dwelling and is not more than twenty metres from that dwelling; or
 - (ii) where the appliance is not on land on which is erected a permanent private dwelling, both the appliance and the land on which it is located have been approved for the purpose by:
 - the council of the area or:
 - if the land is acquired or reserved under the National Parks and Wildlife Act 1974, the National Parks and Wildlife Service; or
 - if the land is within a state forest, Forests NSW.

SCHEDULE 12

Charcoal Production

Fire lit, maintained or used in accordance with Regulation 28 (1) (a) of the Rural Fires Regulation 2002 (NSW), for the production of charcoal (but not for the destruction of waste arising therefrom) provided that:

- (a) the fire is lit and maintained in a manner which will prevent the escape of fire, sparks or incandescent or burning material from the site of the works; and
- (b) adequate fire fighting equipment is provided at the site of the works to prevent the escape or spread of the fire.

SCHEDULE 13

Mining Operations

Fire lit, maintained or used in association with the cutting, welding and/or grinding apparatus used for the purpose of the urgent and essential maintenance and repair of mining equipment provided that:

- (a) the cutting, welding and/or grinding apparatus is used in a manner which will prevent the escape of fire, sparks or incandescent or burning material from the site of the works; and
- (b) adequate fire fighting equipment is provided at the site of the works to prevent the escape or spread of the fire.

SCHEDULE 14

Building Construction/Demolition – Urgent and Essential

Fire lit, maintained or used in association with welding, cutting and grinding work undertaken in the course of urgent and essential construction or demolition of buildings provided that:

- (a) the fire is lit and maintained in a manner which will prevent the escape of fire, sparks or incandescent or burning material from the site of the works;
- (b) adequate fire fighting equipment is provided at the site of the works to prevent the escape or spread of the fire; and
- (c) if the work is to be carried out above the normal ground or floor level the area below the works must be totally free of combustible material and any fire, spark or incandescent material must be prevented from falling to that area.
- (d) prior to lighting the fire, the person in charge of the work must notify:
 - the NSW Rural Fire Service Zone or District Manager for that district, If the site of the work is within a rural fire district; or
 - (ii) the Officer in Charge of the nearest NSW Fire Brigades fire station if the site of the work is within a fire district

and comply with any direction or additional condition which may be imposed by that officer which may include a direction that the fire not to be lit.

SCHEDULE 15

Exhaust Stacks for Gas Exploration, Collection, Drainage, Refining Facilities, Oil Refineries and Steel Works

Fire lit, maintained or used to dispose of gaseous exhaust emissions through a chimney in connection with the exploration, collection, drainage, refining, manufacture or purification of gas, oil or metal provided that: the fire is lit and maintained in a manner which will prevent the escape of fire, sparks or incandescent or burning materials from the site of the exploration, collection, drainage, refining or manufacturing facility.

SCHEDULE 16 Hot Air Balloons

Fire lit, maintained or used in order to conduct commercial hot air balloon flying operations provided that:

- (a) not more than twelve hours prior to lighting such a fire the pilot must notify:
 - the NSW Rural Fire Service State Operations Centre on 1800 679 737 of the proposed flight; and
 - (ii) the NSW Rural Fire Service Zone or District Manager for the launch site if within the rural fire district and for each rural fire district on the proposed flight path; and

(iii) the NSWFB Officer in Charge of the nearest NSW Fire Brigades fire station if the launch site is within the NSWFB fire district,

and comply with any direction or additional condition, which may be, imposed by the RFS or NSWFB, which may include a direction that the fire is not to be lit. The contact details for the RFS Zone or District Manager/s may be obtained from the RFS State Operations Centre on 1800 679 737 and the contact details for NSWFB may be obtained from the NSWFB Communications Centre on 1800 422 281:

- (b) at the time the balloon is launched:
 - (i) the ambient air temperature is less than 30 degrees Celsius; and
 - (ii) the average wind speed measured at ground level is less than 20 kilometres per hour;
- (c) the take off site is clear of all combustible material within a 3 metre radius of the balloon burner;
- (d) the balloon has landed and all burners and pilot lights are extinguished by no later than 2 hours after sunrise;
- (e) any sighting of smoke or fire observed from the air is immediately reported to the NSW Fire Brigades via the Telstra "000" emergency system;
- (f) the fire is lit and maintained in a manner which will prevent the escape of fire, sparks or incandescent or burning material from the balloon; and
- (g) adequate fire fighting equipment is carried in the balloon and by the ground/retrieval party to prevent the escape or spread of the fire.

SCHEDULE 17

Olympic Cauldron

Fire lit and maintained by the Sydney Olympic Park Authority in the "Olympic Cauldron" erected at Sydney Olympic Park.

SCHEDULE 18

Any Other Fire Approved by NSW RFS Commissioner

Any fire, the lighting or maintenance of which is approved in writing by the Commissioner of the NSW Rural Fire Service, provided that the person who lights or maintains the fire complies with any conditions imposed by the Commissioner in relation to that fire.

SCHEDULE A

Far North Coast North Coast New England Northern Slopes North Western

Authorised to be printed TONY DUCKMANTON, Government Printer.

ISSN 0155-6320



Government Gazette

OF THE STATE OF

NEW SOUTH WALES

Number 141 Friday, 25 October 2013

Published under authority by the Department of Premier and Cabinet

LEGISLATION

Online notification of the making of statutory instruments

Week beginning 14 October 2013

THE following instruments were officially notified on the NSW legislation website (www.legislation.nsw.gov.au) on the dates indicated:

Regulations and other statutory instruments

Building Professionals Amendment (Exemptions) Regulation 2013 (2013-597) — published LW 18 October 2013

Co-operatives National Regulations (2013-601) — published LW 18 October 2013

Order declaring state of emergency in respect of bush fires (2013-603) — published LW 20 October 2013 Order regarding volunteers taking part in emergency operations (2013-602) — published LW 18 October 2013

Environmental Planning Instruments

Cessnock Local Environmental Plan 2011 (Amendment No 5) (2013-598) — published LW 18 October 2013 Eurobodalla Local Environmental Plan 2012 (Amendment No 3) (2013-599) — published LW 18 October 2013

Lake Macquarie Local Environmental Plan 2004 (Amendment No 81) (2013-600) — published LW 18 October 2013

OFFICIAL NOTICES

Roads and Maritime Services

ROAD TRANSPORT (GENERAL) ACT 2005

Notice under the Road Transport (Mass, Loading and Access) Regulation 2005

GUNDAGAI SHIRE COUNCIL pursuant to Clause 20 of the Road Transport (Mass, Loading and Access) Regulation 2005, hereby amend the Class 2 B-Double Notice 2010, as published in the *New South Wales Government Gazette* No. 108 on 27 August 2010, at pages 4033 to 4284, as set out in the Schedule of this Notice.

Dated: 9 October 2013.

MICHAEL BRADY, General Manager, Gundagai Shire Council (by delegation from the Minister for Roads)

SCHEDULE

1. Citation

This Notice may be cited as the Gundagai Shire Council B-Double (Amendment) Notice No. 01/2013.

2. Commencement

This Notice takes effect on and from the date of publication in the New South Wales Government Gazette.

3. Effect

This Notice remains in force up to and including 1 September 2015, unless it is repealed earlier.

4. Amendment

Insert the following routes for the council into the table at Appendix 1.

Туре	Road Name	Starting Point	Finishing Point
25m.	Nanangroe.	Intersection of Green Gully Road (1.2km length north to).	Nanangroe State Forest access road.

Notice under the Road Transport (Mass, Loading and Access) Regulation 2005

MOREE PLAINS SHIRE COUNCIL, pursuant to Clause 20 of the Road Transport (Mass, Loading and Access) Regulation 2005, hereby amend the Class 2 Road Train Notice 2012, as published in the *New South Wales Government Gazette* No. 78 on 27 July 2012, at pages 3490 to 3552, as set out in the Schedule of this Notice.

Mr DAVID ABER, General Manager, Moree Plains Shire Council (by delegation from the Minister for Roads)

SCHEDULE

1. Citation

This Notice may be cited as the Moree Plains Shire Council Class 2 Road Train (Amendment) Notice No. 4/2013.

2. Commencement

This Notice takes effect on and from the date of publication in the New South Wales Government Gazette.

3. Effect

This Notice remains in force up to and including 31 July 2017, unless it is repealed earlier.

4. Amendment

Delete the following routes for the council from the table at Appendix 1 under the heading:

Part 1 – Approved 36.5 metre Road Train Routes Moree Plains Shire Council.

Туре	Road No.	Road Name	Starting Point	Finishing Point	Conditions
36.5m.					

Insert the following routes for the council from the table at Appendix 1 under the heading:

Part 1 – Approved 36.5 metre Road Train Routes Moree Plains Shire Council.

Туре	Road No.	Road Name	Starting Point	Finishing Point	Conditions
36.5m.	000.	Greenbah Road, Moree.	Coolibah Street.	Boundary Street.	
36.5m.	000.	Heber Street, Moree.	Boundary Street.	Edward Street.	
36.5m.	000.	Edward Street, Moree.	Heber Street.	Gwydir Street.	

Notice under Clause 20 of the Road Transport (Mass, Loading and Access) Regulation 2005

NARRANDERA SHIRE COUNCIL, in pursuance of Division 4 of Part 2 of the Road Transport (Mass, Loading, Access) Regulation 2005, by this Notice, specify the routes and areas on or in which Road Train Vehicles may be used subject to any requirements or conditions set out in the Schedule.

Dated: 14 October 2013.

R. C. PLUIS, General Manager, Narrandera Shire Council (by delegation from the Minister for Roads)

SCHEDULE

1. Citation

This Notice may be cited as Narrandera Shire Council Notice No. 01/2013.

2. Commencement

This Notice takes effect on the date of publication in the New South Wales Government Gazette.

3. Effect

This Notice remains in force until 30 September 2015, unless it is amended or repealed earlier.

4. Application

This Notice applies to those Road Train vehicles which comply with Schedule 1 of the Road Transport (Mass, Loading and Access) Regulation 2010 and Schedule 2 of the Road Transport (Vehicle Registration) Regulation 2007.

5. Routes

Туре	Road Name	Starting Point	Finishing Point	Conditions
RT.	Whitton Street.	Cadell Street (Newell Highway).	130m west along Whitton Street (from intersection of Newell Highway to west side of Manildra Mill weighbridge).	No parking of road trains in Whitton Street Flour Mill is to establish a queuing system to control truck movements into mill.

Notice under the Road Transport (Mass, Loading and Access) Regulation 2005

PARKES SHIRE COUNCIL, pursuant to Clause 20 of the Road Transport (Mass, Loading and Access) Regulation 2005, hereby amend the Class 2 B-Double Notice 2010, as published in the *New South Wales Government Gazette* No. 108 on 27 August 2010, at pages 4033 to 4284, as set out in the Schedule of this Notice.

KENT BOYD General Manager, Parkes Shire Council (by delegation from the Minister for Roads)

SCHEDULE

1. Citation

This Notice may be cited as the Parkes Shire Council B-Double (Amendment) Notice No. 4/2013.

2. Commencement

This Notice takes effect on and from the date of publication in the New South Wales Government Gazette.

3. Effect

This Notice remains in force up to and including 1 September 2015, unless it is repealed earlier.

4. Amendment

Insert the following routes for the council into the table at Appendix 1.

Туре	Road No.	Road Name	Starting Point	Finishing Point	Conditions
25m.	49.	Coopers Road, Parkes Shire.	Brolgan Road (SR40).	5 km south of railway line at the western property entrance to "Sunny Brae".	Speed restriction 80 km/h. During periods of wet weather, Parkes Shire Council to be consulted regarding possible road closures.
25m.	47.	London Road, Parkes Shire.	Coopers Road (SR49).	Start of unsealed road near property access to Mr G. A. and Mrs M. L. SOMERS, 3.8 km from Coopers Road.	Speed restriction 80 km/h. Access prohibited 8:00 am to 9:00 am. During periods of wet weather, Parkes Shire Council to be consulted regarding possible road closures.80 km/h speed limit.

Notice under the Road Transport (Mass, Loading and Access) Regulation 2005

PARKES SHIRE COUNCIL, pursuant to Clause 20 of the Road Transport (Mass, Loading and Access) Regulation 2005, hereby amend the Class 2 Road Train Notice 2010, as published in the NSW Government Gazette No. 78 on 27 July 2012 at pages 3490 to 3552, as set out in the Schedule of this Notice.

KENT BOYD, General Manager, Parkes Shire Council (by delegation from the Minister for Roads)

SCHEDULE

1. Citation

This Notice may be cited as the Parkes Shire Council Class 2 Road Train (Amendment) Notice No. 2/2013.

2. Commencement

This Notice takes effect from Monday, 28 October 2013.

3. Effect

This Notice remains in force up to and including 1 September 2015 unless it is repealed earlier.

4. Amendment

Delete the following route for the Council from the table at Appendix 1 under the heading:

Part 1 – Approved 36.5 metre Road Train Routes Parkes Shire Council.

Туре	Road No.	Road Name	Starting Point	Finishing Point	Conditions
36.5m	83	Middle Trundle Road	MR61, Henry Parkes Way (Parkes Condobolin Road)	Five Chain Lane	Speed limit of 80km/hr. No access between sunset and sunrise. No access 7:30-9:00am and 3:00-4:30pm on school days. Note – check with council for road closures.

Insert the following route for the Council into the table at Appendix 1 under the heading:

Part 1 – Approved 36.5 metre Road Train Routes Parkes Shire Council.

Type	Road No.	Road Name	Starting Point	Finishing Point	Conditions
36.5m	83	Middle Trundle Road, Parkes	Henry Parkes Way (MR61W), Parkes Shire	Bogan Gate – Tullamore Road (MR350N), Parkes Shire	Speed limit of 80km/hr. No access between sunset and sunrise. No access 7:30-9:00am and 3:00-4:30pm on school days. Note – check with council for road closures.

Notice under Clause 20 of the Road Transport (Mass, Loading and Access) Regulation 2005

RICHMOND VALLEY COUNCIL, in pursuance of Division 4 of Part 2 of the Road Transport (Mass, Loading, Access) Regulation 2005, by this Notice, specify the routes and areas on or in which 4.6 metre High Vehicles may be used subject to any requirements or conditions set out in the Schedule.

Dated: 18 October 2013.

JOHN WALKER, General Manager, Richmond Valley Council, (by delegation from the Minister for Roads)

SCHEDULE

1. Citation

This Notice may be cited as Richmond Valley Council 4.6 Metre High Vehicle Route Notice No. 03/2013.

2. Commencement

This Notice takes effect on the date of gazettal.

3. Effect

This Notice remains in force until 1 September 2015, unless it is amended or repealed earlier.

4. Application

This Notice applies to those 4.6 metre high vehicles which comply with Schedule 1 of the Road Transport (Mass, Loading and Access) Regulation 2005 and Schedule 2 of the Road Transport (Vehicle Registration) Regulation 2007.

5. Routes

Туре	Road No.	Road Name	Starting Point	Finishing Point
4.6m.	MR544.	Bentley Road.	Lismore LGA Boundary.	Kyogle LGA Boundary.

ROADS ACT 1993

Order - Section 159

Establishment of Public Reserve at Bombo in the Kiama Municipal Council area

Roads and Maritime Services, by this order, under Section 159 of the Roads Act 1993, places the land described in the following schedule under the control of Kiama Municipal Council.

T D Craig Manager, Compulsory Acquisition & Road Dedication Roads and Maritime Services

SCHEDULE

All that piece or parcel of land situate in the Kiama Municipal Council area, Parish of Kiama and County of Camden, being Lot 5 Deposited Plan 1188370.

(RMS Papers: SF2013/169008/1; RO 1/236.1387)

ROADS ACT 1993

Notice of Dedication of Land as Public Road at Orange in the Orange City Council area

Roads and Maritime Services, by its delegate, dedicates the land described in the schedule below as public road under section 10 of the Roads Act 1993.

T D Craig Manager, Compulsory Acquisition & Road Dedication Roads and Maritime Services

SCHEDULE

All those pieces or parcels of land situated in the Orange City Council area, Parish of Clinton and County of Bathurst, shown as Lots 32, 33 and 53 to 59 inclusive Deposited Plan 246174.

(RMS Papers: SF2013/169007/1; RO 345.1206/1)

ROADS ACT 1993

LAND ACQUISITION (JUST TERMS COMPENSATION) ACT 1991

Notice of Compulsory Acquisition of Land at Catherine Field in the Camden Council area

Roads and Maritime Services by its delegate declares, with the approval of Her Excellency the Governor, that the land described in the schedule below is acquired by compulsory process under the provisions of the Land Acquisition (Just Terms Compensation) Act 1991 for the purposes of the Roads Act 1993.

T D Craig Manager, Compulsory Acquisition & Road Dedication Roads and Maritime Services

SCHEDULE

ALL that piece or parcel of land situated in the Camden Council area, Parish of Cook and County of Cumberland, shown as Lot 2 Deposited Plan 1176655, being part of the land in Certificate of Title F/401548, excluding the easement for water supply 2 metres wide vide Deposited Plan 1004139 from the acquisition of the said Lot 2.

The land is said to be in the possession of Stefan Dzwonnik (registered proprietor) and Roads and Maritime Services (lessee).

(RMS Papers: SF2013/33474; RO SF2012/38041)

Department of Trade and Investment, Regional Infrastructure and Services

COAL MINE HEALTH AND SAFETY ACT 2002

Instrument of Appointment

I, BRAD MULLARD, Executive Director, Mineral Resources, Department of Trade and Investment, Regional Infrastructure and Services, pursuant to section 148 of the Coal Mine Health and Safety Act 2002 (the Act), hereby appoint William BARRACLOUGH, who is an inspector appointed under the Act, to exercise the functions of the Chief Inspector under the Act, from midnight Friday, 18 October 2013, to midnight Sunday, 1 December 2013.

Dated this 18th day of October 2013.

BRAD MULLARD, Executive Director, Mineral Resources,

Department of Industry and Investment (under subdelegation from Director-General of authority delegated by Minister for Mineral Resource)

MINERALS

NOTICE is given that the following applications have been received:

EXPLORATION LICENCE APPLICATIONS

(T13-1160)

No. 4898, AMMOS RESOURCE MANAGEMENT PTY LTD (ACN 164 981 686), area of 2 units, for Group 10, dated 17 October 2013. (Singleton Mining Division).

(T13-1161)

No. 4899, SANDFIRE RESOURCES NL (ACN 105154185), area of 53 units, for Group 1, dated 17 October 2013. (Orange Mining Division).

(T13-1162)

No. 4900, THOMSON RESOURCES LTD (ACN 138 358 728), area of 20 units, for Group 1, dated 18 October 2013. (Wagga Wagga Mining Division).

(T13-1164)

No. 4901, CHRISTOPHER JOHN HUGHES AND WARWICK SAMUEL HUGHES, area of 15 units, for Group 1, dated 18 October 2013. (Orange Mining Division).

(T13-1165)

No. 4902, BIG ISLAND MINING PTY LTD (ACN 112 787 470), area of 100 units, for Group 1, dated 18 October 2013. (Sydney Mining Division).

(T13-1166)

No. 4903, GOLD AND COPPER RESOURCES PTY LIMITED (ACN 124 534 863), area of 5 units, for Group 1, dated 18 October 2013. (Orange Mining Division).

(T13-1167)

No. 4904, THARSIS MINING PTY LTD (ACN 135 552 742), area of 100 units, for Group 1, dated 18 October 2013. (Broken Hill Mining Division).

(T13-1168)

No. 4905, OCHRE RESOURCES PTY LTD (ACN 112 833 351), area of 62 units, for Group 1, dated 21 October 2013. (Cobar Mining Division).

(T13-1169)

No. 4906, BOND RESOURCES PTY LTD (ACN 154 478 421), area of 100 units, for Group 6, dated 22 October 2013. (Inverell Mining Division).

The Hon. CHRIS HARTCHER, M.P., Minister for Resources and Energy

NOTICE is given that the following applications have been granted:

EXPLORATION LICENCE APPLICATIONS

(10-2437)

No. 4008, now Exploration Licence No. 8175, COAL & ALLIED OPERATIONS PTY LTD (ACN 000 023 656), Counties of Hunter and Northumberland, Map Sheet (9132, 9133), area of 67.2 hectares, for Group 9, dated 23 September 2013, for a term until 23 September 2018.

(T12-1174)

No. 4624, now Exploration Licence No. 8178, SOROLAO DEVELOPMENTS PTY LTD (ACN 145 266 075), Counties of Gough and Hardinge, Map Sheet (9138), area of 45 units, for Group 1 and Group 6, dated 17 October 2013, for a term until 17 October 2016.

(T12-1214)

No. 4663, now Exploration Licence No. 8181, AURAMATRIX PTY LTD (ACN 155 226 618), County of Gough, Map Sheet (9138), area of 6 units, for Group 6, dated 17 October 2013, for a term until 17 October 2016.

(T13-1105)

No. 4843, now Exploration Licence No. 8179, SILVER CITY MINERALS LIMITED (ACN 130 933 309), County of Yancowinna, Map Sheet (7134, 7234), area of 10 units, for Group 1, dated 17 October 2013, for a term until 17 October 2015.

(T13-1119)

No. 4857, now Exploration Licence No. 8180, SILVER CITY MINERALS LIMITED (ACN 130 933 309), County of Yancowinna, Map Sheet (7234), area of 8 units, for Group 1, dated 17 October 2013, for a term until 17 October 2015.

The Hon. CHRIS HARTCHER, M.P., Minister for Resources and Energy

NOTICE is given that the following applications have been withdrawn:

EXPLORATION LICENCE APPLICATIONS

(T11-0241)

No. 4334, KIMBERLEY DIAMONDS LTD (ACN 150 737 563), County of Ashburnham, County of Gordon and County of Wellington, Map Sheet (8631, 8632, 8732). Withdrawal took effect on 3 October 2013.

(T13-1143)

No. 4881, CLANCY EXPLORATION LIMITED (ACN 105 578 756), County of Roxburgh and County of Wellington, Map Sheet (8832). Withdrawal took effect on 16 October 2013.

The Hon. CHRIS HARTCHER, M.P., Minister for Resources and Energy

NOTICE is given that the following applications for renewal have been received:

(07-0316)

Exploration Licence No. 6918, KOKONG HOLDINGS PTY LTD (ACN 008 622 348), area of 12 units. Application for renewal received 21 October 2013.

(T09-0127)

Exploration Licence No. 7403, PEEL MINING LIMITED (ACN 119 343 734), area of 40 units. Application for renewal received 21 October 2013.

(T09-0114)

Exploration Licence No. 7408, CASTILLO COPPER LIMITED (ACN 137 606 476), area of 4 units. Application for renewal received 21 October 2013.

(T09-0115)

Exploration Licence No. 7412, CASTILLO COPPER LIMITED (ACN 137 606 476), area of 4 units. Application for renewal received 21 October 2013.

(T11-0209)

Exploration Licence No. 7857, ABX2 PTY LTD (ACN 139 791 478), area of 17 units. Application for renewal received 21 October 2013.

(T11-0198)

Exploration Licence No. 7858, ABX1 PTY LTD (ACN 139 790 364), area of 49 units. Application for renewal received 17 October 2013.

The Hon. CHRIS HARTCHER, M.P., Minister for Resources and Energy

RENEWAL OF CERTAIN AUTHORITIES

NOTICE is given that the following authorities have been renewed:

(M81-3187)

Authorisation No. 311, GLOUCESTER COAL LTD (ACN 008 881 712) AND CIM STRATFORD PTY LTD (ACN 070 387 914), County of Gloucester, Map Sheet (9233), area of 5120 hectares, for a further term until 28 November 2017. Renewal effective on and from 14 October 2013.

(11-1142)

Authorisation No. 315, GLOUCESTER COAL LTD (ACN 008 881 712) AND CIM STRATFORD PTY LTD (ACN 070 387 914), County of Gloucester, Map Sheet (9233, 9333), area of 7430 hectares, for a further term until 28 November 2017. Renewal effective on and from 14 October 2013.

(C02-0153)

Exploration Licence No. 5892, CENTENNIAL MANDALONG PTY LIMITED (ACN 101 508 892), County of Northumberland, Map Sheet (9131), area of 172.5 hectares, for a further term until 31 July 2017. Renewal effective on and from 14 October 2013.

(C04-0050)

Exploration Licence No. 6169, WILPINJONG COAL PTY LTD (ACN 104 594 694), County of Phillip, Map Sheet (8833), area of 1436 hectares, for a further term until 28 November 2017. Renewal effective on and from 14 October 2013.

(06-6533)

Exploration Licence No. 6639, CENTENNIAL MANNERING PTY LTD (ACN 101 509 120), County of Northumberland, Map Sheet (9131, 9231), area of 1289 hectares, for a further term until 31 July 2017. Renewal effective on and from 14 October 2013.

(12-5113)

Exploration Licence No. 6640, CENTENNIAL MYUNA PTY LIMITED (ACN 101 508 981), County of Northumberland, Map Sheet (9131, 9231), area of 1599 hectares, for a further term until 23 October 2017. Renewal effective on and from 14 October 2013.

(T07-0578)

Exploration Licence No. 7186, WARATAH COAL PTY LTD (ACN 114 165 669), County of Fitzroy, Map Sheet (9438), area of 4616 hectares, for a further term until 11 August 2014. Renewal effective on and from 14 October 2013

(T09-0051)

Exploration Licence No. 7355, PEAK GOLD MINES PTY LTD (ACN 001 533 777), Counties of Flinders and Mouramba, Map Sheet (8133, 8134, 8233), area of 25 units, for a further term until 24 June 2016. Renewal effective on and from 11 October 2013.

(T09-0065)

Exploration Licence No. 7388, CENTREX METALS LIMITED (ACN 096 298 752), Counties of Argyle and Murray, Map Sheet (8728, 8827, 8828), area of 81 units, for a further term until 20 August 2015. Renewal effective on and from 22 October 2013.

(T10-0067)

Exploration Licence No. 7588, MINOTAUR OPERATIONS PTY LTD (ACN 108 925 284), Counties of Gordon and Lincoln, Map Sheet (8632, 8633), area of 101 units, for a further term until 4 August 2014. Renewal effective on and from 11 October 2013.

(T10-0165)

Exploration Licence No. 7730, DRL (IRONBARKS) PTY LIMITED (ACN 147 939 544), Counties of Forbes and Gipps, Map Sheet (8430), area of 13 units, for a further term until 4 May 2015. Renewal effective on and from 11 October 2013.

(T10-0286)

Exploration Licence No. 7734, BUNDARRA RESOURCES PTY LTD (ACN 147466966), County of Arrawatta, Map Sheet (9039, 9040, 9139, 9140), area of 99 units, for a further term until 6 May 2015. Renewal effective on and from 15 October 2013.

(T11-0028)

Exploration Licence No. 7753, LANSDALE EXPLORATION PTY LIMITED (ACN 162 209 814), County of Hardinge, Map Sheet (9137), area of 6 units, for a further term until 27 May 2015. Renewal effective on and from 15 October 2013.

(T11-0087)

Exploration Licence No. 7800, TARONGA MINES PTY LTD (ACN 126 854 288), Counties of Clive and Gough, Map Sheet (9239), area of 67 units, for a further term until 4 July 2015. Renewal effective on and from 16 October 2013.

(T11-0088)

Exploration Licence No. 7801, TARONGA MINES PTY LTD (ACN 126 854 288), County of Gough, Map Sheet (9238, 9239), area of 34 units, for a further term until 4 July 2015. Renewal effective on and from 17 October 2013.

The Hon. CHRIS HARTCHER, M.P., Minister for Resources and Energy

WITHDRAWAL OF APPLICATIONS FOR RENEWAL

NOTICE is given that the applications for renewal in respect of the following authorities have been withdrawn:

(T04-0008)

Exploration Licence No. 6233, GOLDMINCO RESOURCES PTY LTD (ACN 109 981 795), Counties of Bathurst and Wellington, Map Sheet (8731), area of 5 units. The authority ceased to have effect on 16 October 2013.

(T08-0084)

Exploration Licence No. 7246, GOLDMINCO CORPORATION (ACN 669 382 832), County of Gipps, Map Sheet (8330), area of 35 units. The authority ceased to have effect on 16 October 2013.

The Hon. CHRIS HARTCHER, M.P., Minister for Resources and Energy

CANCELLATION OF AUTHORITIES AT REQUEST OF HOLDERS

NOTICE is given that the following authorities have been cancelled:

(08-7834)

Exploration Licence No. 6339, ARK MINES LIMITED (ACN 123 668 717), County of Cowper, Map Sheet (8036, 8136), area of 11 units. Cancellation took effect on 17 October 2013.

(T03-0890)

Exploration Licence No. 6341, ARK MINES LIMITED (ACN 123 668 717), County of Yanda, Map Sheet (8036), area of 24 units. Cancellation took effect on 17 October 2013.

The Hon. CHRIS HARTCHER, M.P., Minister for Resources and Energy

PART CANCELLATION

NOTICE is given that the following authority has been cancelled in part:

(T11-0322)

Exploration Licence No. 7933, AWATI RESOURCES PTY LTD (ACN 106 020 419).

Description of area cancelled:

An area of 29 units has been cancelled. For further information contact Titles Branch.

Part cancellation took effect on 20 September 2013.

The authority now embraces an area of 35 units.

(06-3582)

Mining Lease No. 1504 (Act 1992), PEREGRINE MINERAL SANDS PTY LTD, (ACN 009 307 591), IMPERIAL MINING (AUST) PTY LTD, (ACN 062 193 266) and PROBO MINING PTY LTD, (ACN 079 938 819).

Description of area cancelled:

An area of 4096 square metres has been cancelled. For further information contact Titles Branch.

Part cancellation took effect on 4 September 2009.

The authority now embraces an area of 33.81km²

The Hon. CHRIS HARTCHER, M.P., Minister for Resources and Energy

PRIMARY INDUSTRIES

ANIMAL DISEASES AND ANIMAL PESTS (EMERGENCY OUTBREAKS) ACT 1991

Appointment of Inspectors

I, IAN ROTH, Chief Veterinary Officer, pursuant to section 68 of the Animal Diseases and Animal Pests (Emergency Outbreaks) Act 1991 ("the Act") appoint the persons named in the Schedule below, as inspectors for the purposes of exercising the functions of an inspector under the Act

SCHEDULE

Hank BOWER
Christo HASELDEN
David James KELLY
Jai SHICK
Kenneth James SIMPSON
Wesley John YOUNG

Dated this 22nd day of October 2013.

IAN ROTH, Chief Veterinary Officer, Department of Primary Industries (an office within the Department of Trade and Investment, Regional Infrastructure and Services)

GAME AND FERAL ANIMAL CONTROL ACT 2002

Public Notice

Proposed Declaration of Public Lands Available for Hunting Game Animals

I, KATRINA ANN HODGKINSON, M.P., Minister for Primary Industries, pursuant to section 20 (3) of the Game and Feral Animal Control Act 2002 and in accordance with Clause 20 of the Game and Feral Animal Control Regulation 2012 give public notice of a proposed declaration under section 20 of the Game and Feral Animal Control Act 2002. I propose to declare that from 1 December 2013 to 1 December 2023, game animals on public land described below may be hunted by persons duly licensed under the Game and Feral Animal Control Act 2002.

Airly, Albert, Attunga, Avon River, Awaba, Bachelor, Back Creek, Back Yamma, Badja, Bagawa, Bago, Balgay, Ballengarra, Banyabba, Baradine, Barcoongere, Barrington Tops, Belanglo, Bellangry, Ben Bullen, Benandarah, Benbraggie, Bermagui, Bibblewindi, Billapaloola, Billilimbra, Bimbi, Bingara, Binya, Blenheim, Blow Clear West, Boambee, Bodalla, Bolaro, Bom Bom, Bombala, Bonalbo, Bondi, Bondo, Boona, Boonanghi, Boonoo, Boorabee, Boorook, Boundary Creek, Bourbah, Bowman, Boyben, Boyne, Braemar, Brassey, Breeza, Bretts, Bril Bril, Broken Bago, Brother, Bruces Creek, Buckenbowra, Buckingbong, Buckra Bendinni, Bulahdelah, Bulbodney, Bulga, Bulls Ground, Bungabbee, Bungawalbin, Bungongo, Burrawan, Butterleaf, Bylong, Cairncross, Camira, Campbells Island, Canbelego, Candole, Canobolas, Carabost, Carawandool, Cargelligo, Carrai, Carwong, Cathcart, Chaelundi, Cherry Tree, Chichester, Clandulla, Clive, Clouds Creek, Clyde, Collombatti, Comboyne, Comleroy, Conapaira East, Conapaira South, Coneac, Conglomerate, Coolangubra, Coomore Creek, Coopernook, Cope, Copeton, Coricudgy,

Corrabare, Corringle, Cowal, Cowarra, Craigie, Culgoora, Cumbil, Cumbine, Curraburrama, Currambene, Currowan, Dalmorton, Dampier, Diehappy, Dingo, Divines, Dog Rocks, Doona, Doubleduke, Doyles River, Dungeree, East Boyd, East Cookeys Plains, Ellangowan, Ellis, Enfield, Essington, Etoo, Euglo South, Euligal, Eurabba, Ewingar, Flat Rock, Forest Land, Fosterton, Fullers, Ganmain, Gibberagee, Gibraltar Range, Gilgunnia, Gilgurry, Gillenbah, Gilwarny, Girard, Girilambone, Giro, Gladstone, Glen Allen, Glen Elgin, Glenbog, Glenugie, Glenwood, Gnupa, Grahway, Grange, Green Hills, Gunningbland, Gurnang, Hampton, Hanging Rock, Heaton, Hyland, Ingalba, Ingebirah, Irishman, Jacks Creek, Jellore, Jenolan, Johns River, Kalateenee, Kandos, Kangaroo River, Kerewong, Kerringle, Kew, Keybarbin, Kinross, Kippara, Kiwarrak, Knorrit, Koondrook, Lachlan Range, Lansdowne, Leard, Lester, Lidsdale, Lorne, Lower Bucca, Lower Creek, Lowes Mount, Malara, Manna, Mannus, Maragle, Marara, Marengo, Maria River, Masseys Creek, Matong, Mcdonald, Mcpherson, Medowie, Mejum, Merrinele, Merriwindi, Meryla, Miandetta, Micalong, Middle Brother, Minnon, Mistake, Mogo, Momo, Moogem, Moonpar, Moruya, Mount Belmore, Mount Boss, Mount David, Mount Marsh, Mount Mitchell, Mount Nobby, Mount Pikapene, Mount Tilga, Mount Topper, Mullions Range, Mulyandry, Mumbulla, Mundaroo, Murda, Murraguldrie, Murrah, Myall River, Myrtle, Nadgee, Nalbaugh, Nambucca, Nana Creek, Nangerybone, Narraway, Nerang Cowal, Nerong, Neville, Newfoundland, Newnes, Newry, North Branch, North Brooman, Nowendoc, Nowra, Nulla-Five Day, Nullica, Nullo Mountain, Nundle, Nungatta, Nymboida, Oakes, Oakwood, Olney, Orara East, Orara West, Orr, Ourimbah, Palmer, Pappinbarra, Parkhurst, Pennsylvania, Penrose, Perricoota, Pilliga East, Pilliga West, Pine Brush, Pine Creek, Pokolbin, Pullabooka, Putty, Queens Lake, Quegobla, Ramornie, Ravensworth, Red Hill, Riamukka, Roseberg, Roses Creek, Royal Camp, Sandgate, Scotchman, Severn, Shallow Crossing, Sheas Nob, South Brooman, Southgate, Spring Ridge, Stewarts Brook, Strahorn, Styx River, Sugarloaf, Sunny Corner, Tabbimoble, Tailby, Talgong, Tallaganda, Tallegar, Tamban, Tanja, Tantawangalo, Taratta, Tarkeeth, Termeil, Terrible Billy, Thorndale, Thumb Creek, Timbillica, Tomalla, Torrington, Tottenham, Towamba, Tuckers Nob, Tuckland, Tuggolo, Tumut, Turon, Uffington, Upsalls Creek, Vickery, Viewmont, Vittoria, Vulcan, Wallaroo, Wallingat, Wandella, Wandera, Wang Wauk, Warraderry, Washpool, Watagan, Way Way, Weddin, Wedding Bells, Wee Jasper, Weelah, Wharfdale, Whiporie, Wilbertroy, Wild Cattle Creek, Wingello, Wittenbra, Wolgan, Woomargama, Wyrra, Yadboro, Yambulla, Yarratt, Yathong, Yerriyong, Yessabah.

Note:

- (a) Section 5 (1) of the Game and Feral Animal Control Act 2002 defines a game animal as any animal specified in schedule 3 to that Act that is living in the wild.
- (b) Section 18 of the Game and Feral Animal Control Act 2002 requires a person to hold a restricted game hunting licence to hunt game animals on declared public land (there are limited exemptions to this requirement in section 17).
- (c) A person who hunts game on the declared land must gain written permission from Forestry Corporation of NSW or the Director-General of the Department

- of Trade and Investment, Regional Infrastructure and Services prior to accessing the declared land.
- (d) Section 20 (10) of the Game and Feral Animal Control Act 2002 makes clear that a declaration under section 20 does not confer authority for anything that is inconsistent with the requirements of any other Act or law.

The proposed declaration can be access via the NSW Department of Primary Industries website www.dpi.nsw.gov.au

KATRINA ANN HODGKINSON, M.P., Minister for Primary Industries

MCGARVIE SMITH INSTITUTE INCORPORATION ACT 1928

Appointment of a Trustee of the McGarvie Smith Institute

THE Trustees of the McGarvie Smith Institute, pursuant to section 7 (5) (b) of the McGarvie Smith Institute Incorporation Act 1928 by resolution passed at a meeting of the trustees duly held on 2 September 2013 hereby appoint Dr Bruce James STANDEN, of Pymble in the State of New South Wales, as a trustee of the McGarvie Smith Institute.

R. A. FARRAR, Chairman and Trustee, McGarvie Smith Institute

STOCK DISEASES ACT 1923

Authorisation of Inspector to Issue Penalty Notices

I, ANDREW COLIN SANGER, Director, Biosecurity Compliance, with the delegated authority of the Director General of the Department of Trade and Investment, Regional Infrastructure and Services pursuant to section 22C of the Stock Diseases Act 1923 ("the Act") and pursuant to section 20O (3) of the Act, authorise Steve Alan PARKER, an inspector under the Act, to exercise the power conferred by section 20O (2) of the Act to serve a penalty notice on a person if it appears to the inspector that the person has committed an offence against the Act or the regulations made under the Act, being an offence that is prescribed by the regulations made under the Act for the purposes of section 20O of the Act.

Dated this 22nd day of October 2013.

A. C. SANGER,
Director, Biosecurity Compliance,
Department of Primary Industries
(an office within the Department of Trade and
Investment, Regional Infrastructure and Services)

LANDS

ARMIDALE CROWN LANDS OFFICE

108 Faulkner Street (PO Box 199A), Armidale NSW 2350 Phone: (02) 6770 3100 Fax (02) 6771 5348

REVOCATION OF RESERVATION OF CROWN LAND

PURSUANT to section 90 of the Crown Lands Act 1989, the reservation of Crown land specified in Column 1 of the Schedule hereunder, is revoked to the extent specified opposite thereto in Column 2 of the Schedule.

ANDREW STONER, M.P., Minister for Regional Infrastructure and Services

SCHEDULE

Column 1 Column 2

Land District: Inverell.

Local Government Area:
Guyra.

The part being Lot 1, DP
1185569, Parish Copes Creek,
County Hardinge.

Reserve No.: 753654. Public Purpose: Future public requirements. Notified: 29 June 2007. File No.: 08/1730.

NOTICE OF PURPOSE OTHER THAN THE DECLARED PURPOSE PURSUANT TO SECTION 34A(2) OF THE CROWN LANDS ACT 1989

PURSUANT to section 34A(2)(b) of the Crown Lands Act 1989, the Crown reserve with the declared public purpose specified in Column 2 of the Schedules, is to be used or occupied for a purpose other than the declared purpose specified in Column 1 of the Schedules.

ANDREW STONER, M.P., Minister for Regional Infrastructure and Services

SCHEDULE 1

Column 1 Column 2

Jetty (Relevant Interest – Reserve No.: 56146.
S34A Licence 511504). Public Purpose: Generally.
Pipeline (Relevant Interest – Notified: 11 May 1923.

- \$34A Licence -RI 519680). File No.: 13/04224.

REVOCATION OF TEMPORARY COMMON

PURSUANT to section 61A of the Commons Management Act 1989, the land set aside as temporary common specified in Column 1 of the Schedule hereunder, is revoked to the extent specified opposite thereto in Column 2 of the Schedule.

ANDREW STONER, M.P., Minister for Regional Infrastructure and Services

SCHEDULE

Column 1 Column 2

Land District: Inverell.

Local Government Area:
Guyra.

The part being Lot 1, DP
1185569, Parish Copes Creek,
County Hardinge.

Reserve No.: 25558. Public Purpose: Temporary

common.

Notified: 27 February 1897.

File No.: 08/1730.

SCHEDULE 2

Column 1 Column 2

Jetty (Relevant Interest – S34A Licence – RI 511504).

Reserve No.: 1011268. Public Purpose: Future public requirements. Notified: 3 February 2006. File No.: 13/04224.

DUBBO CROWN LANDS OFFICE

45 Wingewarra Street (PO Box 1840), Dubbo NSW 2830

Phone: (02) 6883 3300 Fax: (02) 6884 2067

NOTICE OF PURPOSE OTHER THAN THE DECLARED PURPOSE PURSUANT TO SECTION 34A(2) OF THE CROWN LANDS ACT 1989

PURSUANT to section 34A(2)(b) of the Crown Lands Act 1989, the Crown reserve with the declared public purpose specified in Column 2 of the Schedule, is to be used or occupied for a purpose other than the declared purpose specified in Column 1 of the Schedule.

ANDREW STONER, M.P.,

Minister for Regional Infrastructure and Services

SCHEDULE

Column 1

Column 2

Grazing (Relevant Interest - LI517088).

Reserve No.: 94374. Public Purpose: Future public requirements. Notified: 13 March 1981.

File No.: 13/11449.

APPOINTMENT OF TRUST BOARD MEMBERS

PURSUANT to section 93 of the Crown Lands Act 1989, the persons whose names are specified in Column 1 of the Schedules hereunder, are appointed for the terms of office specified, as members of the trust board for the reserve trust specified opposite thereto in Column 2, which has been established and appointed as trustee of the reserve referred to opposite thereto in Column 3 of the Schedules.

ANDREW STONER, M.P.,

Minister for Regional Infrastructure and Services

SCHEDULE 1

Column 1 Leonie Joy

Column 2 Column 3

Nevertire Public Hall Trust. **GILLIES** (re-appointment).

Dedication No.: 520086. Public Purpose: Public hall. Notified: 11 September 1936.

Bettina Kay

File No.: DB81 R 67.

LESLIE (re-appointment).

Anthony Charles WATERS

(re-appointment). Heather Joy DRUCE

(re-appointment). Samuel Peter LAWLER

(new member). Kim Ian RUSS

(new member).

Allan

Term of Office

For a term commencing the date of this notice and expiring 24 October 2018.

SCHEDULE 2

Column 1 Column 2

Column 3 Ballimore

DIGGLEMAN Recreation (new member). Reserve Trust. Reserve No.: 57785. Public Purpose: Public

recreation. Notified: 6 February 1925.

File No.: DB81 R 209.

Term of Office

For a term commencing the date of this notice and expiring 4 September 2018.

SCHEDULE 3

Column 1 Column 2

Column 3 Wollar Recreation Reserve No.: 6704.

NICOD Reserve Trust. (new member). Renee Nicole

recreation. Notified: 30 June 1888. File No.: 08/2844.

Public Purpose: Public

MULLER (new member).

Simon Paul

Bruce Robert MARSHALL

(new member).

Michael Joseph FETCH

(new member).

Term of Office

For a term commencing 3 December 2013 and expiring 2 December 2018.

SCHEDULE 4

Column 1 Belinda Louise NUGENT

(new member).

Column 2 Brocklehurst Horse and Pony Club Reserve Trust.

Column 3 Reserve No.: 91437. Public Purpose: Non-profit making organisations. Notified: 20 April 1979.

File No.: 08/2850.

Term of Office

For a term commencing the date of this notice and expiring 4 September 2018.

SCHEDULE 5

Column 1

Column 2

Column 3

Borah Creek Gregory James **JERRY** Public Hall Trust. (new member). Matthew James

Reserve No.: 66806. Public Purpose: Public hall. Notified: 11 June 1937. File No.: DB81 R 192-002.

KNIGHT (new member). Philippus Lodenickus VAN SCHALKWYK (new member).

Judith Beryl WILKINSON (re-appointment).

Thomas TOYNTON (re-appointment).

Term of Office

For a term commencing 3 December 2013 and expiring 2 December 2018.

SCHEDULE 6

Column 1 Column 2

Warren John **CROAKE** (re-appointment).

Recreation Reserve Trust.

Windeyer

Reserve No.: 36326. Public Purpose: Public recreation.

Notified: 5 September 1903.

Column 3

File No.: DB80 R 113-003.

George Innes Montgomerie HAMILTON

Paul Christopher

(re-appointment).

BYRNE

(re-appointment). John Robert VIZE (new member).

Term of Office

For a term commencing the date of this notice and expiring 24 October 2018.

SCHEDULE 7

Column 1 Column 2 Column 3 Wongarbon Reserve No.: 7523. Amanda **ROCKELL** Recreation Public Purpose: Public (re-appointment). Reserve Trust. recreation and other public purposes. Les TOWNSEND Notified: 20 October 1888. (re-appointment). Elizabeth Anne TOWNSEND File No.: DB80 R 224-002.

(re-appointment).

Deborah Susan ROCKELL

(re-appointment).

Term of Office

For a term commencing the date of this notice and expiring 17 October 2018.

SCHEDULE 8

Column 1 Column 2 Column 3 Gareth Fitzroy Toongi Recreation Reserve No.: 61476. PEACOCKE Reserve and Public Purpose: Public (new member). Hall Trust. recreation and public hall. Barry John Notified: 25 October 1929. MORGAN File No.: DB81 R 58.

(re-appointment). Stewart McINTYRE (re-appointment). Peter Grant HYLAND (re-appointment). Vincent Lawrence **McANENEY** (re-appointment). Carolyn PASCOE (re-appointment).

Term of Office

For a term commencing the date of this notice and expiring 17 October 2018.

REMOVAL FROM OFFICE OF ADMINISTRATOR OF RESERVE TRUST

PURSUANT to section 119(1a) of the Crown Lands Act 1989, the Administrator specified in Schedule 1 hereunder, is removed from the office of manager of the reserve trust specified in Schedule 2, which is trustee of the reserve referred to in Schedule 3.

ANDREW STONER, M.P.,

Minister for Regional Infrastructure and Services

SCHEDULE 1

Michael KNEIPP.

SCHEDULE 2

Muller Park (D520045) Reserve Trust.

SCHEDULE 3

Dedication No.: Part 520045 which incorporates 2 tennis complexes within Part Lot 1, DP 724304.

Public Purpose: Public recreation.

Notified: 21 May 1892. File No.: DB81 R 63.

ESTABLISHMENT OF RESERVE TRUST

PURSUANT to section 92(1) of the Crown Lands Act 1989, the reserve trust specified in Column 1 of the Schedules hereunder, is established under the name stated in that Column and is appointed as trustee of the reserve specified opposite thereto in Column 2 of the Schedules.

ANDREW STONER, M.P.,

Minister for Regional Infrastructure and Services

SCHEDULE 1

Column 2 Column 1

Muller Park RSL Tennis Part Reserve No.: 520045. Reserve Trust. Public Purpose: Public

recreation.

Notified: 21 May 1892. File No.: DB81 R 63.

Note 1: Being that part of Lot 1, DP 724304 as shown without hatching on diagram below.

SCHEDULE 2

Column 1 Column 2

Muller Park Tennis Part Reserve No.: 520045. Reserve Trust.

Public Purpose: Public

recreation.

Notified: 21 May 1892. File No.: DB81 R 63.

Note 2: Being that part of Lot 1, DP 724304 as shown by hatch on diagram below.

Note 3: Muller Park (D520045) Reserve Trust which is managed by Dubbo City Council continues to manage the remaining part of Lot 1, DP 724304 as shown by cross hatching on the diagram below.



APPOINTMENT OF CORPORATION TO MANAGE RESERVE TRUST

PURSUANT to section 95 of the Crown Lands Act 1989, the corporation specified in Column 1 of the Schedules hereunder, is appointed to manage the affairs of the reserve trust specified opposite thereto in Column 2, which is trustee of the reserve referred to in Column 3 of the Schedules.

ANDREW STONER, M.P.,

Minister for Regional Infrastructure and Services

SCHEDULE 1

Column 1 Column 2 Column 3

Dubbo RSL Muller Park RSL Part Reserve No.: 520045.

Memorial Club. Tennis Reserve Public Purpose: Public

Trust. recreation.

Notified: 21 May 1892. File No.: DB81 R 63

For a term commencing this day.

SCHEDULE 2

Column 1 Column 2 Column 3

Muller Park Muller Park Part Reserve No.: 520045.
Tennis Club Inc. Tennis Reserve Public Purpose: Public

Trust. recreation.

Notified: 21 May 1892. File No.: DB81 R 63.

For a term commencing this day.

GOULBURN OFFICE

159 Auburn Street, Goulburn NSW 2580 (PO Box 2215, Dangar NSW 2309)

Phone: (02) 4824 3700 Fax: (02) 4822 4287

NOTICE OF PURPOSE OTHER THAN THE DECLARED PURPOSE PURSUANT TO SECTION 34A(2) OF THE CROWN LANDS ACT 1989

PURSUANT to section 34A(2)(b) of the Crown Lands Act 1989, the Crown reserve with the declared public purpose specified in Column 2 of the Schedules, is to be used or occupied for a purpose other than the declared purpose specified in Column 1 of the Schedules.

ANDREW STONER, M.P.,

Minister for Regional Infrastructure and Services

SCHEDULE 1

Column 1 Column 2

Residence (Relevant Interest

Reserve No.: 750537. - S34A Licence - RI 514637). Public Purpose: Future public requirements. Notified: 29 June 2007.

File No.: 13/09322.

SCHEDULE 2

Column 1 Column 2

Grazing (Relevant Interest -Section 34A Licence –

RI 516605).

Reserve No.: 201. Public Purpose: Road

purposes.

Notified: 22 September 1884.

File No.: 12/05425.

GRAFTON OFFICE

49-51 Victoria Street, Grafton NSW 2460 (PO Box 2185, Dangar NSW 2309)

Phone: 1300 886 235 Fax: (02) 6642 5375

APPOINTMENT OF RESERVE TRUST

PURSUANT to section 92(1) of the Crown Lands Act 1989, the existing reserve trust specified in Column 1 of the Schedule hereunder, is appointed as trustee of the reserve specified in Column 2 of the Schedule.

ANDREW STONER, M.P.,

Minister for Regional Infrastructure and Services

SCHEDULE

Column 1

Column 2

Clarence Coast Reserve Trust. Part Reserve: 58617.

Part Reserve: 58617.

Public Purpose: Public recreation.

Notified: 26 February 1926. Lots/DP: Lot 7301, DP

1143847; Lot 2, DP 1000916 and Lots 7026 and 7027, DP 1114310, Parish Yamba, County

Clarence. Locality: Yamba. File No.: GF04 R 2.

NOTIFICATION OF CLOSING OF A ROAD

IN pursuance of the provisions of the Roads Act 1993, the road hereunder described is closed and the lands comprised therein cease to be public road and the rights of passage and access that previously existed in relation to the road is extinguished. Upon closing, title to the land, comprising the former public road, vests in the body specified in the Schedule hereunder.

ANDREW STONER, M.P.,

Minister for Regional Infrastructure and Services

Description

Parish – Glen Innes; County – Gough; Land District – Glen Innes; L.G.A. – Glen Innes Severn Shire

Road Closed: Lot 6, DP 1188707.

File No.: AE07 H 135.

Schedule

On closing, the land within Lot 6, DP 1188707 remains vested in the State of New South Wales as Crown land.

Description

Parish – Swinton; County – Hardinge; Land District – Inverell; L.G.A. – Guyra

Road Closed: Lot 1, DP 118348.

File No.: AE06 H 119.

Schedule

On closing, the land within Lot 1, DP 118348 remains vested in the State of New South Wales as Crown land.

Description

Parish – Glen Innes; County – Gough; Land District – Glen Innes; L.G.A. – Glen Innes Severn Shire

Road Closed: Lot 1, DP 1188712.

File No.: AE07 H 135.

Schedule

On closing, the land within Lot 1, DP 1188712 remains vested in the State of New South Wales as Crown land.

Description

Parish – Glen Innes; County – Gough; Land District – Glen Innes; L.G.A. – Glen Innes Severn Shire

Road Closed: Lot 2, DP 1188710.

File No.: AE07 H 135.

Schedule

On closing, the land within Lot 2, DP 1188710 remains vested in the State of New South Wales as Crown land.

Description

Parish – Falconer; County – Sandon; Land District – Armidale; L.G.A. – Guyra

Road Closed: Lots 1-2, DP 1187181.

File No.: AE06 H 413.

Schedule

On closing, the land within Lots 1-2, DP 1187181 remains vested in the State of New South Wales as Crown land.

Description

Parishes – St Clair and Andy; County – Vernon; Land District – Walcha; L.G.A. – Walcha

Road Closed: Lots 1-2, DP 1188536.

File No.: AE06 H 386.

Schedule

On closing, the land within Lots 1-2, DP 1188536 remains vested in the State of New South Wales as Crown land.

Description

Parish – Ditmas; County – Gough; Land District – Glen Innes; L.G.A. – Glen Innes Severn Shire

Road Closed: Lot 1, DP 1187937

File No.: 07/4456.

Schedule

On closing, the land within Lot 1, DP 1187937 remains vested in the State of New South Wales as Crown land.

Description

Parishes – Apsley, Norton and St Clair; County – Vernon; Land District - Walcha; L.G.A. - Walcha

Road Closed: Lots 1-3, DP 1188713.

File No.: 07/2548.

Schedule

On closing, the land within Lots 1-3, DP 1188713 remains vested in the State of New South Wales as Crown land.

Description

Parish – Glen Innes; County – Gough; Land District - Glen Innes; L.G.A. - Glen Innes Severn Shire

Road Closed: Lot 4, DP 1188709.

File No.: AE07 H 135.

Schedule

On closing, the land within Lot 4, DP 1188709 remains vested in the State of New South Wales as Crown land.

Description

Parishes – Stonehenge and Beardy Plains; County - Gough; Land District - Glen Innes; L.G.A. - Glen Innes Severn Shire

Road Closed: Lots 1-2, DP 1188351.

File No.: 07/2441.

Schedule

On closing, the land within Lots 1-2, DP 1188351 remains vested in the State of New South Wales as Crown land.

Description

Parish – Armidale; County – Sandon; Land District – Armidale; L.G.A. – Armidale Dumaresq Road Closed: Lot 1, DP 1189427.

File No.: 08/9420.

Schedule

On closing, the land within Lot 1, DP 1189427 remains vested in the State of New South Wales as Crown land.

NOTICE OF PURPOSE OTHER THAN THE DECLARED PURPOSE PURSUANT TO SECTION 34A(2) OF THE CROWN LANDS ACT 1989

PURSUANT to section 34A(2)(b) of the Crown Lands Act 1989, the Crown reserve with the declared public purpose specified in Column 2 of the Schedules, is to be used or occupied for a purpose other than the declared purpose specified in Column 1 of the Schedules.

ANDREW STONER, M.P.,

Minister for Regional Infrastructure and Services

SCHEDULE 1

Column 1

Column 2

Grazing (Relevant Interest -S34A Licence – RI 511117).

Reserve No.: 93855. Public Purpose: Future public requirements. Notified: 17 October 1980. File No.: 13/03615.

SCHEDULE 2

Column 1

Column 2

Grazing (Relevant Interest – S34A Licence – RI 517682). Storage Area (Relevant

Interest - S34A Licence -

RI 517682).

Dedication No.: 540087. Public Purpose: Public hall. Notified: 1 October 1954. File No.: 13/11767.

SCHEDULE 3

Column 1

Column 2

Grazing (Relevant Interest – Section 34A Licence –

RI 520518).

Reserve No.: 752817. Public Purpose: Future public requirements. Notified: 29 June 2007.

File No.: 13/12814.

APPOINTMENT OF TRUST BOARD MEMBERS

PURSUANT to section 93 of the Crown Lands Act 1989, the persons whose names are specified in Column 1 of the Schedules hereunder, are appointed for the terms of office specified, as members of the trust board for the reserve trust specified opposite thereto in Column 2, which has been established and appointed as trustee of the reserve referred to opposite thereto in Column 3 of the Schedules.

ANDREW STONER, M.P.,

Column 3

Reserve No.: 140022.

Public Purpose: Public hall

and public recreation.

Notified: 31 July 1987. File No.: 11/11405.

Minister for Regional Infrastructure and Services

SCHEDULE 1

Column 1 Column 2 Mary Lee UKI Public Hall CONNERY and Recreation Reserve Trust.

(re-appointment). Kathleen MILLS (re-appointment).

Carolyn Grace JONES (re-appointment).

Kenneth Geoffrey RIPPIN

(re-appointment). Carla Rae WILSON (re-appointment).

Geoffrey Stephen COLWILL

(re-appointment).

Narelle Louise BLESSINGTON

(new member).

Term of Office

For a term commencing the date of this notice and expiring 24 October 2018.

SCHEDULE 2

Column 1 Column 2

Duncan James Mullumbimby DEY Showground (new member).

Column 3 Dedication No.: 540009. Public Purpose: Showground.

Notified: 29 November 1929. File No.: 11/08663.

Term of Office

For a term commencing the date of this notice and expiring 30 November 2014.

HAY OFFICE

126 Lachlan Street (PO Box 182), Hay NSW 2711 Phone: (02) 6990 1800 Fax: (02) 6993 1135

ROADS ACT 1993

ORDER

Transfer of a Crown Road to a Council

IN pursuance of the provisions of section 151, Roads Act 1993, the Crown road specified in Schedule 1 is transferred to the Roads Authority specified in Schedule 2 hereunder, as from the date of publication of this notice and as from that date, the road specified in Schedule 1 ceases to be a Crown road.

ANDREW STONER, M.P., Minister for Regional Infrastructure and Services

SCHEDULE 1

Parish – Thulabin; County – Townsend; Land District – Deniliquin; Local Government Area – Conargo

The Crown road 30.175m wide and variable, west of Lot 126, DP 756330 (as highlighted in the diagram below).



SCHEDULE 2

Roads Authority: Conargo Shire Council.

Lands File Reference: 13/11925.

MAITLAND OFFICE

141 Newcastle Road, East Maitland NSW 2323 (PO Box 2215, Dangar NSW 2309)

Phone: (02) 1300 886 235 Fax: (02) 4934 2252

ROADS ACT 1993

ORDER

Transfer of a Crown Road to a Council

IN pursuance of the provisions of section 151, Roads Act 1993, the Crown road specified in Schedule 1 is transferred to the Roads Authority specified in Schedule 2 hereunder, as from the date of publication of this notice and as from that date the road specified in Schedule 1 ceases to be a Crown road.

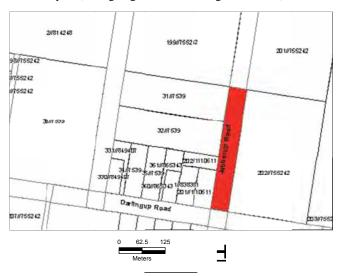
ANDREW STONER, M.P.,

Minister for Regional Infrastructure and Services

SCHEDULE 1

Parish – Morisset; County – Northumberland; Land District – Gosford; Local Government Area – Lake Macquarie

The Crown section of public road being part Jabbarup Road, Wyee, approximately 20.261m wide and 141m in length, from Lot 31, DP 7539 to the intersection of Darlingup Road, Wyee (as highlighted in the diagram below).



SCHEDULE 2

Roads Authority: Lake Macquarie City Council.

Council's Reference: F2013/00854. Lands File Reference: 13/14356.

NEWCASTLE OFFICE

437 Hunter Street, Newcastle NSW 2300 (PO Box 2215, Dangar NSW 2309)

Phone: (02) 1300 886 235 Fax: (02) 4925 3517

NOTIFICATION OF CLOSING OF A ROAD

IN pursuance of the provisions of the Roads Act 1993, the road hereunder described is closed and the lands comprised therein cease to be public road and the rights of passage and access that previously existed in relation to the road is extinguished. Upon closing, title to the land, comprising the former public road, vests in the body specified in the Schedule hereunder.

ANDREW STONER, M.P.,

Minister for Regional Infrastructure and Services

Description

Parish – Kincumber; County – Northumberland; Land District – Gosford; L.G.A. – Gosford

Road Closed: Lot 1, DP 1189072.

File No.: 13/00684.

Schedule

On closing, the land within Lot 1, DP 1189072 remains vested in the State of New South Wales as Crown land.

Description

Parish – Carrawabbity; County – Ashburnham; Land District – Forbes; L.G.A. – Forbes

Road Closed: Lot 1, DP 1189549.

File No.: CL/00725.

Schedule

On closing, the land within Lot 1, DP 1189549 remains vested in the State of New South Wales as Crown land.

Description

Parish – Lewis; County – Wellington; Land District – Orange; L.G.A. – Cabonne

Road Closed: Lots 2-4, DP 1187928 (subject to easement created by Deposited Plan DP 1187928).

File No.: 08/3374.

Schedule

On closing, the land within Lots 2-4, DP 1187928 remains vested in the State of New South Wales as Crown land.

Description

Parishes – Coreen West and Wangamong; County – Denison;

Land District - Corowa; L.G.A. - Corowa

Road Closed: Lots 1-2 and 4, DP 1189562.

File No.: 13/03523.

Schedule

On closing, the land within Lot 1, DP 1189562 remains vested in the State of New South Wales as Crown land.

On closing, the land within Lots 2 and 4, DP 1189562 becomes vested in the State of New South Wales as Crown Land

Council's Reference: W382235.

Description

Parish – Cameron; County – Flinders; Land District – Nyngan; L.G.A. – Bogan

Road Closed: Lot 1, DP 1189451.

File No.: 09/11641:JT.

Schedule

On closing, the land within Lot 1, DP 1189451 remains vested in the State of New South Wales as Crown land.

Description

Parish – Bundaburrah; County – Forbes; Land District – Forbes; L.G.A. – Forbes

Road Closed: Lot 4, DP 1188064 (subject to right of carriageway created by Deposited Plan 1188064).

File No.: 10/03790:AD.

Schedule

On closing, the land within Lot 4, DP 1188064 remains vested in the State of New South Wales as Crown land.

Description

Parish – Gillenbine; County – Cunningham; Land District – Parkes; L.G.A. – Lachlan

Road Closed: Lot 1, DP 1188860.

File No.: CL/00418.

Schedule

On closing, the land within Lot 1, DP 1188860 remains vested in the State of New South Wales as Crown land.

Description

Parish – Wolongong; County – Cunningham; Land District – Condobolin; L.G.A. – Lachlan

Road Closed: Lot 1, DP 1188550.

File No.: 08/0252.

Schedule

On closing, the land within Lot 1, DP 1188550 remains vested in the State of New South Wales as Crown land.

Description

Parish – Gulgong; County – Phillip; Land District – Mudgee; L.G.A. – Mid-Western Regional

Road Closed: Lot 2, DP 1189235.

File No.: 11/03405.

Schedule

On closing, the land within Lot 2, DP1189235 becomes vested in the State of New South Wales as Crown land.

Council's Reference: W404531.

Description

Parishes – Wharfdale and Bulbodny; County – Flinders; Land District – Nyngan; L.G.A. – Bogan

Road Closed: Lot 1, DP 1188499.

File No.: CL/00769.

Schedule

On closing, the land within Lot 1, DP 1188499 remains vested in the State of New South Wales as Crown land.

Description

Parish – Torrens; County – Bathurst; Land District – Bathurst; L.G.A. – Blayney

Road Closed: Lot 1, DP 1188782.

File No.: CL/00808.

Schedule

On closing, the land within Lot 1, DP 1188782 remains vested in the State of New South Wales as Crown land.

Description

Parish – Stubbo; County – Bligh; Land District – Mudgee; L.G.A. – Mid-Western Regional Road Closed: Lot 1, DP 1188740.

File No.: 12/07504.

Schedule

On closing, the land within Lot 1, DP 1188740 remains vested in the State of New South Wales as Crown land.

Description

Parish – Neville; County – Bathurst; Land District – Blayney; L.G.A. – Blayney

Road Closed: Lots 1-4, DP 1188379.

File No.: 13/00380.

Schedule

On closing, the land within Lots 1-4, DP 1188379 remains vested in the State of New South Wales as Crown land.

Description

Parish – Lowther; County – Westmoreland; Land District – Lithgow; L.G.A. – Lithgow

Road Closed: Lot 1, DP 1180547.

File No.: CL/00139.

Schedule

On closing, the land within Lot 1, DP 1180547 remains vested in the State of New South Wales as Crown land.

Description

Parish – Milda; County – Ewenmar; Land District – Coonamble; L.G.A. – Gilgandra

Road Closed: Lot 1, DP 1174483.

File No.: 11/04026.

Schedule

On closing, the land within Lot 1, DP 1174483 remains vested in the State of New South Wales as Crown land.

Description

Parish – Billimari; County – Bathurst; Land District – Cowra; L.G.A. – Cowra

Road Closed: Lot 1, DP 1187661.

File No.: 08/0131.

Schedule

On closing, the land within Lot 1, DP 1187661 remains vested in the State of New South Wales as Crown land.

Description

Parish – Gulgong; County – Phillip; Land District – Mudgee; L.G.A. – Mid-Western Regional

Road Closed: Lot 1, DP 1189235.

File No.: 11/03403.

Schedule

On closing, the land within Lot, 1, DP 1189235 becomes vested in the State of New South Wales as Crown land.

Council's Reference: W404531.

Description

Parish – Curtis; County – Oxley; Land District – Warren; L.G.A. – Warren

Road Closed: Lot 1, DP 1188847 (subject to easement created by Deposited Plan 1188847).

File No.: 12/01986.

Schedule

On closing, the land within Lot 1, DP 1188847 remains vested in the State of New South Wales as Crown land.

Description

Parish – Arajoel; County – Mitchell; Land District – Wagga Wagga; L.G.A. – Wagga Wagga

Road Closed: Lots 2-3, DP 1188241.

File No.: 13/00410.

Schedule

On closing, the land within Lot 2 and part Lot 3, DP 1188241 remains vested in the State of New South Wales as Crown land.

On closing, the land within part Lot 3, DP 1188241 becomes vested in the State of New South Wales as Crown Land.

Council's No.: DW:SJ:R40-010.

Description

Parish – Arajoel; County – Mitchell; Land District – Wagga Wagga; L.G.A. – Wagga Wagga

Road Closed: Lot 1, DP 1188241.

File No.: 12/07288.

Schedule

On closing, the land within Lot 1, DP 1188241 remains vested in the State of New South Wales as Crown land.

Description

Parish – Mitta Mitta; County – Clarendon; Land District – Gundagai; L.G.A. – Junee and Gundagai

Road Closed: Lots 1-2, DP 1182371

File No.: WA05 H 377:JT.

Schedule

On closing, the land within Lot 2 and Part Lot 1, DP 1182371 remains vested in the State of New South Wales as Crown land.

On closing, the land within Part Lot 1, DP 1182371 becomes vested in the State of New South Wales as Crown land.

Council's Reference: CL500935.

NOWRA OFFICE

5 O'Keefe Avenue (PO Box 309), Nowra NSW 2541

Phone: (02) 4428 9100 Fax: (02) 4421 2172

NOTIFICATION OF CLOSING OF A ROAD

IN pursuance of the provisions of the Roads Act 1993, the road hereunder described is closed and the lands comprised therein cease to be public road and the rights of passage and access that previously existed in relation to the road is extinguished. Upon closing, title to the land, comprising the former public road, vests in the body specified in the Schedule hereunder.

ANDREW STONER, M.P., Minister for Regional Infrastructure and Services

Description

Parish – Krawarree; County – Murray; Land District – Braidwood; L.G.A. – Palerang

Road Closed: Lot 2, DP 1188973.

File No.: 13/04252.

Schedule

On closing, the land within Lot 2, DP 1188973 remains vested in the State of New South Wales as Crown land.

NOTICE OF PURPOSE OTHER THAN THE DECLARED PURPOSE PURSUANT TO SECTION 34A(2) OF THE CROWN LANDS ACT 1989

PURSUANT to section 34A(2)(b) of the Crown Lands Act 1989, the Crown reserve with the declared public purpose specified in Column 2 of the Schedules, is to be used or occupied for a purpose other than the declared purpose specified in Column 1 of the Schedules.

ANDREW STONER, M.P., Minister for Regional Infrastructure and Services

SCHEDULE 1

Column 1 Column 2

Grazing (Relevant Interest – S34A Licence – RI 510274).

Reserve No.: 752154. Public Purpose: Future public requirements. Notified: 29 June 2007. File No.: 13/00615.

SCHEDULE 2

Column 1

Grazing (Relevant Interest – Section 34A Licence – RI 519702).

Column 2 Reserve No.: 750203. Public Purpose: Future

public requirements. Notified: 29 June 2007. File No.: 13/12423.

ORANGE OFFICE

92 Kite Street (PO Box 2146), Orange NSW 2800 Phone: (02) 6391 4300 Fax: (02) 6362 3896

NOTICE OF PURPOSE OTHER THAN THE DECLARED PURPOSE PURSUANT TO SECTION 34A(2) OF THE CROWN LANDS ACT 1989

PURSUANT to section 34A(2)(b) of the Crown Lands Act 1989, the Crown reserve with the declared public purpose specified in Column 2 of the Schedules, is to be used or occupied for a purpose other than the declared purpose specified in Column 1 of the Schedules.

ANDREW STONER, M.P., Minister for Regional Infrastructure and Services

SCHEDULE 1

Column 1 Column 2

Environmental Protection and Sustainable Grazing (Relevant Interest – Section 34A public Public

Reserve No.: 94682. Public Purpose: Future public requirements. Notified: 1 May 1981. File No.: 13/12446.

SCHEDULE 2

Column 1

Column 2

Land Buffer Zone (Relevant Interest – S34A Licence – RI 516999).

Reserve No.: 755769. Public Purpose: Future public requirements. Notified: 29 June 2007.

File No.: 13/11277.

ESTABLISHMENT OF RESERVE TRUST

PURSUANT to section 92(1) of the Crown Lands Act 1989, the reserve trust specified in Column 1 of the Schedule hereunder, is established under the name stated in that Column and is appointed as trustee of the reserve specified opposite thereto in Column 2 of the Schedule.

ANDREW STONER, M.P., Minister for Regional Infrastructure and Services

SCHEDULE

Column 1 Column 2

Dark Corner Public Reserve No.: 42393. Recreation Reserve Trust. Public Purpose: Public

recreation.

Notified: 22 January 1908. File No.: OE82 R 21.

APPOINTMENT OF TRUST BOARD MEMBERS

PURSUANT to section 93 of the Crown Lands Act 1989, the persons whose names are specified in Column 1 of the Schedule hereunder, are appointed for the terms of office specified, as members of the trust board for the reserve trust specified opposite thereto in Column 2, which has been established and appointed as trustee of the reserve referred to opposite thereto in Column 3 of the Schedule.

ANDREW STONER, M.P., Minister for Regional Infrastructure and Services

SCHEDULE

Column 1 Column 3 Column 2 Graham **Edith Recreation** Reserve No.: 44182. FISHER-SMITH Reserve Trust. Public Purpose: Public recreation. (re-appointment). Heather Lesley Notified: 28 July 1909. File No.: OE81 R 1. **JAMIESON** (re-appointment). Glenn Andrew SHERLOCK (re-appointment). Georgina STUART

(new member).

(re-appointment).

Raymond Charles FITZPATRICK

Term of Office

For a term commencing 28 November 2013 and expiring 27 November 2018.

SYDNEY METROPOLITAN OFFICE

Level 12, Macquarie Tower, 10 Valentine Avenue, Parramatta 2150 (PO Box 3935, Parramatta NSW 2124)

Phone: (02) 8836 5300 Fax: (02) 8836 5365

REVOCATION OF APPOINTMENT OF RESERVE TRUST

PURSUANT to section 92 (3) (c) of the Crown Lands Act 1989, the appointment of the reserve trust specified in Column 1 of the Schedule hereunder, as trustee of the reserve(s), or part(s) of the reserve(s), specified opposite thereto in Column 2 of the Schedule, is revoked.

ANDREW STONER, M.P., Minister for Regional Infrastructure and Services

SCHEDULE

Column 1 Column 2

Catholic Metropolitan Dedication No.: 500802. Cemeteries Trust. Public Purpose: General

cemetery.

Notified: 29 April 1884. File No.: 12/04099.

APPOINTMENT OF RESERVE TRUST AS TRUSTEE OF A RESERVE

PURSUANT to section 92 (1) of the Crown Lands Act 1989, the reserve trust specified in Column 1 of the Schedule hereunder, is appointed as trustee of the reserve specified opposite thereto in Column 2 of the Schedule.

ANDREW STONER, M.P.,

Minister for Regional Infrastructure and Services

SCHEDULE

Column 1 Column 2

Northern Metropolitan Dedication No.: 500802. Cemeteries Trust. Public Purpose: General

cemetery.

Notified: 29 April 1884. File No.: 12/04099.

REVOCATION OF RESERVATION OF CROWN LAND

PURSUANT to section 90 (1) of the Crown Lands Act 1989, the reservation of Crown land specified in Column 1 of the Schedule hereunder, is revoked to the extent specified opposite thereto in Column 2 of the Schedule.

ANDREW STONER, M.P.,

Minister for Regional Infrastructure and Services

SCHEDULE

Column 1 Column 2

Land District: Metropolitan. Lot 47, DP 263492.

Council: Sutherland.
Parish: Holsworthy.
County: Cumberland.
Location: Illawong.
Reserve: 752034.
Purpose: For future
public requirements.

Column 1 Column 2

Notified: 29 June 2007,

Folio 4182.

File No.: MN02 H 301.

DEDICATION OF CROWN LAND AS PUBLIC ROAD

IN pursuance of the provisions of section 12, Roads Act 1993, the Crown land specified in Schedule 1 is dedicated as public road, not being a Crown public road, under the control of the Roads Authority specified in Schedule 2 hereunder, as from the date of publication of this notice.

ANDREW STONER, M.P.,

Minister for Regional Infrastructure and Services

SCHEDULE 1

Land District: Metropolitan.

Local Government Area: Sutherland.

Parish: Holsworthy. County: Cumberland. Lot 47, DP 263492.

SCHEDULE 2

Roads Authority: Sutherland Shire Council.

File No.: MN02 H 301.

Council's Reference: CP/02/130062.

RESERVATION OF CROWN LAND

PURSUANT to section 87 of the Crown Lands Act 1989, the Crown land specified in Column 1 of the Schedules hereunder, is reserved as specified opposite thereto in Column 2 of the Schedules.

ANDREW STONER, M.P.,

Minister for Regional Infrastructure and Services

SCHEDULE 1

Column 1 Column 2

Land District: Metropolitan. Reserve No.: 1037468. Local Government Area: Public Purpose: Access.

Pittwater Council.
Locality: McCarrs Creek.
Lot 7318, DP No. 1187837#,
Parish Broken Bay,
County Cumberland.

Area: About 834 square metres.

File No.: MN79 R 57.

Disclaimer: Please note that the above Lot numbers

marked # are for Departmental use only.

Reserve No.: 1037828.

Public Purpose: Public

recreation.

Column 1 Column 2

Land District: Metropolitan.
Local Government Area:
Pittwater Council.
Locality: Whale Beach.
Lot 7350, DP No. 1187838#

Locality: Whale Beach.
Lot 7350, DP No. 1187838#
and Lot 7344, DP No.
1166027, Parish Narrabeen,
County Cumberland.
Area: About 10 47 becters

Area: About 19.47 hectares.

File No.: 13/14397.

Note: This reservation revokes that part of Reserve 752046 being the whole of Lot 7344, DP 116027.

Disclaimer: Please note that the above Lot numbers marked # are for Departmental use only.

APPOINTMENT OF RESERVE TRUST AS TRUSTEE OF A RESERVE

PURSUANT to section 92(1) of the Crown Lands Act 1989, the reserve trust specified in Column 1 of the Schedule hereunder, is appointed as trustee of the reserve specified opposite thereto in Column 2 of the Schedule.

ANDREW STONER, M.P., Minister for Regional Infrastructure and Services

SCHEDULE

Column 1 Column 2

McCarrs Creek Public Reserve No.: 1037468.
Recreation (R91656) Public Purpose: Access.
Reserve Trust. Notified: This day.

File No.: MN79 Ř 57.

ESTABLISHMENT OF RESERVE TRUST

PURSUANT to section 92(1) of the Crown Lands Act 1989, the reserve trust specified in Column 1 of the Schedule hereunder, is established under the name stated in that Column and is appointed as trustee of the reserve specified opposite thereto in Column 2 of the Schedule.

ANDREW STONER, M.P., Minister for Regional Infrastructure and Services

SCHEDULE

Column 1 Column 2

Whale Beach Rock Baths (R1037828) Reserve Trust. Reserve No.: 1037828. Public Purpose: Public

recreation. Notified: This day. File No.: 13/14397.

APPOINTMENT OF CORPORATION TO MANAGE RESERVE TRUST

Pursuant to section 95 of the Crown Lands Act 1989, the corporation specified in Column 1 of the Schedule hereunder, is appointed to manage the affairs of the reserve trust specified opposite thereto in Column 2, which is trustee of the reserve referred to in Column 3 of the Schedule.

SCHEDULE

Column 1 Column 2 Column 3

Pittwater Council. Whale Beach Rock Baths (R1037828) Reserve No.: 1037828. Public Purpose: Public

recreation. Notified: This day. File No.: 13/14397.

For a term commencing the date of this notice

Reserve Trust.

WAGGA WAGGA OFFICE

Corner Johnston and Tarcutta Streets (PO Box 60), Wagga Wagga NSW 2650 Phone: (02) 6937 2700 Fax: (02) 6921 1851

ERRATUM

THE notification appearing in the *New South Wales Government Gazette* of the 16 November 2012, Folio 4693, under the heading Revocation of Appointment of Reserve Trust.

The Reserve number should have read "Reserve No. 1011568".

REVOCATION OF RESERVATION OF CROWN LAND

PURSUANT to section 90 of the Crown Lands Act 1989, the reservation of Crown land specified in Column 1 of the Schedule hereunder, is revoked to the extent specified opposite thereto in Column 2 of the Schedule.

ANDREW STONER, M.P., Minister for Regional Infrastructure and Services

SCHEDULE

Column 1 Column 2

Land District: Gundagai. Lot 271, DP 751000, Parish Local Government Area: Wagara, County Buccleuch. Gundagai.

Locality: Darbalara. Reserve No.: 751000. Public Purpose: Future public requirements. Notified: 29 June 2007. File No.: 12/03672.

ROADS ACT 1993

Order

Transfer of Crown Road to a Council

IN pursuance of the provisions of section 151, Roads Act 1993, the Crown public roads specified in Schedule 1 are transferred to the Roads Authority specified in Schedule 2 hereunder, as from the date of publication of this notice and as from that date, the roads specified in Schedule 1 cease to be Crown public road.

ANDREW STONER, M.P., Minister for Regional Infrastructure and Services

SCHEDULE 1

Parishes – Holbrook and Woomargama; County – Goulburn; Land District – Albury; Shire – Greater Hume Shire Council

Crown public roads being 20.115 metres wide and shown as Lot 34, DP 1156130; Lots 23, 25 and 29, DP 1157532; Lots 41, 48 and 51, DP 1158310; Lots 63, 64 and 65, DP 1181674 and Lot 34, DP 1180780 at Woomargama.

SCHEDULE 2

Roads Authority: Greater Hume Shire Council.

File No.: 13/14482. Reference: W523814.

SCHEDULE 1

Parish – Minjary; County – Wynyard; Land District – Tumut; Shire – Tumut Shire Council

Crown public road being 30.175 metres wide and known at Junction Street in the village of Minjary and located west of sections 13 and 15, DP 758677.

SCHEDULE 2

Roads Authority: Tumut Hume Shire Council.

File No.: 13/14546. Reference: W523112.

NOTICE OF PURPOSE OTHER THAN THE DECLARED PURPOSE PURSUANT TO SECTION 34A(2) OF THE CROWN LANDS ACT 1989

PURSUANT to section 34A(2)(b) of the Crown Lands Act 1989, the Crown reserve with the declared public purpose specified in Column 2 of the Schedules, is to be used or occupied for a purpose other than the declared purpose specified in Column 1 of the Schedules.

ANDREW STONER, M.P., Minister for Regional Infrastructure and Services

SCHEDULE 1

Column 1 Column 2

Environmental Protection and Sustainable Grazing (Relevant Interest – Licence 519254). Reserve No.: 2370. Public Purpose: Public purposes. Notified: 23 February 188

Notified: 23 February 1880. File No.: 13/12191.

SCHEDULE 2

Column 1 Column 2

Environmental Protection and Sustainable Grazing (Relevant Interest – Licence 519254).

Reserve No.: 757235. Public Purpose: Future public requirements. Notified: 29 June 2007. File No.: 13/12191.

SCHEDULE 3

Column 1 Column 2

Environmental Protection and Sustainable Grazing (Relevant Interest – S34A Licence – RI 514902).

Column 2

Reserve No.: 93814.

Public Purpose: Future public requirements.

Notified: 17 October 1980. File No.: 13/10051.

SCHEDULE 4

Column 1 Column 2

Environmental Protection and Sustainable Grazing (Relevant Interest – Section 34A Licence – RI 520167). Reserve No.: 755896. Public Purpose: Future public requirements. Notified: 29 June 2007. File No.: 13/12614.

Column 1

Agriculture (Relevant Interest – Licence 516526). **Environmental Protection and**

Sustainable Grazing (Relevant Interest -Licence 516526).

Column 2

Reserve No.: 750861. Public Purpose: Future public requirements. Notified: 29 June 2007. File No.: 13/10929.

APPOINTMENT OF TRUST BOARD MEMBERS

PURSUANT to section 93 of the Crown Lands Act 1989, the persons whose names are specified in Column 1 of the Schedules hereunder, are appointed for the terms of office specified, as members of the trust board for the reserve trust specified opposite thereto in Column 2, which has been established and appointed as trustee of the reserve referred to opposite thereto in Column 3 of the Schedules.

> ANDREW STONER, M.P., Minister for Regional Infrastructure and Services

> > Column 3

Dedication No.: 620011.

Notified: 21 September 1917.

File No.: WA80 R 158-02.

Public Purpose: Public

recreation.

SCHEDULE 1

Column 1 Mark Wesley **LAVIS**

Peter James

Column 2 Balldale

Recreation (re-appointment). Reserve Trust.

WILSON (re-appointment). Andrew MITCHELL (re-appointment). Antonia Louise JOSS (re-appointment).

Term of Office

For a term commencing the date of this notice and expiring 24 October 2018.

SCHEDULE 2

Column 1 Column 2 Vickie Anne Carabost

WILLIAMS Recreation (re-appointment). Reserve Trust. Leslie John

WILLIAMS (re-appointment). Robert Alfred GALE

(re-appointment).

Column 3

Reserve No.: 47919. Public Purpose: Public recreation.

Notified: 3 July 1912. File No.: WA80 R 18.

Term of Office

For a term commencing 1 December 2013 and expiring 30 November 2018.

SCHEDULE 3

Column 3

Reserve No.: 87200.

recreation.

Public Purpose: Public

Notified: 30 May 1969.

File No.: WA81 R 9.

Column 1 Column 2 Annette Ethel Oberne BURBIDGE

Recreation (re-appointment). Reserve Trust.

STARR (new member). Robert Stanley ELLIS (re-appointment). Julie Margaret ADAMS

(new member). Ainsley Jennifer WOLTER

(new member).

Marilyn Joy

Term of Office

For a term commencing 1 December 2013 and expiring 30 November 2018.

WESTERN REGION OFFICE

45 Wingewarra Street (PO Box 1840), Dubbo NSW 2830

Phone: (02) 6883 5400 Fax: (02) 6884 2067

ALTERATION OF PURPOSE/CONDITIONS OF A WESTERN LANDS LEASE

IT is hereby notified that in pursuance of the provisions of section 18J, Western Lands Act 1901, the purpose and conditions of the undermentioned Western Lands Lease have been altered as shown.

ANDREW STONER, M.P., Minister for Regional Infrastructure and Services

Administrative District – Walgett; Shire – Walgett; Parishes of Bon Bon and Mooroo; County of Finch

The purpose of Western Land Leases 5355 and 10942, being the land contained within Folio Identifiers 3077/765302 and 4435/767420 respectively have been altered from "Grazing" to "Grazing and Cultivation (Dryland)" effective from 1 October 2013.

The purpose of Western Lands Lease 3713 being the land contained within Folio Identifier 1685/767412 has been altered from "Pastoral" to "Grazing and Cultivation (Dryland)" effective from 1 October 2013.

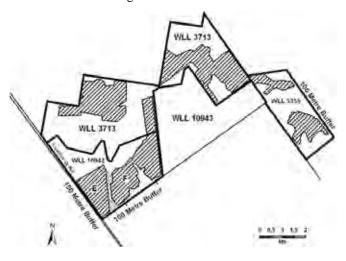
As a consequence of the alteration of purpose and conditions rent will be assessed annually in line with the Western Lands Act 1901 and Regulations.

The conditions of Western Land Leases 3713, 5355 and 10942 have been altered effectively from 1 October 2013 by the inclusion of the following Special Conditions.

SPECIAL CONDITIONS ATTACHED TO WESTERN LANDS LEASES Nos 3713, 5355 and 10942

- (1) The lessee shall only cultivate an area of 1,521 hectares as indicated by the yellow edged area on the diagram bereunder.
 - (a) Cultivation is permitted over the whole area covered by this Consent unless the Commissioner has required that specific areas remain uncultivated.
 - (b) The lessee must ensure that sandhills and other soils with a surface texture of loamy sand or coarser are left uncultivated unless specifically approved by the Commissioner.
 - (c) The lessees shall ensure land within 60 metres of any texture contrast or duplex soil area remains uncultivated except in accordance with a plan approved by the Commissioner. Texture contrast (or duplex) soils are soil types which have a sandy to loamy topsoil abruptly overlying a clay subsoil and are prone to scalding (producing clay pans and hummocks).
 - (d) The lessee shall ensure areas with a slope greater than 2% remain uncultivated until any soil conservation measures documented in a plan approved by the Commissioner have been implemented at the lessees' expense.
 - (e) The lessee shall ensure incised drainage lines, other than man-made structures, which carry water after storms are left uncultivated in the channels and for a distance of at least 20 metres on either side of the banks of the channels except when the Commissioner specifies otherwise.

- (f) The lessee shall ensure that cultivation and associated activities do not interfere with any road formation within the allowable area.
- (g) The lessee shall undertake any appropriate measures, at his/her own expense, ordered by the Commissioner to rehabilitate any degraded cultivated areas.
- (h) The lessee shall establish windbreaks at his/her own expense as may be ordered by the Commissioner to provide adequate protection of the soil.
- (i) The lessee shall ensure that cultivation and cropping do not alter the natural flood regime. Crops are not to be protected by levees.
- (j) The lessee shall undertake any fuel management and/ or provision of fire trail access in accordance with fire mitigation measures.
- (k) There shall be no cultivation within 100 metres of the Southern property boundary fence-line of Western Lands Lease 10942 as indicated on the diagram
- (1) There shall be no cultivation within 100 metres of Cumborah Road on the South Western boundary of Western Lands Lease 10942 as indicated on the diagram.
- (m) There shall be no cultivation within 100 metres of the Eastern property boundary fence-line of Western Lands Lease 5355 as indicated on the diagram.
- (n) There shall be no cultivation at any time between Area E and Area F as indicated on the diagram with cross hatching.



NOTICE OF PURPOSE OTHER THAN THE DECLARED PURPOSE PURSUANT TO SECTION 34A(2) OF THE CROWN LANDS ACT 1989

PURSUANT to section 34A(2)(b) of the Crown Lands Act 1989, the Crown reserve with the declared public purpose specified in Column 2 of the Schedule, is to be used or occupied for a purpose other than the declared purpose specified in Column 1 of the Schedule.

ANDREW STONER, M.P.,

Minister for Regional Infrastructure and Services

Column 1 Column 2

Dugout (Relevant Interest – Section 34A Licence – RI 516843).

Reserve No.: 1013834. Public Purpose: Future public requirements. Notified: 29 June 2007. File No.: 13/11241.

WATER

WATER ACT 1912

AN application for a licence, under section 10 of Part 2 of the Water Act 1912, has been received as follows:

Andrew James MUNRO for a dam on Nowlands Creek on Lots 5 and 29, DP 751483, Parish Ward, County Clarke, for conservation of water for stock purposes (Reference: 30SL067248).

Any inquiries should be directed to (02) 6641 6500.

Written objections, from any local occupier or statutory authority, specifying grounds and how their interests are affected, must be lodged with the NSW Office of Water, Locked Bag 10, Grafton NSW 2460, within 28 days of this publication.

PETER HACKETT, Water Regulation Officer

WATER ACT 1912

APPLICATIONS for approval under Part 8 of the Water Act 1912, being within a proclaimed (declared) local area under section 5(4) of the said Act have been received as follows:

Macquarie River Valley

Peter John THOMAS and Marion Isobel THOMAS for existing levees and water storage on the Macquarie River Floodplain on Lot 2, DP 213583 and Lots 1, 2, 3, 4 and 5, DP 787897, all within the Parish of Mumblebone, County of Gregory, for prevention of inundation of land by floodwaters and water storage. (New Approval: 80CW809674).

IAI AUSTRALIA FIND II PTY LTD for 2 x levee on the Macquarie River Floodplain on Lots 81 to 83 and 85, DP 753476; Lot 84, DP 755275; Lot 2, DP 799229, in the Parish of Geerigan and Lot 112, DP 753476, in the Parish of Mumblebone and crown roads adjacent to listed lots, all within the County of Gregory, for the prevention of inundation of land by floodwaters; and above ground channels on Lots 84 and 85, DP 755275; Lot 87, DP 753476; Lots 2 and 3, DP 799229 and Lot 83, DP 753476, in the Parish of Geerigan and Lots 86, 88 and 95, DP 753476 and Lot 2, DP 860583, in the Parish of Mumblebone and crown roads adjacent to listed lots, all within the county of Gregory, for the purpose of conveyance of water. (New Approval: 80CW809668).

Any inquiries should be directed to (02) 6841 7414.

Written objections, from any local occupier or statutory authority, specifying grounds and how their interests are affected, must be lodged with the NSW Office of Water, PO Box 717, Dubbo NSW 2830, within 28 days of this publication.

RICHARD WHEATLEY, Senior Water Regulation Officer

Other Notices

ASSOCIATIONS INCORPORATION ACT 2009

Reinstatement of Cancelled Association Pursuant to Section 84

TAKE notice that the incorporation of GOSFORD CITY MODEL RAILROAD INCORPORATED (Y2129044) cancelled on 20 February 2009 is reinstated pursuant to section 84 of the Associations Incorporation Act 2009.

Dated this 23rd day October of 2013.

CHRISTINE GOWLAND, Delegate of the Commissioner, NSW Fair Trading

ASSOCIATIONS INCORPORATION ACT 2009

Cancellation of Incorporation Pursuant to Section 72

TAKE notice that the incorporation of the following associations is cancelled by this notice pursuant to section 72 of the Associations Incorporation Act 2009.

Cancellation is effective as at the date of gazettal.

Cowra District Business Education Management Group Incorporated – Y2947345

Lewisham Old Boys' Rugby League Football Club Incorporated – Inc9890779

Dubbo Physique Association Incorporated - Inc9893271

Prager Bushland Conservation Group Incorporated – Inc9894468

Michael Murnane Appeal Incorporated - Inc9882371

Blue Dragon Children's Foundation Incorporated – Inc9881392

Wagga Wagga Primary Schools Cricket Association Incorporated – Y1624824

The Blacktown and District Bicentennial Museum Association Inc – Y0609627

Bombala Literary Arts Centre Incorporated – Inc9874678 Barham Festival Committee Incorporated – Inc9889299

Dated this 23rd day of October 2013.

ROBYNE LUNNEY, Delegate of the Commissioner, NSW Fair Trading

MENTAL HEALTH ACT 2007

Section 109

Declaration of Mental Health Facility

I, DR MARY FOLEY, Director General of the NSW Ministry of Health, pursuant to section 109 of the Mental Health Act 2007, DO HEREBY

- (a) DECLARE the following premises of Wagga Wagga Base Hospital to be a declared mental health facility for the purposes of the Mental Health Act 2007:
 - Mental Health Acute Inpatient Unit, located on Level 1 of the Mental Health Building, Wagga Wagga Base Hospital, corner Edwards Street and Docker Street, Wagga Wagga NSW 2650

- Mental Health High Dependency Unit, located on Level 1 of the Mental Health Building, Wagga Wagga Base Hospital, corner Edwards Street and Docker Street, Wagga Wagga NSW 2650
- Mental Health Sub-Acute Inpatient Unit, located on Level 2 of the Mental Health Building, Wagga Wagga Base Hospital, corner Edwards Street and Docker Street, Wagga Wagga NSW 2650
- (b) DECLARE this facility to be designated as a "mental health assessment and inpatient treatment" facility.

Signed this 17th day of October 2013.

Dr MARY FOLEY, Director General

MENTAL HEALTH ACT 2007

Section 109

Declaration of Mental Health Facility

I, DR MARY FOLEY, Director General of the NSW Ministry of Health, pursuant to section 109 of the Mental Health Act 2007, and section 43 of the Interpretation Act 1987, DO HEREBY

- (a) REVOKE the Order published in the NSW Government Gazette of 14 August 1987 declaring Gissing House of Wagga Wagga Base Hospital to be a place for the admission and temporary treatment of mentally ill persons for the purposes of the Mental Health Act 1958 (which was taken to be a hospital in accordance with clause 4 (1) of Schedule 7 of the Mental Health Act 1990, which in turn was taken to be a declared mental health facility in accordance with clause 5 (1) of Schedule 6 of the Mental Health Act 2007); and
- (b) DECLARE the following premises of Wagga Wagga Base Hospital to be a declared mental health facility for the purposes of the Mental Health Act 2007:
 - Gissing House, located on Lewis Drive, Wagga Wagga Base Hospital, corner Edwards Street and Docker Street, Wagga Wagga NSW 2650
- (c) DECLARE this facility to be designated as a "mental health assessment and inpatient treatment" facility.

Signed this 17th day of October 2013.

Dr MARY FOLEY, Director General

NATIONAL PARKS AND WILDLIFE ACT 1974

Worimi Conservation Lands Draft Plan of Management

A draft plan of management for the Worimi Conservation Lands (incorporating Worimi National Park, Worimi Regional Park and Worimi State Conservation Area) has been prepared by the WCL Board of Management and is on exhibition until 17 February 2014.

Copies of the plan may be viewed at the Worimi Local Aboriginal Land Council (2163 Nelson Bay Road, Williamtown), Karuah Local Aboriginal Land Council (16

Mustons Road, Karuah), Port Stephens Council (116 Adelaide Street, Raymond Terrace), Port Stephens Visitor Information Centre (60 Victoria Parade, Nelson Bay), Newcastle City Council (282 King Street, Newcastle), Maitland City Council (285-287 High Street, Maitland), at the National Parks and Wildlife Service's Lower North Coast Regional Office (12B Teramby Road, Nelson Bay) and at local libraries in the Port Stephens, Newcastle and Maitland areas. The draft plan and supporting information can also be viewed and downloaded at www.worimiconservationlands.com.

Written submissions on the plan must be received by Monday, 17 February 2014, either via the website, by mail to The Planner, WCL, Locked Bag 99, Nelson Bay NSW 2315 or by email to draftplan@worimiconservationlands.com.

All submissions received are a matter of public record and are available for public inspection upon request. Your comments on this plan may contain information that is defined as "personal information" under the NSW Privacy and Personal Information Protection Act 1998. The submission of personal information with your comments is voluntary.

NATIONAL PARKS AND WILDLIFE ACT 1974

Bugong National Park and Tapitallee Nature Reserve Draft Plan of Management

> Bomaderry Creek Regional Park Draft Plan of Management

THE above draft plans of management have been prepared and are now on exhibition until Monday, 3 February 2014.

Copies of the plans may be viewed at the NPWS South Coast Region Office, 55 Graham Street, Nowra (phone: 4423 2170); the NPWS Nowra Area Office, Flatrock Road, West Nowra; Fitzroy Falls Visitor Centre; Minnamurra Rainforest Centre and Nowra Library, 10 Berry Street, Nowra. The plans can also be viewed and downloaded from the web www.environment.nsw.gov.au (use 'quicklinks' to 'park management plans').

Written submissions on the plans must be received by 3 February 2014 and can be sent: by mail to The Planning Officer, NPWS, PO Box 707, Nowra NSW 2541; or lodged via the website.

All submissions received by NPWS are a matter of public record and are available for inspection upon request. Your comments on these plans may contain information that is defined as "personal information" under the NSW Privacy and Personal Information Protection Act 1998. The submission of personal information with your comments is voluntary.

NATIONAL PARKS AND WILDLIFE ACT 1974

Jenolan Karst Conservation Reserve Draft Plan of Management

A draft plan of management for Jenolan Karst Conservation Reserve has been prepared and is on exhibition until Thursday, 23 January 2014.

Copies of the plan may be viewed at the NPWS Kanangra Area Office, 30 Ross Street, Oberon NSW 2787; or the NPWS Blue Mountains Regional Office, Level 1, 39 Whitton Street, North Katoomba NSW 2780; Office of Environment

and Heritage Head Office, Level 14, 59-61 Goulburn Street, Sydney (9995 5000); Oberon Visitor Centre, 48 Ross Street, Oberon NSW 2790; Caves House Jenolan Caves and the Jenolan Caves Tours Booking Office, 4655 Jenolan Caves Road, Jenolan Caves NSW 2790. The plan is also on the website: www.environment.nsw.gov.au (use 'quicklinks' to 'park management plans').

Written submissions on the plan must be received by The Planner, NPWS, PO Box 1020, Dubbo NSW 2830 through the website by Thursday, 23 January 2014.

All submissions received by NPWS are a matter of public record and are available for public inspection upon request. Your comments on this plan may contain information that is defined as "personal information" under the NSW Privacy and Personal Information Protection Act 1998. The submission of personal information with your comments is voluntary.

POISONS AND THERAPEUTIC GOODS ACT 1966

Order Under Clause 175 (1), Poisons and Therapeutic Goods Regulation 2008

Restoration of Drug Authority

IN accordance with the provisions of Clause 175 (1) of the Poisons and Therapeutic Goods Regulation 2008, a direction has been issued that the Order that took effect on and from 3 September 2004 prohibiting Mr Andrew BIRCHNELL (PHA0000990154) of 1/42 Queen Street, Warners Bay NSW 2282, from supplying or having possession of, or manufacturing drugs of addiction as authorised by clauses 101 (1) and 102 of the Poisons and Therapeutic Goods Regulation 2008, for the purpose of his profession as a registered pharmacist, shall cease to operate from 23 October 2013.

Dated: 16 October 2013.

Dr MARY FOLEY, Director-General, New South Wales Ministry of Health

POISONS AND THERAPEUTIC GOODS ACT 1966

Order under Clause 175 (1), Poisons and Therapeutic Goods Regulation 2008

Withdrawal of Drug Authority

IN accordance with the provisions of Clause 175 (1) of the Poisons and Therapeutic Goods Regulation 2008 an Order has been made on Ms Samantha TRAVERS (NMW0001328908) of 25A Cromwell Street, Croydon NSW 2132 prohibiting her, until further notice, as a nurse from having possession of and supplying drugs of addiction as authorised by Clauses 101 and 103 of the Regulation.

This Order is to take effect on and from 1 November 2013. Dated at Sydney, 23 October 2013.

Dr MARY FOLEY,
Director-General,
Ministry of Health, New South Wales.

SURVEYING AND SPATIAL INFORMATION ACT 2002

Restoration of Name to the Register of Surveyors

PURSUANT to the provisions of the Surveying and Spatial Information Act 2002, section 10A (3), the undermentioned Land Surveyors has been restored to the Register of Surveyors.

Name	Date of Original Registration	Removal Date	Restoration Date
BROWNE, Geoffrey Alymore	29 March 1968	1 September 2013	27 September 2013
HOFFMANN, Sandra Marie	7 April 2009	1 September 2011	27 September 2013
PENGELLY, Ian Frederick Thomas	12 September 1986	1 September 2013	27 September 2013

D. J. MOONEY, President M. C. SPITERI, Registrar

SURVEYING AND SPATIAL INFORMATION ACT 2002

Restoration of Name to the Register of Surveyors

PURSUANT to the provisions of the Surveying and Spatial Information Act 2002, section 10A (3), the undermentioned Mining Surveyors (Unrestricted) have been restored to the Register of Surveyors.

Name	Date of Original Registration	Removal Date	Restoration Date
MORPHEW, Robert Hilliard	•	1 September 2013	30 September 2013
PRICE, Kevin	31 October 2003	1 September 2013	10 October 2013
SMITH, Justin James	10 February 2004	1 September 2013	27 September 2013

D. J. MOONEY, President M. C. SPITERI, Registrar

THOROUGHBRED RACING ACT 1996 AUSTRALIAN JOCKEY AND SYDNEY TURF CLUBS MERGER ACT 2010

Statutory Reviews

THE Minister for Tourism, Major Events, Hospitality and Racing and the Minister for the Arts, is undertaking statutory reviews of the Thoroughbred Racing Act 1996 and Australian Jockey and Sydney Turf Club Act 2010. Due to the related nature of the legislation the reviews are being conducted in parallel. Copies of the Acts are available at www.legislation. nsw.gov.au.

The reviews will determine whether the policy objectives of the Acts remain valid and whether the terms of the Acts remain appropriate for securing those objectives.

Written submissions to the reviews are invited from Monday, 18 November 2013. Any interested person and organisation may make a submission to the reviews. Explanatory Papers providing information about the reviews and the two Acts will be available from the NSW Office of Liquor, Gaming and Racing's website www.olgr.nsw.gov.au/thoroughbredreviews from that date.

Submissions should be provided in Microsoft Word format and sent by email to thoroughbred.reviews@olgr.nsw.gov.au. Submissions can also be forwarded to:

Thoroughbred Reviews, Policy and Strategy Branch, NSW Office of Liquor, Gaming and Racing, GPO Box 7060, Sydney NSW 2001

The closing date for submissions is 13 December 2013.

THREATENED SPECIES CONSERVATION ACT 1995

Order to Revoke and to Remove all Private Native Forestry Exclusions from Biodiversity Certification of the Native Vegetation Reform Package

- I, Robyn Parker, Minister for the Environment:
 - 1. Revoke the order to include private native forestry in the biodiversity certification of the native vegetation reform package, published in the *NSW Government Gazette* on 1 August 2007; and
 - 2. Amend the order conferring biodiversity certification on the native vegetation reform package published in the *NSW Government Gazette* on 25 November 2005 by deleting the following paragraphs from that order:
 - "Pursuant to section 126C (4) of the Act, I exclude private native forestry from the certification of the native vegetation reform package."

"Private native forestry means the clearing of native vegetation for a purpose described in paragraph (i) (Private Native Forestry) of Schedule 3 to SEPP 46, as referred to in clause 41 (1) of the Native Vegetation Regulation 2005."

This order is made under section 126C of the Threatened Species Conservation Act 1995 and section 43 of the Interpretation Act 1987.

This order is to take effect on and from 23 September 2013 or when it is published in the *NSW Government Gazette*, whichever is the later.

Signed at Sydney, this 11th day of October 2013.

ROBYN PARKER, M.P., Minister for the Environment

Note: This order ensures that biodiversity certification of the native vegetation reform package extends to all private native forestry.

TRANSPORT ADMINISTRATION ACT 1988

LAND ACQUISITION (JUST TERMS COMPENSATION) ACT 1991

Notice of Compulsory Acquisition of Land for the Purposes of Transport for NSW

TRANSPORT for NSW, with the approval of Her Excellency the Governor, declares that the land described in the Schedule hereto is acquired by compulsory process under the provisions of the Land Acquisition (Just Terms Compensation) Act 1991 for the purposes of Transport for NSW, as authorised by the Transport Administration Act 1988.

Dated this 18th day of October 2013.

TERRY BRADY, General Manager, Country Rail Contracts Transport Services Division

SCHEDULE

All those pieces or parcels of land situated in the Locality of Willow Tree in the Local Government Area of Liverpool Plains, Parish of Willow Tree, County of Buckland and State of New South Wales, being identified as Lots 1, 2 and 3 in Deposited Plan 1177406, having an approximate area of 899.4 square metres said to be in the ownership of Liverpool Plains Shire Council.

TRANSPORT ADMINISTRATION ACT 1988

LAND ACQUISITION (JUST TERMS COMPENSATION) ACT 1991

Notice of Compulsory Acquisition of Land for the Purposes of Transport for NSW

TRANSPORT for NSW, with the approval of Her Excellency the Governor, declares that the land described in the Schedule hereto is acquired by compulsory process under the provisions of the Land Acquisition (Just Terms Compensation) Act 1991 for the purposes of Transport for NSW, as authorised by the Transport Administration Act 1988.

Dated this 18th day of October 2013.

TERRY BRADY, General Manager, Country Rail Contracts, Transport Services Division

SCHEDULE

All those pieces or parcels of land situated in the locality of Valla in the Local Government Area of Nambucca Valley, Parish of Valley Valley, County of Raleigh and State of New South Wales, being identified as Lot 1 in Deposited Plan 1176917, Lot 2 in Deposited Plan 1176917, Lot 3 in Deposited Plan 1176917, Lot 4 in Deposited Plan 1176917, Lot 5 in Deposited Plan 1176917, Lot 6 in Deposited Plan 1176917 and Lot 7 in Deposited Plan 1176917, having an area of 9,906 square metres and said to be in the ownership of Nambucca Shire Council.

PRIVATE ADVERTISEMENTS

COUNCIL NOTICES

BLACKTOWN CITY COUNCIL

Erratum

THE following notice replaces one advertised on page 4313, folio 7213 of the New South Wales Government Gazette No. 124 dated 4 October 2013. The gazettal date remains 4 October 2013.

Local Government Act 1993

Land Acquisition (Just Terms Compensation) Act 1991 Notice of Compulsory Acquisition of Land

BLACKTOWN CITY COUNCIL declares with the approval of Her Excellency the Governor that the lands described in the Schedule below, excluding any mines or deposits of minerals in the lands, are acquired by compulsory process in accordance with the provisions of the Land Acquisition (Just Terms Compensation) Act 1991 for public recreation. Dated at Blacktown this 18th day of September 2013. KERRY ROBINSON, General Manager, Blacktown City Council, PO Box 63, Blacktown NSW 2148.

SCHEDULE

Lot 1, DP 783759 Lot 7, DP 521959 Lot 7, DP 1167471

[7240]

LIVERPOOL CITY COUNCIL

Roads Act 1993, Section 10

Notice of Dedication of Land as Public Road

NOTICE is hereby given that The Council of the City of Liverpool dedicates the land described in the Schedule below as public road under section 10 of the Roads Act 1993. FAROOQ PORTELLI, General Manager, The Council of the City of Liverpool, Locked Bag 7064, Liverpool BC NSW 1871.

SCHEDULE

All that piece or parcel of land known as Lot 12 in Deposited Plan 1185132 in the City of Prestons, Parish of St Luke, County of Cumberland and as described in Folio Identifier 1/1170977.

LIVERPOOL CITY COUNCIL

Roads Act 1993, Section 10

Notice of Dedication of Land as Public Road

NOTICE is hereby given that The Council of the City of Liverpool dedicates the land described in the Schedule below as public road under section 10 of the Roads Act 1993. FAROOQ PORTELLI, General Manager, The Council of the City of Liverpool, Locked Bag 7064, Liverpool BC NSW 1871.

SCHEDULE

All that piece or parcel of land known as Lot 1 in Deposited Plan 1186495 in the City of Holsworthy, Parish of Holsworthy, County of Cumberland and as described in Folio Identifier 1/1186495. [7242]

SHOALHAVEN CITY COUNCIL

Roads Act 1993, Section 10

Dedication of Land as Public Road

NOTICE is hereby given that the Council of the City of Shoalhaven at its meeting of 21 May 2012, Minute 12.565, resolved to acquire land for a public road. The land as described in the Schedule below has now been acquired and is hereby dedicated as Council public road pursuant to section 10 of the Roads Act 1993. R. D. PIGG, General Manager, Shoalhaven City Council, Bridge Road, Nowra NSW 2541. File 35338E.

SCHEDULE

Lots 1, 2, 5 and 7 inclusive in Deposited Plan 111606, Parish of Wandrawandian, County of St Vincent. [7243]

SHOALHAVEN CITY COUNCIL

Roads Act 1993, Section 10

Dedication of Land as Public Road

NOTICE is hereby given that the Council of the City of Shoalhaven at its meeting of 20 December 2011, Minute 11.1366, resolved to acquire land for a public road. The land as described in the Schedule below has now been acquired and is hereby dedicated as Council public road pursuant to section 10 of the Roads Act 1993. R. D. PIGG, General Manager, Shoalhaven City Council, Bridge Road, Nowra NSW 2541. File 35780E.

SCHEDULE

Lots 1, 2, 3, 4, 5, 6, 7, 8, 9, 10, 11, 12, 13, 14, 15, 16, 17, 18, 19, 20, 21 and 22 inclusive in Deposited Plan 1182165, Parish of Currambene, County of St Vincent. [7244]

TENTERFIELD SHIRE COUNCIL

Roads Act 1993, Section 162

Road Re-Naming

NOTICE is hereby given that Tenterfield Shire Council, in accordance with section 162 of the Roads Act 1993, has named the following road located within Tenterfield Shire:

Location

New Road Name

Between New England Highway west to Council's boundary.

Bruxner Way.

LOTTA JACKSON, General Manager, Tenterfield Shire Council, PO Box 214, Tenterfield NSW 2372. [7245]

WAGGA WAGGA CITY COUNCIL

Roads Act 1993


Notice of Dedication of Land as Public Road at North Wagga Wagga in the Wagga Wagga City Council area

WAGGA WAGGA CITY COUNCIL, by its General Manager, dedicates the land described in the schedule below as public road under section 16 of the Roads Act 1993. PHIL PINYON, General Manager, Wagga Wagga City Council, PO Box 20, Wagga Wagga NSW 2650.

All that piece or parcel of land situated in the Wagga Wagga City Council Area, Parish of North Wagga, County of Clarendon shown as a laneway measuring 2145 metres long by 20.115 metres wide in the diagram hereunder.

Description of Land and Title Particulars

Deed book 162, No. 240, off George Street, North Wagga Wagga.



[7246]

WOOLLAHRA MUNICIPAL COUNCIL

Notification of Dedication as a Public Road

ON 17 June 2013, Woollahra Municipal Council resolved to dedicate the land as a public road in accordance with section 16 of the Roads Act 1993. Dated: 15 October 2013. GARY LEONARD JAMES, General Manager, Woollahra Municipal Council, PO Box 61, Double Bay NSW 1360.

Descriptions

Part of the residue land comprised in Conveyance Book 257 No. 945 comprising Wingadal Place, Point Piper, Parish of Alexandria and County of Cumberland.

Note: On dedication, title for the land will remain vested in Woollahra Municipal Council as public road. [7247]

WYONG SHIRE COUNCIL

Naming of Roads in Subdivisions

NOTICE is hereby given that in accordance with Part 162.1 of the Roads Act 1993, as amended, Council has named the road shown hereunder:

Location Name
Lot 1532, DP 1159478 Koda Lane

25 Oakwood Street, Wadalba

No objections to the proposed name were received within the prescribed period of time. M. WHITTAKER, General Manager, Council Chambers, PO Box 20, Wyong NSW 2259.

WYONG SHIRE COUNCIL

Erratum

Correction Notice under Section 162 of the Roads Act 1993

A notice published in the *New South Wales Government Gazette* No. 35, dated 8 April 2011, Folio 5805, the naming of the road was in error and is corrected as follows:

Location Correct Name
Section of Riveroak Drive, Mardi Freshwater Road
[7249]

COMPANY NOTICES

NOTICE of voluntary liquidation under section 491 (2) of the Corporations Act 2001. – LLOIS PTY LTD (in liquidation), ACN 000 905 797. – Notice is hereby given that a meeting of shareholders of Llois Pty Ltd duly convened and held on 10 October 2013, it was resolved that the company be wound up voluntarily as a Members Voluntary Liquidation and that the assets of the company may be distributed in whole or in part to the members in specie should the liquidator so desire and by ordinary resolution that Roger James Poignand be appointed liquidator. Dated 17 October 2013. ROGER JAMES POIGNAND, Liquidator, c.o. Chapple & Company Pty Ltd, 8 Cherry Place, Castle Cove NSW 2069, tel.: (02) 9882 2808.

BLAYNEY SHIRE COUNCIL

Local Government Act 1993, Section 713

Sale of Land for Overdue Rates

NOTICE is hereby given to the persons named hereunder that the Blayney Shire Council has resolved, in pursuance of section 713 of the Local Government Act 1993, to sell the land described hereunder, of which the persons named appear to be the owners or in which they appear to have an interest and on which the rates in each case, as at 31 August 2013, are due.

Assess. Number	Owner or persons having an interest in the land	Description of Land	Amount of Rates (including extra charges) overdue for more than 5 years	Amount of all other Rates (including extra charges) due and in arrears	Total
(a)		(b)	(c) \$	(d) \$	(e) \$
A341113	HOOD, William	Lot 10, DP 112647, 888 Moorilda Road, Moorilda	992.48	1,720.05	2,712.53
A337245	MURPHY, William Patrick	Lot 4, Sec 21, DP 758062, 3 Turner Street, Barry	1,470.04	2,699.49	4,169.53
A343898	THOMSON, Hector Colin and THOMSON, Jean Kathie	Lot 1, DP 1123120, Steel Street, Mandurama	52.11	934.72	986.83
A343945	SAUNDERS, Matthew	Lot 4, DP 900114, Nyes Gate Road, Millthorpe	46.31	831.96	878.27
A344006	AKEHURST, Deborah Margaret and AKEHURST, Christopher John	Lot 8, DP 525642, 3145 Mid Western Highway, Blayney	46.33	740.13	786.46
A323107	GIBBINGS, Jane Lovell	Lot 1, DP 798289, 17 Campbell Street, Newbridge	3,594.22	3,323.90	6,918.12
A323181	GIBBINGS, Jane Lovell	Lot 3, DP 798289, 2 Curtain Street, Newbridge	4,130.10	1,955.98	6,086.08
A322876	O'BRIEN, Clara Johanna and SMITH, Kathleen Grace	Lot B, DP 379260, 1a Bourke Street, Newbridge	7,055.36	1,666.39	8,721.75
A323490	TOOMEY, Eugene James and TOOMEY, Mary	Lot E, DP 383876, 24 Trunkey Road, Newbridge	3,512.79	3,073.63	6,586.42
A323115	MADDEN, Paul Wayne	Lot 6, DP 798289, 15 Campbell Street, Newbridge	558.91	1,809.03	2,367.94
A335471	OFFICIAL TRUSTEE OF BANKRUPTCY (GORDON, Hugh Charles)	Lot 3, DP 7159; Lots 1/5, DP132088; Lots125/128, 134, 140/141, DP750398; Lot 1, DP 999206, Lots 131/133, DP 1080934, 945 Village Road, Blayney	23,727.10	34,161.34	57,888.44

In default of payment to Council of the amount stated in Column (e) above and any other rates (including extra charges) becoming due and payable after the publication of this notice, or any arrangements satisfactory to Council for payment of all such rates being entered into by the rateable person, before the time fixed for sale, the said land will be offered for sale by public auction at Blayney Shire Community Centre, Blayney by Council's auctioneer, Ray White Emms Mooney of 28 Adelaide Street, Blayney on Friday, 14 February 2014, commencing at 10am. GLENN WILCOX, General Manager, Blayney Shire Council, PO Box 62, Blayney NSW 2799. [7251]

CONARGO SHIRE COUNCIL

Local Government Act 1993

Sale of Land for Overdue Rates

NOTICE is hereby given to the persons named hereunder that the Council of Conargo has resolved in pursuance of section 713 of the Local Government Act 1993, to sell the land described hereunder of which the persons named appear to be the owners or in which they appear to have an interest and on which the amount of rates stated in each case, as at 22 October 2013.

Owner or person having interest in the land	Description of Land	Amount of rates (including charges) overdue for more than five years	Interest accrued on amount in columns (c) and (e)	Amount of all other rates (including charges) due and in arrears	Total
(a)	(b)	(c)	(d)	(e)	(g)
Donald G. McKenzie	Lot 5, Sec 11, DP 759045, Parish of Wangonilla (Brodribb Street, Wanganella)	\$275.00	\$570.58	\$1,930.00	\$2,775.58
John R. and Melissa A. Morris and Mitiamo Pastoral Company Pty Ltd	Lot B, DP 384489, Parish of Narrama (Riverina Highway, Blighty)	\$71.00	\$387.98	\$1,787.00	\$2,245.98
Ian W. Thomson	Lot 55, DP 756305, Parish of Narrama (Campbells Road, Mayrung)	\$0.00	\$342.40	\$1,390.93	\$1,733.33
J. C. Alford	Lot 7, Sec 18, DP 758293	\$525.00	\$733.34	\$1,930.00	\$3,188.34
J. Graham	Lot 5, Sec 15, DP 758293	\$525.00	\$733.34	\$1,930.00	\$3,188.34
W. Henry	Lot 3, Sec 19, DP 758293	\$525.00	\$733.34	\$1,930.00	\$3,188.34
E. G. Kettle	Lot 4, Sec 15, DP 758293	\$525.00	\$733.34	\$1,930.00	\$3,188.34
W. E. King	Lot 6, Sec 19, DP 758293	\$525.00	\$733.34	\$1,930.00	\$3,188.34
E. Lawton	Lot 2, Sec 15, DP 759006	\$525.00	\$733.34	\$1,930.00	\$3,188.34
S. McMeckany	Lot 8, Sec 14, DP 758293	\$525.00	\$733.34	\$1,930.00	\$3,188.34
A. Murphy	Lot 4, Sec 18, DP 758293	\$525.00	\$733.34	\$1,930.00	\$3,188.34
F. R. Murphy	Lot 8, Sec 15, DP 458293	\$525.00	\$733.34	\$1,930.00	\$3,188.34
G E Nichols	Lot 2 Sec 19 DP 458293	\$525.00	\$733.34	\$1,930.00	\$3,188.34
J. Quarterman	Lot 8, Sec 19, DP 758293	\$525.00	\$733.34	\$1,930.00	\$3,188.34
C. W. Raleigh	Lot 3, Sec 15, DP 758293	\$525.00	\$733.34	\$1,930.00	\$3,188.34
J. R. Leigh	Lot 2, Sec 15, DP 758293	\$525.00	\$733.34	\$1,930.00	\$3,188.34
J. Raleigh	Lot 1, Sec 15, DP 758293	\$525.00	\$733.34	\$1,930.00	\$3,188.34
W. T. Raleigh	Lot 7, Sec 14, DP 758293	\$525.00	\$733.34	\$1,930.00	\$3,188.34
J. Graham	Lot 5, Sec 15, DP 758293	\$525.00	\$733.34	\$1,930.00	\$3,188.34
A. Smith	Lot 4, Sec 19, DP 758293	\$525.00	\$733.34	\$1,930.00	\$3,188.34
W. Thomson	Lot 10, Sec 19, DP 758293	\$525.00	\$733.34	\$1,930.00	\$3,188.34
W. K. Thomson	Lot 9, Sec 19, DP 758293	\$525.00	\$733.34	\$1,930.00	\$3,188.34
J. White	Lot 5, Sec 18, DP 758293	\$525.00	\$733.34	\$1,930.00	\$3,188.34
A. Woodfull	Lot 1, Sec 19, DP 758293	\$525.00	\$733.34	\$1,930.00	\$3,188.34

Owner or person having interest in the land	Description of Land	Amount of rates (including charges) overdue for more than five years	Interest accrued on amount in columns (c) and (e)	Amount of all other rates (including charges) due and in arrears	Total
(a)	(b)	(c)	(d)	(e)	(g)
Unknown	Lot 1, DP 933893	\$525.00	\$733.34	\$1,930.00	\$3,188.34
R. P. Clancy	Pt Lot 6, Sec 23, DP 759045	\$525.00	\$733.34	\$1,930.00	\$3,188.34
Unknown	Lot 2, Sec 9, DP 759045	\$525.00	\$733.34	\$1,930.00	\$3,188.34
E. S. Drury and T. W. A. Devonald	Lot 6, Sec 21, DP 759060	\$525.00	\$733.34	\$1,930.00	\$3,188.34
Unknown	Lot 3, Sec 9, DP 759045	\$525.00	\$733.34	\$1,930.00	\$3,188.34
C. N. Gilbert	Pt Lot 4, Sec 23, DP 759045	\$525.00	\$733.34	\$1,930.00	\$3,188.34
A. L. Gilbert	Lot 3, Sec 23, DP 759045	\$525.00	\$733.34	\$1,930.00	\$3,188.34
W. Humphrey	Lots 9,10, Sec 10, DP 758138	\$525.00	\$733.34	\$1,930.00	\$3,188.34
F. C. Klemm	Lot 6, Sec 25, DP 758060	\$525.00	\$733.34	\$1,930.00	\$3,188.34
G. E. Lee	Lot 8, Sec 10, DP 758138	\$525.00	\$733.34	\$1,930.00	\$3,188.34
Unknown	Lots 9, 10, Sec 1, DP 758138	\$525.00	\$733.34	\$1,930.00	\$3,188.34
Unknown	Lots 9, 10, Sec 8, DP 758138	\$525.00	\$733.34	\$1,930.00	\$3,188.34
Unknown	Lots 6, 7, Sec 6, DP 758138	\$525.00	\$733.34	\$1,930.00	\$3,188.34
Unknown	Lots 1, 5, Sec 6, DP 758138	\$525.00	\$733.34	\$1,930.00	\$3,188.34
Unknown	Lot 8, Sec 6, DP 758138	\$525.00	\$733.34	\$1,930.00	\$3,188.34
R. Murchison and S. McCulloch	Lot 5, DP 1120364	\$525.00	\$733.34	\$1,930.00	\$3,188.34
W. Goudge and R. Sibley	Lot 5, Sec 25, DP 758060	\$525.00	\$733.34	\$1,930.00	\$3,188.34
C. Smith	Lot 28, DP 756346	\$525.00	\$733.34	\$1,930.00	\$3,188.34
G. Thomson	Lots 1, 10, Sec 25, DP 758060	\$525.00	\$733.34	\$1,930.00	\$3,188.34
F. T. Tritchler	Pt Lot 5, Sec 23, DP 759045	\$525.00	\$733.34	\$1,930.00	\$3,188.34
S. McMeckany	Lots 3, 8, Sec 18, DP 758293	\$275.00	\$570.58	\$1,930.00	\$2,775.58

In default of payment to the Council of the amount stated in column (g) above and any other rates (including extra charges) becoming due and payable after publication of this notice, or an arrangement satisfactory to the Council for payment of all such rates being entered into by the rateable person, before the time fixed for the sale, the said land will be offered separately for sale by public auction at the Council Chambers, Pretty Pine Recreation Reserve, Pretty Pine NSW 2710 on Friday, 31 January 2014 at 10.00am. BARRY W. BARLOW, General Manager, Conargo Shire Council, 122 End Street, Deniliquin NSW 2710 [7252]

Authorised to be printed TONY DUCKMANTON, Government Printer.

ISSN 0155-6320