

# Government Gazette

OF THE STATE OF

**NEW SOUTH WALES** 

Phone: 9228 3120 Fax: 9372 7422 Email: nswgazette@dpc.nsw.gov.au

# CONTENTS

# 

(Council, Probate, Company Notices, etc)..................... 3877

PRIVATE ADVERTISEMENTS

# **DEADLINES**

# Attention Advertisers . . .

Government Gazette inquiry times are: Monday to Friday: 8.30 am to 4.30 pm

Phone: (02) 9228 3120 Fax: (02) 9372 7422 Email: nswgazette@dpc.nsw.gov.au

# GOVERNMENT GAZETTE DEADLINES

# Close of business every Wednesday

Except when a holiday falls on a Friday, deadlines will be altered as per advice given on this page.

# **Special Supplements**

A Special Supplement or Extraordinary Supplement is a document which has a legal requirement to commence on a certain date and time. Release of Publication is required on the same day. The request for a Supplement is received from the department to the *Government Gazette* by telephone. The copy must be accompanied by a letter or email requesting the Supplement and signed by a Minister or Head of a Department.

**NOTE:** Advance notice of a Special Supplement is essential as early as possible on the day required. On Thursdays early notice is a priority and when possible notice should be given a day prior being the Wednesday.

# **Please Note:**

• Only electronic lodgement of Gazette contributions will be accepted. If you have not received a reply confirming acceptance of your email by the close of business on that day please phone 9228 3120.

# Department of Finance and Services Tenders

# SUPPLIES AND SERVICES FOR THE PUBLIC SERVICE

Information in relation to the Department of Finance and Services proposed, current and awarded tenders is available on:

http://www.tenders.nsw.gov.au

SEE the Government Gazette website at: http://nsw.gov.au/gazette



# Government Gazette

OF THE STATE OF NEW SOUTH WALES

Number 105 Friday, 23 August 2013

Published under authority by the Department of Premier and Cabinet

# LEGISLATION

# Online notification of the making of statutory instruments

Week beginning 12 August 2013

THE following instruments were officially notified on the NSW legislation website (www.legislation.nsw.gov.au) on the dates indicated:

# Regulations and other statutory instruments

Coastal Protection Amendment (Code of Practice) Regulation 2013 (2013-431) — published LW 15 August 2013

Fisheries Management Amendment (Threatened Species Conservation) Order 2013 (2013-432) — published LW 16 August 2013

Government Advertising Amendment (Exemptions) Regulation 2013 (2013-433) — published LW 16 August 2013

Growth Centres (Development Corporations) Amendment (Cooks Cove Growth Centre) Order 2013 (2013-441) — published LW 16 August 2013

Public Sector Employment and Management (Service NSW Division Staff Transfer) Order 2013 (2013-434) — published LW 16 August 2013

Victims Rights and Support Amendment (Transitional Provisions) Regulation 2013 (2013-442) — published LW 16 August 2013

# **Environmental Planning Instruments**

Bellingen Local Environmental Plan 2010 (Amendment No 3) (2013-435) — published LW 16 August 2013 Camden Local Environmental Plan 2010 (Amendment No 26) (2013-436) — published LW 16 August 2013 Dubbo Local Environmental Plan 2011 (Amendment No 2) (2013-437) — published LW 16 August 2013 Maitland Local Environmental Plan 2011 (Amendment No 4) (2013-438) — published LW 16 August 2013 Port Macquarie-Hastings Local Environmental Plan 2011 (Amendment No 23) (2013-439) — published LW 16 August 2013

# **OFFICIAL NOTICES**

# **Appointments**

#### **ABORIGINAL LAND RIGHTS ACT 1983**

**NOTICE** 

I, the Honourable VICTOR DOMINELLO, M.P., Minister for Aboriginal Affairs, with the approval of the New South Wales Aboriginal Land Council (NSWALC), do, by this notice pursuant to section 222 (1) of the Aboriginal Land Rights Act 1983 (the Act) appoint Mr David LOMBE as Administrator to the Gandangara Local Aboriginal Land Council for a period of three (3) calendar months. During the period of his appointment, the Administrator will have all of the functions of the Gandangara Local Aboriginal Land Council excepting those functions specified under sections 52 (2) (g) and 52 (4) (b) of the Aboriginal Land Rights Act 1983 and any other duties as specified by the instrument of appointment. The Administrator's remuneration and expenses are not to exceed \$150 000 excluding GST without the prior approval of NSWALC. The Administrator's remuneration may include fees payable for the services of other personnel within the Administrator's firm who provide services as agents of the Administrator.

Signed and sealed this 20th day of August 2013.

VICTOR DOMINELLO, M.P., Minister for Aboriginal Affairs

GOD SAVE THE QUEEN!

# **Roads and Maritime Services**

# **ROAD TRANSPORT (GENERAL) ACT 2005**

Notice under the Road Transport (Mass, Loading and Access) Regulation 2005

DUBBO CITY COUNCIL, pursuant to Clause 20 of the Road Transport (Mass, Loading and Access) Regulation 2005, hereby amend the Class 2 B-Double Notice 2010, as published in the *New South Wales Government Gazette* No. 108 on 27 August 2010, at pages 4033 to 4284, as set out in the Schedule of this Notice.

MARK RILEY,
General Manager,
Dubbo City Council
(by delegation from the Minister for Roads)

# **SCHEDULE**

#### 1. Citation

This Notice may be cited as the Dubbo City Council B-Double (Amendment) Notice No. 03/2013.

#### 2. Commencement

This Notice takes effect on and from the date of publication in the New South Wales Government Gazette.

# 3. Effect

This Notice remains in force up to and including 1 September 2015, unless it is repealed earlier.

#### 4. Amendment

Delete the following route for the council from the table at Appendix 1.

Туре	Road No.	Road Name	Starting Point	Finishing Point	Conditions
25m.	000.	Mogriguy Road, Brocklehurst, near Dubbo.	Newell Highway, Brocklehurst.	13kms north to the property "Gentle Rise".	Access only between the hours of 9:00am to 3:00pm.

Insert the following route for the council into the table at Appendix 1.

Туре	Road No.	Road Name	Starting Point	Finishing Point	Conditions
25m.	000.	Mogriguy Road, Brocklehurst, near Dubbo.	Newell Highway, Brocklehurst.	13kms north to the property "Gentle Rise".	

# **ROAD TRANSPORT (GENERAL) ACT 2005**

Notice under the Road Transport (Mass, Loading and Access) Regulation 2005

DUBBO CITY COUNCIL pursuant to Clause 20 of the Road Transport (Mass, Loading and Access) Regulation 2005, hereby amend the Class 2 Road Train Notice 2012, as published in the *New South Wales Government Gazette* No. 78 on 27 July 2012, at pages 3490 to 3552, as set out in the Schedule of this Notice.

MARK RILEY, General Manager, Dubbo City Council (by delegation from the Minister for Roads)

#### **SCHEDULE**

#### 1. Citation

This Notice may be cited as the Dubbo City Council Class 2 Road Train (Amendment) Notice No. 04/2013.

# 2. Commencement

This Notice takes effect on and from the date of publication in the New South Wales Government Gazette.

#### 3. Effect

This Notice remains in force up to and including 31 July 2017, unless it is repealed earlier.

#### 4. Amendment

Delete the following routes for the council from the table at Appendix 1 under the heading Part 1 – Approved 36.5 metre Road Train Routes Dubbo City Council.

Туре	Road No.	Road Name	Starting Point	Finishing Point	Conditions
36.5m.					

Insert the following route for the council from the table at Appendix 1 under the heading Part 1 – Approved 36.5 metre Road Train Routes Dubbo City Council.

Туре	Road No.	Road Name	Starting Point	Finishing Point	Conditions
36.5m.	000.	Moon Close, Dubbo.	Jannali Road.	To its conclusion and return.	

# ROAD TRANSPORT (VEHICLE AND DRIVER MANAGEMENT) ACT 2005

Notice under Clause 20 the Road Transport (Mass, Loading and Access) Regulation 2005

SINGLETON COUNCIL, pursuant to Clause 20 of the Road Transport (Vehicle and Driver Management) Act 2005, hereby amend the Class 2 B-Double Notice 2010, as published in the *New South Wales Government Gazette* No. 108 on 27 August 2010, at pages 4033 to 4284, as set out in the Schedule of this notice.

Dated: 14th August 2013.

L. HYAN	Л
General Manage	er
Singleton Counc	Σi
(by delegation from the Minister for Road	S

# **SCHEDULE**

#### 1. Citation

This Notice may be cited as Singleton Council Class 2 B-Double Route Notice No. 3/2013.

#### 2. Commencement

This Notice takes effect on the date of gazettal.

# 3. Effect

This Notice remains in force until 1 September 2015, unless it is amended or repealed earlier.

# 4. Amendment

Delete the following route from the Table at Appendix 1 under the heading Singleton Council.

Туре	Road Name	Starting Point	Finishing Point	Conditions
25.	Hebden Road, Ravensworth.	New England Highway (HW9).	Mount Owen coal mine.	No left turn from New England Highway into Hebden Road.

Insert the following route into the table at Appendix 1 under the heading Singleton Council.

Туре	Road Name	Starting Point	Finishing Point	Conditions
25.	Hebden Road, Ravensworth.	New England Highway (HW9).	Mount Owen coal mine.	

# ROAD TRANSPORT (VEHICLE AND DRIVER MANAGEMENT) ACT 2005

Notice under Clause 20 the Road Transport (Mass, Loading and Access) Regulation 2005

SINGLETON COUNCIL, pursuant to Clause 20 of the Road Transport (Vehicle and Driver Management) Act 2005, hereby amend the Class 2 B-Double Notice 2010, as published in the *New South Wales Government Gazette* No. 108 on 27 August 2010, at pages 4033 to 4284, as set out in the Schedule of this notice.

Dated: 14th August 2013.

L. HYAM, General Manager, Singleton Council (by delegation from the Minister for Roads)

# **SCHEDULE**

#### 1. Citation

This Notice may be cited as Singleton Council Class 2 B-Double Route Notice No. 2/2013.

#### 2. Commencement

This Notice takes effect on the date of gazettal.

# 3. Effect

This Notice remains in force until 1 September 2015, unless it is amended or repealed earlier.

# 4. Amendment

Delete the following route from the Table at Appendix 1 under the heading Singleton Council.

Туре	Road Name	Starting Point	Finishing Point	Conditions
25.	Rixs Creek Lane, Rixs Creek.	New England Highway (HW9).	Entry to Lot 253, DP 752455 (Rixs Creek Mine).	No right turn from Rixs Creek Lane into the New England Highway.

Insert the following route into the table at Appendix 1 under the heading Singleton Council.

Туре	Road Name	Starting Point	Finishing Point	Conditions
25.	Rixs Creek Lane, Rixs Creek.	New England Highway (HW9).	Entry to Lot 253, DP 752455 (Rixs Creek Mine).	

# **ROADS ACT 1993**

# LAND ACQUISITION (JUST TERMS COMPENSATION) ACT 1991

Notice of Compulsory Acquisition of Land at Moruya in the Eurobodalla Shire Council area

Roads and Maritime Services by its delegate declares, with the approval of Her Excellency the Governor, that the land described in the schedule below is acquired by compulsory process under the provisions of the Land Acquisition (Just Terms Compensation) Act 1991 for the purposes of the Roads Act 1993.

T D Craig Manager, Compulsory Acquisition & Road Dedication Roads and Maritime Services

# **SCHEDULE**

ALL that piece or parcel of Crown land situated in the Eurobodalla Shire Council area, Parish of Tomaga and County of St Vincent, shown as Lot 13 Deposited Plan 1184129, being part of the land in Certificate of Title 7313/1146721.

(RMS Papers: SF2013/36181; RO SF2012/22936)

# Department of Trade and Investment, Regional Infrastructure and Services

#### **EXPLOSIVES ACT 2003**

Appointment of Inspector under Section 25

I, MARK I. PATERSON, A.O., Director General, Department of Trade and Investment, Regional Infrastructure and Services, being the regulatory authority for coal workplaces and mining workplaces pursuant to Clause 6 of the Explosives Regulation 2005 and to section 25 of the Explosives Act 2003 ('the Act'), hereby appoint Cherie BUNT as an inspector in relation to coal workplaces and mining workplaces.

Dated this 18th day of August 2013.

MARK I. PATERSON, A.O., Director General, Department of Trade and Investment, Regional Infrastructure and Services

#### **EXPLOSIVES ACT 2003**

Appointment of Inspector under Section 25

I, MARK I. PATERSON, A.O., Director General, Department of Trade and Investment, Regional Infrastructure and Services, being the regulatory authority for coal workplaces and mining workplaces pursuant to Clause 6 of the Explosives Regulation 2005 and to section 25 of the Explosives Act 2003 ('the Act'), hereby appoint Michael John CUNNION as an inspector in relation to coal workplaces and mining workplaces.

Dated this 18th day of August 2013.

MARK I. PATERSON, A.O.,
Director General,
Department of Trade and Investment, Regional
Infrastructure and Services

# MINERAL RESOURCES

NOTICE is given that the following applications have been received:

#### EXPLORATION LICENCE APPLICATION

(T13-1127)

No. 4865, COBAR OPERATIONS PTY LTD (ACN 103 555 853), area of 11 units, for Group 1, dated 13 August 2013. (Cobar Mining Division).

# MINING LEASE APPLICATION

(T13-1601)

No. 458, MOOLARBEN COAL MINES PTY LIMITED (ACN 108 601 672), KORES AUSTRALIA MOOLARBEN COAL PTY LIMITED (ACN 129 132 501) and SOJITZ MOOLARBEN RESOURCES PTY LTD (ACN 126 287 027), area of about 1.845 hectares, to mine for coal, dated 13 August 2013. (Orange Mining Division).

The Hon. CHRIS HARTCHER, M.P., Minister for Resources and Energy NOTICE is given that the following applications have been granted:

# EXPLORATION LICENCE APPLICATIONS

(T12-1278)

No. 4718, now Exploration Licence No. 8144, NSW EXPLORATION PTY LTD (ACN 161 344 672), Counties of Forbes and Monteagle, Map Sheet (8530, 8630), area of 25 units, for Group 1, dated 31 July 2013, for a term until 31 July 2016.

(T13-1004)

No. 4745, now Exploration Licence No. 8142, SANDFIRE RESOURCES NL (ACN 105 154 185), County of Ashburnham, Map Sheet (8631), area of 7 units, for Group 1, dated 23 July 2013, for a term until 23 July 2015.

(T13-1043)

No. 4783, now Exploration Licence No. 8147, PMR5 PTY LTD (ACN 158 330 379), Counties of Clive and Drake, Map Sheet (9339, 9340, 9439), area of 99 units, for Group 1, dated 7 August 2013, for a term until 7 August 2016.

(T13-1045)

No. 4785, now Exploration Licence No. 8146, PMR5 PTY LTD (ACN 158 330 379), Counties of Clive and Drake, Map Sheet (9339, 9439), area of 84 units, for Group 1, dated 7 August 2013, for a term until 7 August 2016.

(T13-1047)

No. 4787, now Exploration Licence No. 8145, PMR3 PTY LTD (ACN 157 845 620), County of Yancowinna, Map Sheet (7134), area of 100 units, for Group 1, dated 7 August 2013, for a term until 7 August 2015.

(T13-1078)

No. 4818, now Exploration Licence No. 8148, CHALLENGER MINES PTY LTD (ACN 090 166 528), County of Harden, Map Sheet (8528), area of 4 units, for Group 1, dated 14 August 2013, for a term until 14 August 2016.

The Hon. CHRIS HARTCHER, M.P., Minister for Resources and Energy

NOTICE is given that the following application has been refused:

# **EXPLORATION LICENCE APPLICATIONS**

(T13-1059)

No. 4799, ENDEAVOUR MINERALS PTY LTD (ACN 063 725 708), County of Goulburn, County of Selwyn and County of Wynyard, Map Sheet (8426). Withdrawal took effect on 13 August 2013.

The Hon. CHRIS HARTCHER, M.P., Minister for Resources and Energy NOTICE is given that the following applications for renewal have been received:

#### (08-6186)

Authorisation No. 173, ANGLO COAL (DRAYTON MANAGEMENT) PTY LIMITED (ACN 002 028 257), area of 129 hectares. Application for renewal received 20 August 2013.

#### (10-6036)

Exploration Licence No. 6463, BC EXPLORATION PTY LTD (ACN 144 885 165), area of 28 units. Application for renewal received 16 August 2013.

#### (06-0242)

Exploration Licence No. 6874, BC EXPLORATION PTY LTD (ACN 144 885 165), area of 8 units. Application for renewal received 16 August 2013.

# (T09-0065)

Exploration Licence No. 7388, CENTREX METALS LIMITED (ACN 096 298 752), area of 81 units. Application for renewal received 19 August 2013.

# (09-0047)

Exploration Licence No. 7389, GOLDEN CROSS OPERATIONS PTY. LTD. (ACN 050 212 827), area of 5 units. Application for renewal received 15 August 2013.

#### (T99-0649)

Mining Lease No. 881 (Act 1973), David Colin RYNNE and Joan Doris RYNNE, area of 17.4 hectares. Application for renewal received 12 August 2013.

The Hon. CHRIS HARTCHER, M.P., Minister for Resources and Energy

#### RENEWAL OF CERTAIN AUTHORITIES

NOTICE is given that the following authorities have been renewed:

# (T01-0196)

Exploration Licence No. 5915, GOLDEN CROSS OPERATIONS PTY. LTD. (ACN 050 212 827), Counties of Bland and Gipps, Map Sheet (8329, 8330), area of 30 units, for a further term until 9 January 2014. Renewal effective on and from 31 July 2013.

# (08-6706)

Exploration Licence No. 5977, CONRAD SILVER MINES PTY LTD (ACN 106 967 506), Counties of Hardinge and Murchison, Map Sheet (9137, 9138), area of 32 units, for a further term until 26 August 2015. Renewal effective on and from 15 August 2013.

# (13-0459)

Exploration Licence No. 6376, FORGE RESOURCES LTD (ACN 139 886 187), County of Beresford, Map Sheet (8725, 8726), area of 24 units, for a further term until 9 February 2015. Renewal effective on and from 7 August 2013.

#### (11-3323)

Exploration Licence No. 6404, TECK AUSTRALIA PTY LTD (ACN 091 271 911), Counties of Farnell and Yancowinna, Map Sheet (7134), area of 99 units, for a further term until 19 April 2015. Renewal effective on and from 15 August 2013.

# (06-4088)

Exploration Licence No. 6699, STANNUM PTY LTD (ACN 121771695), Counties of Blaxland and Cunningham, Map Sheet (8132, 8232), area of 21 units, for a further term until 9 January 2015. Renewal effective on and from 6 August 2013.

#### (06-4068)

Exploration Licence No. 6739, ISOKIND PTY LIMITED (ACN 081 732 498), County of Flinders, Map Sheet (8234), area of 15 units, for a further term until 26 March 2015. Renewal effective on and from 6 August 2013.

#### (13-1623)

Exploration Licence No. 6767, ISABELLA MINERALS PTY LTD (ACN 125 035 841), County of Georgiana, Map Sheet (8729), area of 6 units, for a further term until 1 May 2015. Renewal effective on and from 14 August 2013.

#### (07-0556)

Exploration Licence No. 6861, COALWORKS LIMITED (ACN 114 702 831), County of Urana, Map Sheet (8126, 8127), area of 5480 hectares, for a further term until 28 August 2015. Renewal effective on and from 5 August 2013.

#### (T08-0067)

Exploration Licence No. 7208, CARPENTARIA EXPLORATION LIMITED (ACN 095 117 981), County of Menindee, Map Sheet (7132, 7133), area of 100 units, for a further term until 22 September 2015. Renewal effective on and from 13 August 2013.

#### (T09-0023)

Exploration Licence No. 7334, METAL MINE FINDERS PTY LTD (ACN 125 940 945), Counties of Buccleuch, Harden and Wynyard, Map Sheet (8527), area of 29 units, for a further term until 24 April 2015. Renewal effective on and from 12 August 2013.

# (T09-0033)

Exploration Licence No. 7357, ABX2 PTY LTD (ACN 139 791 478), Counties of Argyle and Georgiana, Map Sheet (8829), area of 82 units, for a further term until 1 July 2016. Renewal effective on and from 12 August 2013.

#### (T10-0082)

Exploration Licence No. 7655, CARPENTARIA EXPLORATION LIMITED (ACN 095 117 981), County of Farnell, Map Sheet (7136), area of 24 units, for a further term until 6 December 2015. Renewal effective on and from 13 August 2013.

# (T10-0302)

Exploration Licence No. 7656, CARPENTARIA EXPLORATION LIMITED (ACN 095 117 981), County of Farnell, Map Sheet (7135), area of 19 units, for a further term until 6 December 2015. Renewal effective on and from 13 August 2013.

#### (T10-0303)

Exploration Licence No. 7657, CARPENTARIA EXPLORATION LIMITED (ACN 095 117 981), County of Farnell, Map Sheet (7136), area of 34 units, for a further term until 6 December 2015. Renewal effective on and from 13 August 2013.

# (T10-0205)

Exploration Licence No. 7681, ABX2 PTY LTD (ACN 139 791 478), Counties of Argyle, Georgiana and King, Map Sheet (8728, 8729, 8828, 8829), area of 100 units, for a further term until 11 January 2016. Renewal effective on and from 16 August 2013.

#### (T10-0158)

Exploration Licence No. 7684, WEST CAPE RESOURCES PTY LTD (ACN 134 113 170), County of Farnell, Map Sheet (7135), area of 50 units, for a further term until 19 January 2015. Renewal effective on and from 15 August 2013.

#### (T10-0200)

Exploration Licence No. 7714, P.G.M. MANAGEMENT PTY. LTD. (ACN 004 933 055), County of Robinson, Map Sheet (7935), area of 8 units, for a further term until 23 February 2015. Renewal effective on and from 6 August 2013.

#### (T10-0179)

Exploration Licence No. 7717, DRL (GUNDAGAI) PTY LIMITED (ACN 147 939 599), Counties of Clarendon and Harden, Map Sheet (8527, 8528), area of 17 units, for a further term until 4 March 2015. Renewal effective on and from 7 August 2013.

# (T10-0187)

Exploration Licence No. 7718, DRL (ADELONG) PTY LIMITED (ACN 147 939 491), County of Wynyard, Map Sheet (8527), area of 14 units, for a further term until 4 March 2015. Renewal effective on and from 13 August 2013.

#### (T10-0291)

Exploration Licence No. 7731, Jamie GOUGH, Counties of Selwyn and Wynyard, Map Sheet (8426, 8525, 8526), area of 43 units, for a further term until 6 May 2015. Renewal effective on and from 12 August 2013.

# (T10-0305)

Exploration Licence No. 7741, CARPENTARIA EXPLORATION LIMITED (ACN 095 117 981), County of Farnell, Map Sheet (7136), area of 13 units, for a further term until 16 May 2016. Renewal effective on and from 13 August 2013.

#### (T01-0455)

Mining Purposes Lease No. 100 (Act 1973), EARTHMOVING & DEMOLITION SERVICES PTY LTD (ACN 079 521 494), Parish of Wallangulla, County of Finch, Map Sheet (8439-2-S), area of 4.62 hectares, for a further term until 21 June 2016. Renewal effective on and from 6 August 2013.

#### (T02-0119)

Mining Purposes Lease No. 319 (Act 1973), Timothy Ian ELLIS, Parish of Blackwood, County of Finch, Map Sheet (8438-4-S), area of 2.98 hectares, for a further term until 7 December 2017. Renewal effective on and from 6 August 2013.

# (T89-1297)

Mining Purposes Lease No. 347 (Act 1973), Mietek Leon KUCZYNSKI, Parish of Mebea, County of Finch, Map Sheet (8439-2-S), area of 2.12 hectares, for a further term until 9 February 2016. Renewal effective on and from 6 August 2013.

The Hon. CHRIS HARTCHER, M.P., Minister for Resources and Energy

# REFUSAL OF APPLICATION FOR RENEWAL

NOTICE is given that the application for renewal in respect of the following authority has been refused:

#### (T08-0086)

Exploration Licence No. 7235, ALKANE RESOURCES LTD (ACN 000 689 216), County of Wellington, Map Sheet (8731), area of 5 units. The authority ceased to have effect on 14 August 2013.

The Hon. CHRIS HARTCHER, M.P., Minister for Resources and Energy

#### REFUSAL OF APPLICATION

NOTICE is given that the application in respect of the following authority has been refused:

(T12-1605)

Petroleum Special Prospecting Authority Application No. 58, lodged by NEW SOUTH WALES ABORIGINAL LAND COUNCIL (ACN 726 507 500), over 6 blocks in the (Sydney Mining Division). Refusal took effect on 24 September 2012.

The Hon. CHRIS HARTCHER, M.P., Minister for Resources and Energy

# WITHDRAWAL OF APPLICATIONS FOR RENEWAL

NOTICE is given that the applications for renewal in respect of the following authorities have been withdrawn:

(12-1747)

Mineral Lease No. 6309 (Act 1906), HANSON CONSTRUCTION MATERIALS PTY LTD (ACN 009 679 734), Parish of Narara, County of Northumberland, Map Sheet (9131-2-S), area of 11.08 hectares. The authority ceased to have effect on 11 June 2013.

The Hon. CHRIS HARTCHER, M.P., Minister for Resources and Energy

NOTICE is given that the following applications have been received:

# REQUEST FOR CANCELLATION OF AUTHORITIES

(06/0248)

Exploration Licence No. 6664, THOMSON RESOURCES LTD (ACN 138 358 728), County of Fitzgerald, Map Sheets (7536, 7537) area of 20 units. Application for Cancellation was received on 16 August 2013.

# (06-7061)

Exploration Licence No. 6870, RAPTOR MINERALS LIMITED (ACN 101 168 343), Counties of Killara and Landsborough, Map Sheet (7736), area of 3 units. Application for Cancellation was received on 26 July 2013

#### (12-701)

Exploration Licence No. 6969, RAPTOR MINERALS LIMITED (ACN 101 168 343), County of Killara, Map Sheet (7736), area of 4 units. Application for Cancellation was received on 26 July 2013.

(T07-0513)

Exploration Licence No. 7131, MINCOR COPPER PTY LTD (ACN 120 024 777), County of Flinders and Kennedy, Map Sheet (8333), area of 21 units. Application for Cancellation was received on 16th August 2013.

(T09-0190)

Exploration Licence No. 7556, BLIGH RESOURCES LIMITED (ACN 130 964 162), County of Forbes and Monteagle, Map Sheet (8530), area of 72 units. Application for Cancellation was received on 19th August 2013.

The Hon. CHRIS HARTCHER, M.P., Minister for Resources and Energy

# CANCELLATION OF AUTHORITIES AT REQUEST OF HOLDERS

NOTICE is given that the following authorities have been cancelled:

(06-7061)

Exploration Licence No. 6870, RAPTOR MINERALS LIMITED (ACN 101 168 343), County of Killara and County of Landsborough, Map Sheet (7736), area of 3 units. Cancellation took effect on 16 August 2013.

(12-0701)

Exploration Licence No. 6969, RAPTOR MINERALS LIMITED (ACN 101 168 343), County of Killara, Map Sheet (7736), area of 4 units. Cancellation took effect on 16 August 2013.

The Hon. CHRIS HARTCHER, M.P., Minister for Resources and Energy

# TRANSFER

(T09-0127)

Exploration Licence No. 7403, formerly held by WEDDARLA PTY LTD (ACN 002 086 964) has been transferred to PEEL MINING LIMITED (ACN 119 343 734). The transfer was registered on 6 August 2013.

The Hon. CHRIS HARTCHER, M.P., Minister for Resources and Energy

# **PRIMARY INDUSTRIES**

#### AGRICULTURAL INDUSTRY SERVICES ACT 1998

# **DECLARATION**

I, the Honourable KATRINA HODGKINSON, M.P., Minister for Primary Industries of the State of New South Wales, in pursuance of the Agricultural Industry Services Act 1998 hereby dissolve the Committee known as Riverina Citrus.

Signed and sealed at Sydney this 19th day of August 2013.

KATRINA HODGKINSON, M.P., Minister for Primary Industries

# PLANT DISEASES ACT 1924

Delegation by the Minister

- I, KATRINA ANN HODGKINSON, M.P., Minister for Primary Industries, pursuant to section 3A of the Plant Diseases Act 1924 ("the Act"), hereby:
- 1. revoke the instrument of delegation published in *NSW Government Gazette* No. 28 on 16 March 2012 at page 708, and any instrument of delegation revived as a result of this revocation; and
- 2. delegate the functions conferred or imposed on the Minister under the section of the Act specified in Column 1 of the Schedule to the person who from time to time holds, occupies or performs the duties of:
  - (a) the Director General, Department of Trade and Investment, Regional Infrastructure and Services; and
  - (b) the position in the Department of Primary Industries (being an office of the Department of Trade and Investment, Regional Infrastructure and Services) described opposite in Column 2 of the Schedule.

#### **SCHEDULE**

Column 1 Section number	Column 2 Position
4	Director General, Department of Primary Industries Executive Director, Biosecurity NSW Director, Plant Biosecurity
5	Director General, Department of Primary Industries Executive Director, Biosecurity NSW
5A	Director General, Department of Primary Industries Executive Director, Biosecurity NSW
6	Director General, Department of Primary Industries Executive Director, Biosecurity NSW Director, Plant Biosecurity

Column 1 Section number	Column 2 Position
8	Director General, Department of Primary Industries Executive Director, Biosecurity NSW Director, Plant Biosecurity
16	Director General, Department of Primary Industries
24A	Director General, Department of Primary Industries
28A	Director General, Department of Primary Industries Executive Director, Biosecurity NSW
28B	Director General, Department of Primary Industries Executive Director, Biosecurity NSW

Dated this 14th day of February 2013.

KATRINA ANN HODGKINSON, M.P., Minister for Primary Industries

#### STOCK DISEASES ACT 1923

Authorisation of Inspector to Issue Penalty Notices

I, ANDREW COLIN SANGER, Director, Biosecurity Compliance, with the delegated authority of the Director General of the Department of Trade and Investment, Regional Infrastructure and Services pursuant to section 22C of the Stock Diseases Act 1923 ("the Act") and pursuant to section 20O (3) of the Act, authorise Elizabeth O'GRADY, an inspector under the Act, to exercise the power conferred by section 20O (2) of the Act to serve a penalty notice on a person if it appears to the inspector that the person has committed an offence against the Act or the regulations made under the Act, being an offence that is prescribed by the regulations made under the Act for the purposes of section 20O of the Act.

Dated this 19th day of August 2013.

A. C. SANGER,
Director, Biosecurity Compliance,
Department of Primary Industries
(an office within the Department of Trade and
Investment, Regional Infrastructure and Services

# **LANDS**

# ARMIDALE CROWN LANDS OFFICE 108 Faulkner Street (PO Box 199A), Armidale NSW 2350 Phone: (02) 6770 3100 Fax (02) 6771 5348

# NOTICE OF ADDITIONAL PURPOSE PURSUANT TO SECTION 34A(2)(B) OF THE CROWN LANDS **ACT 1989**

PURSUANT to section 34A(2)(b) of the Crown Lands Act 1989, the Crown reserve specified in Column 2 of the Schedule is to be occupied for the additional purpose specified in Column 1 of the Schedule.

> ANDREW STONER, M.P., Minister for Regional Infrastructure and Services

# **SCHEDULE**

Column 1 Column 2

Grazing (Relevant Interest –

Dedication No.: 1001150. S34A – Licence No. 515568). Public Purpose: School and

church.

Notified: 24 December 1861. File No.: 13/10098.

# **DUBBO CROWN LANDS OFFICE**

#### 45 Wingewarra Street (PO Box 1840), Dubbo NSW 2830 Phone: (02) 6883 3300 Fax: (02) 6884 2067

# NOTIFICATION OF CLOSING OF A ROAD

IN pursuance of the provisions of the Roads Act 1993, the road hereunder described is closed and the lands comprised therein cease to be public road and the rights of passage and access that previously existed in relation to the road is extinguished. Upon closing, title to the land, comprising the former public road, vests in the body specified in the Schedule hereunder.

ANDREW STONER, M.P.,

Minister for Regional Infrastructure and Services

Description

Parish – Mumbil; County – Wellington; Land District – Wellington; L.G.A. – Wellington

Road Closed: Lot 2, DP 1181447.

File No.: 10/18443.

Schedule

On closing, the land within Lot 2, DP 1181447 remains vested in the State of New South Wales as Crown land.

# DISSOLUTION OF RESERVE TRUST

PURSUANT to section 92(3) of the Crown Lands Act 1989, the reserve trust specified in Column 1 of the Schedules hereunder, which was established in respect of the reserve specified opposite thereto in Column 2 of the Schedules, is dissolved.

ANDREW STONER, M.P.,

Minister for Regional Infrastructure and Services

SCHEDULE 1

Column 1 Column 2

Baradine Sports Oval Reserve No.: 36399. (R36399) Reserve Trust. Public Purpose: Public

recreation.

Notified: 19 September 1903.

File No.: DB94 A 10.

SCHEDULE 2

Column 1 Column 2

**Brocklehurst Recreation** Reserve No.: 98170. (R98170) Reserve Trust. Public Purpose: Public

recreation.

Notified: 16 May 1986. File No.: DB83 R 91.

**SCHEDULE 3** 

Column 2 Column 1

Coonamble Recreation Reserve No.: 89544. (R89544) Reserve Trust. Public Purpose: Public

recreation.

Notified: 15 August 1975. File No.: DB94 A 10.

**SCHEDULE 4** 

Column 1 Column 2

Ulan Rubbish Depot Reserve No.: 120046. (R120046) Reserve Trust. Public Purpose: Rubbish

depot.

Notified: 4 December 1987.

File No.: DB94 A 10.

**SCHEDULE 5** 

Column 1 Column 2

Walgett Hospital (D520012)

Reserve Trust.

Dedication No.: 520012. Public Purpose: Hospital.

Notified: 18 October 1935. File No.: DB94 A 10.

SCHEDULE 6

Column 1 Column 2

Walgett Hospital (D520013)

Reserve Trust.

Dedication No.: 520013.

Public Purpose: Hospital. Notified: 2 November 1945.

File No.: DB94 A 10.

**SCHEDULE 7** 

Column 1 Column 2

Warren District Hospital (D520053) Reserve Trust. Dedication No.: 520053. Public Purpose: Hospital.

Notified: 14 October 1892. File No.: DB94 A 10.

**SCHEDULE 8** 

Column 1 Column 2

Warren Rubbish Depot (R120060) Reserve Trust. Reserve No.: 120060. Public Purpose: Rubbish

depot.

Notified: 18 August 1989.

File No.: DB88 R 47.

**SCHEDULE 9** 

Column 1 Column 2

Walgett Hospital (D520051)

Reserve Trust.

Dedication No.: 520051. Public Purpose: Hospital. Notified: 9 September 1905.

File No.: DB94 A 10.

# ALTERATION OF CORPORATE NAME OF RESERVE TRUST

PURSUANT to section 92(3) of the Crown Lands Act 1989, the corporate name of the reserve trust specified in Schedule 1 hereunder, which is trustee of the reserve referred to in Schedule 2, is altered to the corporate name specified in Schedule 3.

ANDREW STONER, M.P.,

Minister for Regional Infrastructure and Services

# SCHEDULE 1

Queensborough Park West (R11) Reserve Trust.

# **SCHEDULE 2**

Reserve No.: 11.
Public Purpose: Park.

Notified: 12 December 1885.

File No.: DB96 R 2.

# **SCHEDULE 3**

Queensborough Park West Reserve Trust.

# ASSIGNMENT OF NAME TO A RESERVE TRUST

PURSUANT to Clause 4(3) of Schedule 8 of the Crown Lands Act 1989, the name specified in Column 1 of the Schedule hereunder, is assigned to the reserve trust constituted as trustee of the reserve specified opposite thereto in Column 2 of the Schedule.

ANDREW STONER, M.P., Minister for Regional Infrastructure and Services

# SCHEDULE

Column 1

Trust.

Column 2

Coolah Reserve (R31715)

Reserve No.: 31715. Public Purpose: Public

recreation.

Notified: 3 November 1900.

File No.: DB96 R 2.

# NOTICE OF ADDITIONAL PURPOSE PURSUANT TO SECTION 34A(2)(B) OF THE CROWN LANDS ACT 1989

PURSUANT to section 34A(2)(b) of the Crown Lands Act 1989, the Crown reserve specified in Column 2 of the Schedule is to be occupied for the additional purpose specified in Column 1 of the Schedule.

ANDREW STONER, M.P., Minister for Regional Infrastructure and Services

# **SCHEDULE**

Column 1

Column 2

Grazing (Relevant Interest – S34A – Licence RI 513492).

Reserve No.: 752597. Public Purpose: Future public requirements. Notified: 29 June 2007.

File No.: 13/09226.

# **GOULBURN OFFICE**

# 159 Auburn Street, Goulburn NSW 2580 (PO Box 2215, Dangar NSW 2309)

Phone: (02) 4824 3700 Fax: (02) 4822 4287

# DISSOLUTION OF RESERVE TRUST

PURSUANT to section 92(3) of the Crown Lands Act 1989, the reserve trust specified in Column 1 of the Schedules hereunder, which was established in respect of the reserve specified opposite thereto in Column 2 of the Schedules, is dissolved.

ANDREW STONER, M.P.,

Minister for Regional Infrastructure and Services

SCHEDULE 1

Column 1 Column 2

Sutton Public Hall Reserve No.: 51014.

Reserve Trust. Public Purpose: Public hall.

Notified: 29 September 1915.

File No.: GB82 R 8.

SCHEDULE 2

Column 1 Column 2

Nerriga Rubbish Depot Reserve No.: 89828. (R89828) Reserve Trust. Public Purpose: Rubbish

depot.

Notified: 4 June 1976. File No.: GB98 A 22.

# **GRAFTON OFFICE**

# 49-51 Victoria Street, Grafton NSW 2460 (PO Box 2185, Dangar NSW 2309)

Phone: 1300 886 235 Fax: (02) 6642 5375

# NOTIFICATION OF CLOSING OF A ROAD

IN pursuance of the provisions of the Roads Act 1993, the road hereunder described is closed and the lands comprised therein cease to be public road and the rights of passage and access that previously existed in relation to the road is extinguished. Upon closing, title to the land, comprising the former public road, vests in the body specified in the Schedule hereunder.

ANDREW STONER, M.P.,

Minister for Regional Infrastructure and Services

Description

Parish – Nullum; County – Rous; Land District – Murwillumbah; L.G.A. – Tweed

Road Closed: Lot 1, DP 1169408.

File No.: GF05 H 717.

Schedule

On closing, the land within Lot 1, DP 1169408 remains vested in the State of New South Wales as Crown land.

Description

Parish – Billyena; County – Nandewar; Land District – Morree; L.G.A. – Narrabri

Road Closed: Lot 1, DP 1186964.

File No.: ME06 H 93.

Schedule

On closing, the land within Lot 1, DP 1186964 remains vested in the State of New South Wales as Crown land.

# **GRIFFITH OFFICE**

# 2nd Floor, Griffith City Plaza,

120–130 Banna Avenue (PO Box 1030), Griffith NSW 2680 Phone: (02) 6960 3600 Fax: (02) 6962 5670

# NOTICE OF ADDITIONAL PURPOSE PURSUANT TO SECTION 34A(2)(B) OF THE CROWN LANDS ACT 1989

PURSUANT to section 34A(2)(b) of the Crown Lands Act 1989, the Crown reserve specified in Column 2 of the Schedule is to be occupied for the additional purpose specified in Column 1 of the Schedule.

ANDREW STONER, M.P., Minister for Regional Infrastructure and Services

# **SCHEDULE**

Column 1 Column 2

Poultry Farm, Agriculture,
Grazing and Pig Farm
(Relevant Interest –
Section 34A –

Reserve No.: 150026.
Public Purpose: Future
public requirements.
Notified: 23 September 1988.

Licence RI 517362). File No.: 13/11537.

# **HAY OFFICE**

#### 126 Lachlan Street (PO Box 182), Hay NSW 2711 Phone: (02) 6990 1800 Fax: (02) 6993 1135

# NOTICE OF ADDITIONAL PURPOSE PURSUANT TO SECTION 34A(2)(B) OF THE CROWN LANDS **ACT 1989**

PURSUANT to section 34A(2)(b) of the Crown Lands Act 1989, the Crown reserve specified in Column 2 of the Schedule is to be occupied for the additional purpose specified in Column 1 of the Schedule.

> ANDREW STONER, M.P., Minister for Regional Infrastructure and Services

# **SCHEDULE**

Column 2 Column 1

Grazing (Relevant Interest -

Section 34A -

Licence RI 516783).

Reserve No.: 756563.

Public Purpose: Future public requirements.

Notified: 29 June 2007. File No.: 13/11263.

# **MAITLAND OFFICE**

# 141 Newcastle Road, East Maitland NSW 2323 (PO Box 2215, Dangar NSW 2309)

Phone: (02) 1300 886 235 Fax: (02) 4934 2252

# **ERRATA**

IN the notice which appeared in the *New South Wales Government Gazette* No. 100 of the 9 August 2013, Folio 3677, under the heading "ESTABLISHMENT OF RESERVE TRUST", the heading should have read "ESTABLISHMENT OF COMMON TRUST".

File No.: MD95 R 5-002.

ANDREW STONER, M.P., Minister for Regional Infrastructure and Services

IN the notice which appeared in the *New South Wales Government Gazette* No. 100 of the 9 August 2013, Folio 3677, under the heading "APPOINTMENT OF ADMINISTRATOR TO MANAGE A RESERVE TRUST", the heading should have read "APPOINTMENT OF ADMINISTRATOR TO MANAGE A COMMON TRUST".

File No.: MD95 R 5-002.

ANDREW STONER, M.P., Minister for Regional Infrastructure and Services

# **NEWCASTLE OFFICE**

# 437 Hunter Street, Newcastle NSW 2300 (PO Box 2185, Dangar NSW 2309)

Phone: (02) 1300 052 637 Fax: (02) 4925 3517

# NOTIFICATION OF CLOSING OF A ROAD

IN pursuance of the provisions of the Roads Act 1993, the road hereunder described is closed and the lands comprised therein cease to be public road and the rights of passage and access that previously existed in relation to the road is extinguished. Upon closing, title to the land, comprising the former public road, vests in the body specified in the Schedule hereunder.

# ANDREW STONER, M.P.,

Minister for Regional Infrastructure and Services

# Description

Parish – Stowell; County – Gloucester; Land District – Newcastle; L.G.A. – Port Stephens

Road Closed: Lots 1-3, DP 1188072 (subject to easement for electricity and other purposes created by Deposited Plan 118072).

File No.: 13/04470.

#### Schedule

On closing, the land within Lots 1-3, DP 1188072 remains vested in the State of New South Wales as Crown land.

#### Description

Parish – Warrangong; County – Forbes; Land District – Cowra; L.G.A. – Cowra

Road Closed: Lot 3, DP 1182369.

File No.: 12/02001.

# Schedule

On closing, the land within Lot 3, DP 1182369 remains vested in the State of New South Wales as Crown land.

# Description

Parish – Bell; County – Ashburnham; Land District – Molong; L.G.A. – Cabonne

Road Closed: Lots 1-2, DP 1184610 (subject to right of carriageway created by Deposited Plan 1184610).

File No.: CL/00696.

# Schedule

On closing, the land within Lots 1-2, DP 1184610 remains vested in the State of New South Wales as Crown land.

# Description

Parish – Shadforth; County – Bathurst; Land District – Orange; L.G.A. – Cabonne and Orange

Road Closed: Lots 2-5, DP 1187163.

File No.: CL/00862.

#### Schedule

On closing, the land within Lots 2-5, DP 1187163 remains vested in the State of New South Wales as Crown land.

# Description

Parish – Wilkie; County – Harden; Land District – Young; L.G.A. – Harden

Road Closed: Lot 4, DP 1182631.

File No.: 12/04894:JT.

#### Schedule

On closing, the land within Lot 4, DP 1182631 remains vested in the State of New South Wales as Crown land.

# Description

Parish – Carrawa; County – Georgiana; Land District – Blayney; L.G.A. – Bathurst Regional

Road Closed: Lot 1, DP 1182421.

File No.: 12/05357.

#### Schedule

On closing, the land within Lot 1, DP 1182421 remains vested in the State of New South Wales as Crown land.

# Description

Parishes – Caragaba and Berrigan; Counties – Gipps and Bland; Land District – Grenfell; L.G.A. – Weddin

Road Closed: Lot 2, DP 1178106.

File No.: 11/13525.

# Schedule

On closing, the land within Lot 2, DP 1178106 remains vested in the State of New South Wales as Crown land.

# Description

Parish – Beneree; County – Bathurst; Land District – Orange; L.G.A. – Blayney

Road Closed: Lot 2, DP 1182386.

File No.: CL/00494.

# Schedule

On closing, the land within Lot 2, DP 1182386 remains vested in the State of New South Wales as Crown land.

# Description

Parish – Nerang Cowal; County – Gipps; Land District – Condobolin; L.G.A. – Lachlan

Road Closed: Lot 1, DP 1180542 subject to right of carriageway created by Deposited Plan 1180542.

File No.: 12/02974.

# Schedule

On closing, the land within Lot 1, DP 1180542 remains vested in the State of New South Wales as Crown land.

# Description

Parishes – Borambil and Bellaleppa; County – Bligh; Land District – Mudgee; L.G.A. – Upper Hunter

Road Closed: Lots 1 and 2, DP 1184165 (subject to right of carriageway created by Deposited Plan 1184165).

File No.: 09/02657.

#### Schedule

On closing, the land within Lots 1 and 2, DP 1184165 remains vested in the State of New South Wales as Crown land.

# Description

Parish – March; County – Wellington; Land District – Orange; L.G.A. – Cabonne

Road Closed: Lots 1-2, DP 1186909.

File No.: CL/00833.

#### Schedule

On closing, the land within Lots 1-2, DP 1186909 remains vested in the State of New South Wales as Crown land.

# Description

Parish – March; County – Wellington; Land District – Orange; L.G.A. – Cabonne

Road Closed: Lot 5, DP 1186909.

File No.: CL/00833.

#### Schedule

On closing, the land within Lot 5, DP 1186909 remains vested in the State of New South Wales as Crown land.

# Description

Parish – Murrimba; County – Camden; Land District – Moss Vale; L.G.A. – Wingecarribee

Road Closed: Lots 1-9, DP 1187036.

File No.: GB05 H 211: BA.

#### Schedule

On closing, the land within Lots 1-9, DP 1187036 remains vested in the State of New South Wales as Crown land.

# Description

Parish – South Junee; County – Clarendon; Land District – Wagga Wagga; L.G.A. – Junee

Road Closed: Lot 1, DP 1185982.

File No.: 11/04936: BA.

#### Schedule

On closing, the land within Lot 1, DP 1185982 remains vested in the State of New South Wales as Crown land.

# Description

Parish – Bannaby; County – Argyle; Land District – Goulburn; L.G.A. – Upper Lachlan Shire

Road Closed: Lots 31-32, DP 1186219.

File No.: GB05 H 529: BA.

#### Schedule

On closing, the land within Lots 31-32, DP 1186219 remains vested in the State of New South Wales as Crown land.

# Description

Parish – Fairy Meadow; County – Murray; Land District – Braidwood; L.G.A. – Palerang

Road Closed: Lot 31, DP 1178883 (subject to easement created by Deposited Plan 1178883).

File No.: 10/15396: BA.

#### Schedule

On closing, the land within Lot 31, DP 1178883 remains vested in the State of New South Wales as Crown land.

# Description

Parish – Billabong Forest; County – Hume; Land District – Corowa; L.G.A. – Corowa

Road Closed: Lot 1, DP 1187039.

File No.: 12/07973: BA.

#### Schedule

On closing, the land within Lot 1, DP 1187039 remains vested in the State of New South Wales as Crown land.

# **NOWRA OFFICE**

# 5 O'Keefe Avenue (PO Box 309), Nowra NSW 2541

Phone: (02) 4428 9100 Fax: (02) 4421 2172

# ORDER – AUTHORISATION OF ADDITIONAL PURPOSE UNDER S121A

PURSUANT to s121A of the Crown Lands Act 1989, I authorise by this Order, the purpose specified in Column 1 to be an additional purpose to the declared purpose of the reserves specified opposite thereto in Column 2 of the Schedule.

ANDREW STONER, M.P., Minister for Regional Infrastructure and Services

#### **SCHEDULE**

Column 1

Column 2

Community purposes.

Reserve No.: 97856. Public Purpose: Parking and public recreation. Notified: 2 August 1985.

File No.: NA85 R 31.

# NOTIFICATION OF CLOSING OF A ROAD

IN pursuance of the provisions of the Roads Act 1993, the road hereunder described is closed and the lands comprised therein cease to be public road and the rights of passage and access that previously existed in relation to the road is extinguished. Upon closing, title to the land, comprising the former public road, vests in the body specified in the Schedule hereunder.

ANDREW STONER, M.P.,

Minister for Regional Infrastructure and Services

# Description

Parish – Boyle; County – St Vincent; Land District – Braidwood; L.G.A. – Palerang

Road Closed: Lot 1, DP 1186362 (subject to right of carriageway created by Deposited Plan 1186362).

File No.: GB07 H 431.

#### Schedule

On closing, the land within Lot 1, DP 1186362 remains vested in the State of New South Wales as Crown land.

# Description

Parish – Chippendale; County – Wallace; Land District – Cooma; L.G.A. – Snowy River

Road Closed: Lot 1, DP 1186627.

File No.: GB07 H 376.

# Schedule

On closing, the land within Lot 1, DP 1186627 remains vested in the State of New South Wales as Crown land.

#### Description

Parish – Sassafras; County – St Vincent; Land District – Nowra; L.G.A. – Shoalhaven

Road Closed: Lot 1, DP 1186628 (subject to right of access and right of footway created by Deposited Plan 1186628).

File No.: NA07 H 75.

#### Schedule

On closing, the land within Lot 1, DP 1186628 remains vested in the State of New South Wales as Crown land.

# SYDNEY METROPOLITAN OFFICE

# Level 12, Macquarie Tower, 10 Valentine Avenue, Parramatta 2150 (PO Box 3935, Parramatta NSW 2124)

Phone: (02) 8836 5300 Fax: (02) 8836 5365

Column 1

# RESERVATION OF CROWN LAND

PURSUANT to section 87 of the Crown Lands Act 1989, the Crown land specified in Column 1 of the Schedule hereunder, is reserved as specified opposite thereto in Column 2 of the Schedule.

ANDREW STONER, M.P.,

Minister for Regional Infrastructure and Services

# **SCHEDULE**

Column 1 Column 2

Land District: Penrith. Reserve No.: 1037688.
Local Government Area: Public Purpose: Rural services.

Blue Mountains City

Council.

Locality: Blackheath. Lot 204, DP No. 751647,

Parish Kanimbla, County Cook.

Lot 205, DP No. 751647,

Parish Kanimbla, County Cook. Area: About 4055 square metres.

File No.: 11/10757.

Note: This reservation automatically revokes that part of Reserve 751647 for future public requirements.

# ESTABLISHMENT OF RESERVE TRUST

PURSUANT to section 92(1) of the Crown Lands Act 1989, the reserve trust specified in Column 1 of the Schedule hereunder, is established under the name stated in that Column and is appointed as trustee of the reserve specified opposite thereto in Column 2 of the Schedule.

ANDREW STONER, M.P., Minister for Regional Infrastructure and Services

# **SCHEDULE**

Column 1 Column 2

Shipley Rural Fire Service. Reserve No.: 1037688.

Public Purpose: Rural services.

Notified: This day. File No.: 11/10757.

# APPOINTMENT OF CORPORATION TO MANAGE RESERVE TRUST

PURSUANT to section 95 of the Crown Lands Act 1989, the corporation specified in Column 1 of the Schedule hereunder, is appointed to manage the affairs of the reserve trust specified opposite thereto in Column 2, which is trustee of the reserve referred to in Column 3 of the Schedule.

ANDREW STONER, M.P., Minister for Regional Infrastructure and Services

#### **SCHEDULE**

Column 2 Column 3

Blue Mountains Shipley Rural Reserve No.: 1037688. City Council. Fire Service. Public Purpose: Rural

services. Notified: This day. File No.: 11/10757.

For a term commencing the date of this notice.

#### ASSIGNMENT OF NAME TO A RESERVE TRUST

PURSUANT to Clause 4(3) of Schedule 8 of the Crown Lands Act 1989, the name specified in Column 1 of the Schedule hereunder, is assigned to the reserve trust constituted as trustee of the reserve specified opposite thereto in Column 2 of the Schedule.

ANDREW STONER, M.P.,

Minister for Regional Infrastructure and Services

# **SCHEDULE**

Column 1 Column 2

Blaxland Waste Management Facility (R75379) Reserve

Trust.

Reserve No.: 75379.
Public Purpose: Rubbish depot and sanitary purposes.

Notified: 10 October 1952. File No.: MN85 R 60.

# **ERRATUM**

IN the notification appearing in the *New South Wales Government Gazette* of 16 August 2013, Folio 3765, appearing under the heading "Notice of Additional Purpose pursuant to section 34A(2)(b) of the Crown Lands Act 1989" the Reserve No shown in Schedule 2 should have read Reserve No. 1031748.

#### **ROADS ACT 1993**

# ORDER

Transfer of a Crown Road to Council

IN pursuance of the provisions of section 151, Roads Act 1993, the Crown public road specified in Schedule 1 is transferred to the Roads Authority specified in Schedule 2, as from the date of publication of this notice and from that date the road specified in Schedule 1 ceases to be a Crown public road.

ANDREW STONER, M.P., Minister for Regional Infrastructure and Services

# SCHEDULE 1

Land District – Penrith; Local Government Area – Blue Mountains; Parish – Megalong; County – Cook;

The Crown public road (known as Six Foot Track) as shown by solid black shading on the diagram hereunder.



# SCHEDULE 2

Roads Authority: Blue Mountains City Council.

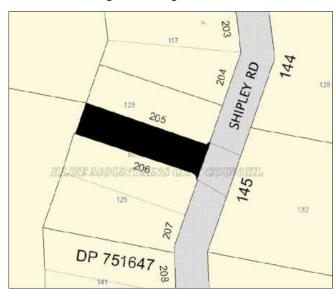
File No.: MN02 H 119.

Council's Reference: XM/294/2011/A.

# SCHEDULE 1

Land District – Penrith; Local Government Area – Blue Mountains; Parish – Kanimbla; County –Cook

The Crown public road (off Shipley Road) as shown by solid black shading on the diagram hereunder.



SCHEDULE 2

Roads Authority: Blue Mountains City Council.

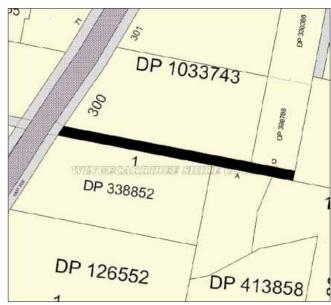
File No.: 11/10757.

Council's Reference: X/900/2011.

# SCHEDULE 1

Land District – Picton; Local Government Area – Wingecarribee; Parish – Cumbertine; County – Camden

The Crown public road (off East Parade) as shown by solid black shading on the diagram hereunder.



#### SCHEDULE 2

Roads Authority: Wingecarribee Shire Council.

File No.: 13/12810.

Council's Reference: SH:rr PN458600; 1493/1.

# REVOCATION OF RESERVATION OF CROWN LAND

PURSUANT to section 90(1) of the Crown Lands Act 1989, the reservation of Crown land specified in Column 1 of the Schedule hereunder, is revoked to the extent specified opposite thereto in Column 2 of the Schedule.

ANDREW STONER, M.P., Minister for Regional Infrastructure and Services

# **SCHEDULE**

Column 1

Land District: Metropolitan. Council: Blacktown.

Parish: Prospect. County: Cumberland. Location: Doonside. Reserve: Unnumbered. Purpose: From sale, lease

or licence.

Notified: 12 April 2013

(Folio 964). File No.: 13/09693. Column 2

Whole of the unnumbered Reservation being Lots 10 and 11, DP 1178280.

# DEDICATION OF CROWN LAND AS PUBLIC ROAD

IN pursuance of the provisions of section 12, Roads Act 1993, the Crown land specified in Schedule 1 is dedicated as public road, not being a Crown public road, under the control of the Roads Authority specified in Schedule 2 hereunder, as from the date of publication of this notice.

ANDREW STONER, M.P., Minister for Regional Infrastructure and Services

# SCHEDULE 1

Land District – Metropolitan; Local Government Area – Blacktown; Parish – Prospect; County – Cumberland

Lots 10 and 11, DP 1178280.

SCHEDULE 2

Roads Authority: Blacktown City Council.

File No.: 13/09693.

Council's Reference: Ron Radd.

# **TAMWORTH OFFICE**

25-27 Fitzroy Street (PO Box 535), Tamworth NSW 2340 Phone: (02) 6764 5100 Fax: (02) 6766 3805

# REVOCATION OF RESERVATION OF CROWN LAND

PURSUANT to section 90 of the Crown Lands Act 1989, the reservation of Crown land specified in Column 1 of the Schedule hereunder, is revoked to the extent specified opposite thereto in Column 2 of the Schedule.

ANDREW STONER, M.P., Minister for Regional Infrastructure and Services

# **SCHEDULE**

Column 1 Column 2

Land District: Tamworth.

Local Government Area:
Tamworth Regional.

The part being Lot 59,
DP No. 1161239, Parish
Tamworth, County Inglis.

Tamworth Regional. Locality: North Tamworth. Reserve No.: 753848. Public Purpose: Future public requirements. Notified: 29 June 2007. File No.: 13/11544.

# WATER

#### **WATER ACT 1912**

AN application for a licence under section 10 of Part 2 of the Water Act 1912, has been received as follows:

Warren BARNES and Patricia Mary BARNES for a 150mm centrifugal pump on the Clarence River on Lots 9 and 10, DP 14212, Parish Emu, County Buller, for irrigation of 7.5 hectares (40 megalitres) (new licence by way of permanent transfer). (Reference: 30SL067242).

Any inquiries should be directed to (02) 6641 6500.

Written objections, from any local occupier or statutory authority, specifying grounds and how their interest are affected, must be lodged with the NSW Office of Water, Locked Bag 10, Grafton NSW 2460, within 28 days of this publication.

PETER HACKETT, Water Regulation

#### WATER ACT 1912

Lower Macintyre Floodplain

AN application for an approval under Part 8 of the Water Act 1912, has been received as follows:

Walter Desmond CARRIGAN and Cheryl Patricia CARRIGAN for controlled works (including levees and storages), on the Lower Macintyre Floodplain for prevention of inundation of land by floodwaters on Lots 4, 5, 10 and 11, DP 755990 and Lot 2, DP 1131645, Parish of Carroby, County of Stapylton (subdivision of existing approved works). (Reference: 90CW811032).

Any inquiries should be directed to (02) 6701 9620.

Written objections, from any local occupier or statutory authority, specifying grounds and how their interests are affected, must be lodged with the NSW Office of Water, PO Box 550, Tamworth NSW 2340, within 28 days of this publication.

DAVID THOMAS, Senior Water Regulation Officer

#### **WATER ACT 1912**

AN application for an approval under Part 8 of the Water Act 1912, has been received from M W MCINTOSH PTY LTD for a levee near Mobbindry Creek, for prevention of inundation of land by floodwaters on Lots 1, 3, 4, 6, 9, 11, 14 and 16, DP 756011, Crown land south of Lot 3, DP 756011 and Lots 19 and 20, DP 756029. (Reference: 90CW811022).

Any enquiries should be directed to (02) 6701 9620.

Written objections, from any local occupier or statutory authority, specifying grounds and how their interests are affected, must be lodged with the NSW Office of Water, PO Box 550, Tamworth NSW 2340, within 28 days of this publication.

DAVID THOMAS, Senior Water Regulation Officer

# **Other Notices**

# ASSOCIATIONS INCORPORATION ACT 2009

Reinstatement of Cancelled Association Pursuant to Section 84

TAKE notice that the incorporation of GLENQUARRY PEACE MEMORIAL HALL INC (Y1910237) cancelled on 3 April 2009 is reinstated pursuant to section 84 of the Associations Incorporation Act 2009.

Dated this 20th day of August 2013.

CHRISTINE GOWLAND, Delegate of the Commissioner, NSW Fair Trading

# ASSOCIATIONS INCORPORATION ACT 2009

Reinstatement of Cancelled Association Pursuant to Section 84

TAKE notice that the incorporation of NOVEL IDEAS INCORPORATED (Inc9897251) cancelled on 16 August 2013 is reinstated pursuant to section 84 of the Associations Incorporation Act 2009.

Dated this 21st day of August 2013.

ROBYNE LUNNEY, Delegate of the Commissioner, NSW Fair Trading

#### ASSOCIATIONS INCORPORATION ACT 2009

Reinstatement of Cancelled Association Pursuant to Section 84

TAKE notice that the incorporation of BARHAM LAND CARE GROUP INCORPORATED (Y1902823) cancelled on 18 March 2011 is reinstated pursuant to section 84 of the Associations Incorporation Act 2009.

Dated this 21 day August of 2013.

CHRISTINE GOWLAND, Delegate of the Commissioner, NSW Fair Trading

#### **ASSOCIATIONS INCORPORATION ACT 2009**

Reinstatement of Cancelled Association Pursuant to Section 84

TAKE notice that the incorporation of PHILLIPPINE-AUSTRALIAN SPORTS & CULTURE INCORPORATED (Y1293427) cancelled on 18 March 2011 is reinstated pursuant to section 84 of the Associations Incorporation Act 2009.

Dated this 21st day August of 2013.

CHRISTINE GOWLAND, Delegate of the Commissioner, NSW Fair Trading

# **ASSOCIATIONS INCORPORATION ACT 2009**

Reinstatement of Cancelled Association Pursuant to Section 84

TAKE notice that the incorporation of ASSOCIAZIONE NOANTRI INCORPORATION (Y1045010) cancelled on 5 September 2008 is reinstated pursuant to section 84 of the Associations Incorporation Act 2009.

Dated this 21st day August of 2013.

CHRISTINE GOWLAND, Delegate of the Commissioner, NSW Fair Trading

#### **ASSOCIATIONS INCORPORATION ACT 2009**

Cancellation of Incorporation Pursuant to Section 76

# **ERRATUM**

THE notice that appeared in *New South Wales Government Gazette* No. 104, 16 August 2013, cancelling the NORTHERN RIVERS BEEFPLAN FROUP INCORPORATED, Inc9880972, should have read NORTHERN RIVERS BEEFPLAN GROUP INCORPORATED, Inc9880972.

This notice corrects this error.

Dated this 20th day of August 2013.

ROBYNE LUNNEY, Manager, Case Management, Registry Services, NSW Fair Trading, Department of Finance & Services

# **ASSOCIATIONS INCORPORATION ACT 2009**

Cancellation of Incorporation Pursuant to Section 72

TAKE notice that the incorporation of the following associations is cancelled by this notice pursuant to section 72 of the Associations Incorporation Act 2009.

Cancellation is effective as at the date of gazettal.

Upper Popran Creek Landcare Group Inc – Inc9880448

Wooyung Action Group Incorporated - Inc9886474

Denman Rescue Squad Inc - Y0820930

Somersby Landcare Incorporated – Inc9889563

Terrigal Junior Rugby Club Incorporated – Inc9877994

Word of Fire International Incorporated – Inc9877019

Soirees Litteraires Incorporated – Inc9895109

Hunter Coast Education Ctr Parents & Friends Association Incorporated – Inc9881976

Dated this 21st day of August 2013.

ROBYNE LUNNEY, Delegate of the Commissioner, NSW Fair Trading

# **COMPANION ANIMALS REGULATION 2008**

#### ORDER

Organisations Approved by the Chief Executive, Local Government under Clause 16 (d) of the Companion Animals Regulation 2008

PURSUANT to clause 16 (d) of the Companion Animals Regulation 2008, the organisation listed in Schedule 1 is hereby approved, subject to the conditions contained in Schedule 2.

#### SCHEDULE 1

Name of organisation	Address of organisation	Name of contact officer for organisation
Manning Valley	473 Old Bar Road,	Meaghan &
Animal Rescue	Taree NSW 2430	James Lucas

#### SCHEDULE 2

- 1. The exemption under clause 16 (d) of the Companion Animals Regulation 2008 from the requirements of section 9 of the Companion Animals Act 1998 only applies to an animal in the custody of an organisation listed in Schedule 1 if the organisation is holding that animal for the sole purpose of re-housing the animal with a new owner.
- 2. The exemption under clause 16 (d) of the Companion Animals Regulation 2008 from the requirements of section 9 of the Companion Animals Act 1998 only applies to an animal in the custody of an organisation listed in Schedule 1 if the organisation maintains appropriate records that show compliance with the Companion Animals Act 1998, Companion Animals Regulation 2008 and the Guidelines for Approval to be an Organisation Exempt from Companion Animal Registration under clause 16 (d) of the Companion Animals Regulation 2008.
- 3. The exemption under clause 16 (d) of the Companion Animals Regulation 2008 from the requirements of section 9 of the Companion Animals Act 1998 only applies to an animal in the custody of an organisation listed in Schedule 1 if the organisation maintains a register that is made available to the relevant local council and the Division of Local Government, Department of Premier and Cabinet as requested. The Register must list the names of all carers involved in the rehoming of animals and the locations of all animals received under the exemption while in the custody of the organisation.
- 4. The exemption under clause 16 (d) of the Companion Animals Regulation 2008 from the requirements of section 9 of the Companion Animals Act 1998 expires five years from the date of this order, unless revoked or varied at an earlier time.

Date: 19 August 2013.

ROSS WOODWARD,

Chief Executive, Local Government, Delegate of the Director General, Department of Premier and Cabinet

# **CONTAMINATED LAND MANAGEMENT ACT 1997**

#### **ERRATUM**

THE two notices from the Environment Protection Authority published on pages 3770 and 3771 in the *New South Wales Government Gazette* dated 16 August 2013 under the heading of Declaration of Significantly Contaminated Land were published with incorrect Declaration Numbers. The correct numbers are:

Declaration Number 20131108; Area Number 3325 and Declaration Number 20131109; Area Number 3326.

This notice corrects those errors and the gazettal date remains 16 August 2013.

# **DISTRICT COURT ACT 1973**

District Court of New South Wales

#### Direction

PURSUANT to section 32 of the District Court Act 1973, I direct that the District Court shall sit in its civil jurisdiction at the place and time shown as follows:

Wagga Wagga 10.00am 26 August 2013 (1 week) In lieu of 26 August 2013 (2 weeks)

Dated this 20th day of August 2013.

R. O. BLANCH, Chief Judge

# NATIONAL PARKS AND WILDLIFE ACT 1974

# Proclamation

I, Professor MARIE BASHIR, A.C., C.V.O., Governor of the State of New South Wales, with the advice of the Executive Council and in pursuance of the powers vested in me under section 68 of the National Parks and Wildlife Act 1974, with the consent of every owner and occupier do, on the recommendation of the Chief Executive of the Office of Environment and Heritage (OEH), by this my Proclamation declare the lands described hereunder to be a Wildlife Refuge for the purposes of the abovementioned Act.

To be known as "Boorabee Wildlife Refuge"

Signed and sealed at Sydney this 14th day of August 2013.

MARIE BASHIR, Governor

By Her Excellency's Command,

ROBYN PARKER, M.P. Minister for the Environment

GOD SAVE THE QUEEN!

# Description

Land District -Bellingen; Council - Coffs Harbour

County of Fitzroy, Parish of Coff, 6.482 hectares, being Lot 50, DP 1132946, OEH FIL 13/5127.

# **RURAL FIRES ACT 1997**

Local Bush Fire Danger Period Variation

PURSUANT to Section 82 of the Rural Fires Act 1997, as amended, the Commissioner of the NSW Rural Fire Service, following consultation with the local stakeholders, declares the following Local Bush Fire Danger Period Variation:

Area of Variation:

Gloucester Shire Council. Great Lakes Council.

The Local Bush Fire Danger period has been extended for the period 1 September until 30 September 2013.

During this period permits pursuant to section 87 of the Rural Fires Act 1997, as amended, will be required for the lighting of fire for the purposes of land clearance or fire breaks.

Dated: 14 August 2013.

ROB ROGERS, AFSM, Deputy Commissioner, Director Operational Services (delegate)

#### TRANSPORT ADMINISTRATION ACT 1988

LAND ACQUISITION (JUST TERMS COMPENSATION) ACT 1991

Notice of Compulsory Acquisition of Land in the Local Government Area of the Hills Shire

TRANSPORT for NSW declares, with the approval of Her Excellency the Governor, that the land described in Schedule 1 below, excepting the interests in land described in Schedule 2 below, is acquired by compulsory process under the provisions of the Land Acquisition (Just Terms Compensation) Act 1991 as authorised by and for the purposes of the Transport Administration Act 1988.

Dated at Sydney this 23rd day of August 2013.

RODD STAPLES, Project Director, North West Rail Link, Transport for NSW

# SCHEDULE 1

All those pieces of land situated in the Local Government Area of the Hills Shire, Parish of Castle Hill, County of Cumberland comprising:

Part Lot 1 in DP 270243; Property 2-10 Celebration Drive, Bella Vista NSW 2153 said to be in the ownership of COMMUNITY ASSOCIATION, DP 270243 as affected by Lot 101 in DP 1188643.

Part Lot 1 in DP 270243; Property 2-10 Celebration Drive, Bella Vista NSW 2153 said to be in the ownership of COMMUNITY ASSOCIATION, DP 270243 as affected by Lot 102 in DP 1188643.

Part Lot 7 in DP 270243; Property 2-10 Celebration Drive, Bella Vista NSW 2153 said to be in the ownership of McDONALD'S PROPERTIES (AUSTRALIA) PTY LIMITED as affected by Lot 104 in DP 1188643.

Part Lot 11 in DP 270243; Property 2-10 Celebration Drive, Bella Vista NSW 2153 said to be in the ownership of TRANSPORT FOR NSW as affected by Lot 105 in DP 1188643.

The land listed in this Schedule 1, above, is excluded from Community Scheme DP 270243. An application has been made to the Supreme Court of New South Wales to restructure Community Scheme DP 270243 as a consequence of this acquisition and the plaint number for this application is 2013/250032.

# SCHEDULE 2

- (a) DP 816340 Restriction on the use of land.
- (b) I900774 Restriction on the use of land.
- (c) I900775 Positive covenant.

# HOMEBUSH MOTOR RACING (SYDNEY 400) ACT 2008

Order Nominating the Declared Racing Area under the Homebush Motor Racing (Sydney 400) Act 2008

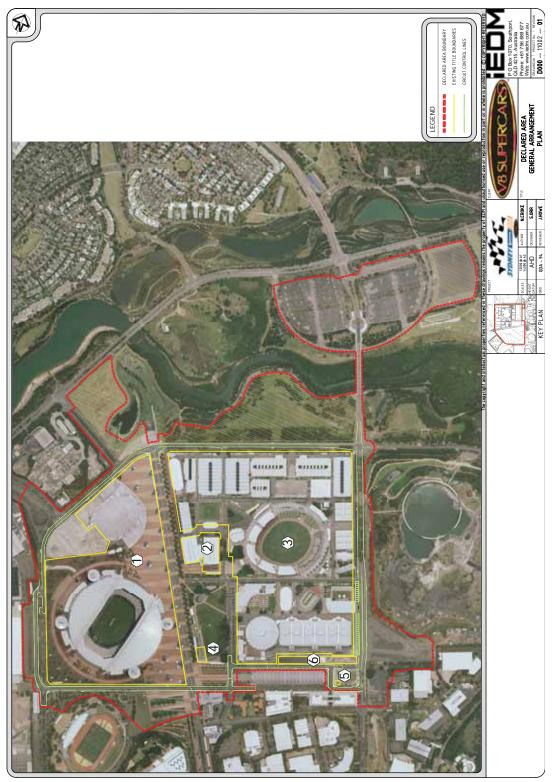
I, George Souris, Minister for Tourism Major Events Hospitality and Racing and Minister for the Arts, in pursuance of section 12 (1) of the Homebush Motor Racing (Sydney 400) Act 2008 (the Act) and having sought and obtained the advice of the Homebush Motor Racing Authority, do, by this Order declare that the area within the red line outlined in Schedule 1 but excluding the areas marked one (1) through six (6) within the yellow lines as the Declared Racing Area at Sydney Olympic Park under the Act.

Dated this 15th day of August 2013.

GEORGE SOURIS, M.P.,

Minister for Tourism Major Events Hospitality and Racing and Minister for the Arts

SCHEDULE 1 – Declared Racing Area



# **HOMEBUSH MOTOR RACING (SYDNEY 400) ACT 2008**

Order Designating Homebush Motor Racing Period under the Homebush Motor Racing (Sydney 400) Act 2008

I, George Souris, Minister for Tourism Major Events Hospitality and Racing and Minister for the Arts, in pursuance of section 12 (2) of the Homebush Motor Racing (Sydney 400) Act 2008 (the Act) and having sought and obtained the advice of the Homebush Motor Racing Authority, do, by this Order designate the following as the period during which a Homebush motor race may be conducted at Sydney Olympic Park under the Act:

12:00 midnight Wednesday 4 December 2013 to 6:00 pm Monday 9 December 2013.

Dated this 15th day of August 2013.

GEORGE SOURIS, M.P.,

Minister for Tourism Major Events Hospitality and Racing and Minister for the Arts

#### **HOMEBUSH MOTOR RACING (SYDNEY 400) ACT 2008**

Order Approving Person Who May Apply for an Authorisation to Conduct a Race under the Homebush Motor Racing (Sydney 400) Act 2008

I, George Souris, Minister for Tourism Major Events Hospitality and Racing and Minister for the Arts, in pursuance of section 13 (1) of the Homebush Motor Racing (Sydney 400) Act 2008 (the Act) and having sought and obtained the advice of the Homebush Motor Racing Authority, do, by this Order approve the person described in Schedule 1 as the person who may apply for an authorisation under section 15 of the Act.

The application must be made after 1 July 2013 for the Homebush Motor Racing Period for 2013.

The application must be made in a manner which is generally in accordance with Schedule 2.

Dated this 15th day of August 2013.

GEORGE SOURIS, M.P.,

Minister for Tourism Major Events Hospitality and Racing and Minister for the Arts

Order approving person who may apply for an authorisation to conduct a Race under the Homebush Motor Racing (Sydney 400) Act 2008

SCHEDULE 1

V8 Supercars Australia Pty Limited.

SCHEDULE 2

Any application for an authorisation under section 15 of the Act must:

- 1. Be in writing
- 2. Be delivered to the Homebush Motor Racing Authority
- 3. Indicate the year or years for which the authorisation is sought
- 4. Contain details of all aspects of the proposed Homebush motor race, for which authorisation is sought, including all races, other events and ancillary activities, to the degree of detail as may reasonably be required by the Authority, including:
  - (a) A detailed description of all races, other events and ancillary activities
  - (b) Details of the type, number, duration and times of all races, other events and ancillary activities
  - (c) A detailed schedule of all activities proposed during the whole of the race period (within the meaning of that term in section 12 (2) of the Act)
  - (d) Detailed plans and diagrams showing the layout of all races, other events and ancillary activities
  - (e) Detailed access and traffic management plans showing how pedestrian, vehicular and other traffic will be managed, having regard to public safety and convenience, including:
    - (i) limiting access to the track, pits and other areas to be used by racing cars, and associated personnel and equipment
    - (ii) access to public areas
    - (iii) crowd control generally
    - (iv) traffic generated by patrons
    - (v) public parking and access to nearby public roads
    - (vi) access to public transport
    - (vii) access in and about the declared racing area generally; and
    - (viii) access in and about areas nearby to the declared racing area including any leased area.

# HOMEBUSH MOTOR RACING (SYDNEY 400) ACT 2008

Order to Declare Prohibition of Certain Advertising on Buildings and Structures under the Homebush Motor Racing (Sydney 400) Act 2008

I, George Souris, Minister for Tourism Major Events Hospitality and Racing and Minister for the Arts, in pursuance of section 37 (1) of the Homebush Motor Racing (Sydney 400) Act 2008 (the Act) and having sought and obtained the advice of the Homebush Motor Racing Authority, do, by this Order declare the area hatched in red and bounded by the outside of the red line in Schedule 1 to be an advertising controlled site at Sydney Olympic Park, under the provisions of section 37 of the Act, for the period 6 December to 9 December 2013 inclusive.

Dated this 15th day of August 2013.

GEORGE SOURIS, M.P.,

Minister for Tourism Major Events Hospitality and Racing and Minister for the Arts

# SCHEDULE 1



# PRIVATE ADVERTISEMENTS

# **COUNCIL NOTICES**

#### **BYRON SHIRE COUNCIL**

Roads Act 1993, Section 162

Naming of Public Road

NOTICE is hereby given that Byron Shire Council, in accordance with section 162 of the Roads Act 1993, has approved the following names for roads to be dedicated in a plan of subdivision of Lot 13, DP 1182245, Tuckeroo Avenue, Mullumbimby:

Parakeet Place and Corella Crescent.

KEN GAINGER, General Manager, Byron Shire Council, 70-90 Station Street, Mullumbimby NSW 2482. [7148]

# **DUBBO CITY COUNCIL**

#### Erratum

REFERENCE is made to the notice which appeared in the *New South Wales Government Gazette* No. 93, dated 23 September 2011, Folio 5669, under the heading of "Naming of Roads" to be constructed in Stages 11, 12, 13, 14 and 15 of Delroy Park West Estate on Lot 1, DP 1122492. Dubbo City Council, in pursuance of section 162 of the Roads Act 1993, resolved to rename the roads as listed hereunder:

Description New Road Name

Renaming Champagne Parade to: Champagne Drive.
Renaming Wollomombi Drive to: Wollomombi Parade.

MARK RILEY, General Manager, Dubbo City Council, PO Box 81, Dubbo NSW 2830. [7149]

# GOLDENFIELDS WATER COUNTY COUNCIL

#### **ERRATUM**

THE notice published in the New South Wales Government Gazette Number 97, dated 2 August 2013, Folio 3659, under the heading COUNCIL NOTICES, Local Government Act 1993, Land Acquisition (Just Terms Compensation) Act 1991, Notice of Compulsory Acquisition of Land, was published showing an error in the name of the acquiring authority.

The word "GOLDENFIELD" is incorrect on the first, fifth and thirteenth lines of the first section of the notice and is replaced with the correct word "GOLDENFIELDS"

This notice corrects that error and the gazettal date remains the same.

Dated at Temora this 22nd day of August 2013

ANDREW GRANT, General Manager, Goldenfields Water County Council, PO Box 220, Temora, NSW 2666

[7150]

#### GREAT LAKES COUNCIL

Roads Act 1993, Section 162 Roads (General) Regulation 2000

# Naming of Roads

NOTICE is hereby given that Great Lakes Council, pursuant to the aforementioned Act and Regulation, has named the roads described hereunder:

Description

The road currently known as Recovery Road on the eastern side of the northern interchange of the Bulahdelah Pacific Highway bypass that extends in a northerly direction, then westerly to the Bulahdelah Waste Transfer Station. Name
Golf Club Drive,
Bulahdelah.

GLENN HANDFORD, General Manager, Great Lakes Council, Breese Parade, Forster NSW 2428. [7151]

# ORANGE CITY COUNCIL

#### Erratum

IN the *New South Wales Government Gazette* No. 42, dated 5 April 2013, Folio 884, under the heading "Notice of Dedication of Land as Public Road" remove from notice "Certificate of Title Identifier 9/1167633" and replace with "Certificate of Title 90/1167633". GARRY STYLES, General Manager, Orange City Council, PO Box 35, Orange NSW 2800.

# TAMWORTH REGIONAL COUNCIL

Section 162, Roads Act 1993

Naming of Public Roads

NOTICE is hereby given that Tamworth Regional Council, in pursuance of section 162 of the Roads Act 1993, has named the roads created by the subdivision of Lot 5 in DP 1103706, Calala Lane, South Tamworth, 'Berrigan Circuit', 'Firetail Way', 'Garganey Terrace', 'Jacana Avenue', 'Manuka Avenue', 'Monarch Avenue', Sandpiper Terrace' and 'Whistler Street'. PAUL BENNETT, General Manager, Tamworth Regional Council, 437 Peel Street, Tamworth NSW 2340.

# WOOLLAHRA MUNICIPAL COUNCIL

Notification of Dedication as a Public Road

ON 17 June 2013, Woollahra Municipal Council resolved to dedicate the land as a public road in accordance with section 16 of the Roads Act 1993.

# Description

Part of the residue land comprised in Book 2644, No. 747, comprising Wingadal Place, Point Piper, Parish of Alexandria and County of Cumberland.

Note: On dedication, title for the land will remain vested in Woollahra Municipal Council as public road.

Dated: 15 July 2013. GARY LEONARD JAMES, General Manager, Woollahra Municipal Council, PO Box 61, Double Bay NSW 1360. [7154]

# YASS VALLEY COUNCIL

#### Erratum

Notice under Section 162 of the Roads Act 1993

A notice published in *New South Wales Government Gazette* No. 105, dated 19 August 2005, Folio 4892, naming West Tallagandra Lane as running from Mulligans Flat Road to Murrumbateman Road is amended and named "Tallagandra Lane". DAVID ROWE, General Manager, Yass Valley Council, PO Box 6, Yass NSW 2582. [7155]

# MOREE PLAINS SHIRE COUNCIL

# **Public Notices**

Proposed Sale of Land for Unpaid Rates and Charges

Notice Pursuant to Section 715 of the Local Government Act 1993 (NSW)

NOTICE is hereby given by Moree Plains Shire Council of the proposed sale of the following lands for unpaid rates and charges pursuant to Chapter 17, Part 2, Division 5 of the Local Government Act 1993 (NSW) at public auction:

<ol> <li>Owner/s</li> <li>Registered Interest</li> <li>Other</li> </ol>	Description of land (Lot, DP and Address)	Amount of rates and charges	Amount of all other rates and charges due and interest accrued on that sum	Total Amount due
Anthony John DENNISON     Mandy Jacqueline     DENNISON	Lot 10, DP 1035847, 65 Anne Street, Moree NSW 2400	\$1,455.03 Interest \$64.13	\$8,940.21 Interest \$549.80	\$11,009.17
Geoffrey Kenneth IRVINE     Caveat No. AE439711     by the Official Trustee in     Bankruptcy	Lot 26, Sec C, DP 11331; Lot 27A, DP 418311, 215 St George Street, Mungindi NSW 2406	\$3,028.28 Interest \$192.50	\$11,983.49 Interest \$863.98	\$16,068.25
<ol> <li>Peter Allan Charles COSSILL</li> <li>Mortgage No. AC115937 to New England Credit Union</li> </ol>	Lot 2, Sec 17, DP 758706, 82 Anne Street, Moree NSW 2400	\$1,684.54 Interest \$86.82	\$15,011.05 Interest \$760.38	\$17,542.79
Dianne DAHLSTROM 1. Sid CRAIGIE 2. Mortgage No. 7377487 to Commonwealth Bank of Australia	Lot 2, DP 591468, 318 Morton Street, Moree NSW 2400	\$5,552.15 Interest \$353.14	\$13,658.46 Interest \$1011.52	\$20,575.27
1. Paul Darrin THALER	Lot 191, DP 755980, 17 McCosker Street, Boggabilla NSW 2409	\$1,331.82 Interest \$71.96	\$9910.65 Interest \$591.80	\$11,906.23
1. The Housing Commission of NSW	Lot 37, DP 235103, 11 Grace Street, Moree NSW 2400	\$5,256.13 Interest \$244.72	\$7,941.34 Interest \$458.84	\$13,901.03
Wendy Louise     CRITCHLEY     Mortgage No. AE3927     to Pepper Finance     Corporation	Lot 2, DP 211192, 6 Calgorm Street, Moree NSW 2400	\$1,337.30 Interest \$94.11	\$12,551.61 Interest \$724.80	\$14,707.82
Estate Joseph Leanard     LILLYMAN	Lot 1, DP 119268, Dover Street, Moree NSW 2400	\$0.00	\$3,125.16 Interest \$56.44	\$3,181.60
1. Hillamah Pty Ltd & Nikinba Pty Ltd	Lot 1, DP 784227, Heber Street, Moree NSW 2400	\$0.00	\$2,891.76 Interest \$188.81	\$3,080.57

1. Owner/s 2. Registered Interest 3. Other	Description of land (Lot, DP and Address)	Amount of rates and charges	Amount of all other rates and charges due and interest accrued on that sum	Total Amount due
William MOSES     Frederick MOSES	Lot 1, DP 927348, Combadello Parish Rural Properties	\$1,369.19 Interest \$103.08	\$4,723.84 Interest \$356.90	\$6,553.01
Bruce HUGGETT     Vivienne Margaret     HUGGETT	Lot 3, DP 562645, Greenbah Road, Moree NSW 2400	\$0.00	\$3,211.79 Interest \$57.28	\$ 3,269.07
1. Neil CLACK-SMITH 1. Cheryl Marea SLACK- SMITH	Lot 11, Sec 23, DP 758729, 22 Mogul Street, Mungindi NSW 2406	\$1,171.61 Interest \$72.37	\$5,822.27 Interest \$368.46	\$ 7,434.71
1. Henry McGRATH	Lot 5, Sec 6, DP 758729, 34 Walker Street, Mungindi NSW 2406	\$0.00	\$5,270.86 Interest \$201.40	\$ 5,472.26
1. Arthur Raymond BOWYER	Lot 7, DP 21125, 14 Maude Street, Moree NSW 2400	\$1,454.88 Interest \$85.89	\$8,686.28 Interest \$565.76	\$10,792.81
Benny THONG     Mortgage No. AD300260     to Commonwealth Bank of Australia	Lot 9, Sec 23, DP 758729, 19 Walgett Street, Mungindi NSW 2406	\$1,778.32 Interest \$103.95	\$7,607.12 Interest \$516.39	\$10,005.78
1. David Patrick SADLER	Lot 82, DP 755999, Goorara Parish Rural Properties	\$537.05 Interest \$21.43	\$4,549.69 Interest \$315.91	\$5,424.08
<ol> <li>Krista Stephanie         KOVACEVIC</li> <li>Mortgage No. AG643922         to Bartercard Exchange Ltd</li> </ol>	Lot 22, DP 1054859, 25 Short Street, Mungindi NSW 2406	\$0.00	\$6,740.54 Interest \$313.31	\$ 7,053.85
1. William Henry SMITH	Lot 80, DP 750518, Boomi Street, Mungindi NSW 2406	\$666.18 Interest \$43.04	\$2,950.23 Interest \$177.65	\$3,837.10
1. Tony POPOV	Lot 5, Sec 1, DP 758429, 40 Willewah Street, Garah NSW 2405	\$2,202.03 Interest \$147.72	\$1,890.61 Interest \$159.92	\$4,400.28
Alan Neil PERRY     Mortgage No. U121412     to Westpac Banking     Corporation	Lot 169, DP 755980, 62 Simpson Street, Boggabilla NSW 2409	\$5,132.65 Interest \$297.76	\$12,371.25 Interest \$491.54	\$18,293.20
<ol> <li>Rodney MARR</li> <li>Lee Ann JUDD</li> <li>Mortgage No. AC685876 to Bendigo and Adelaide Bank</li> </ol>	Lot 3, DP 206547, 186 St George Street, Mungindi NSW 2406	\$888.00 Interest \$15.50	\$15,260.89 Interest \$678.63	\$16,843.02
<ol> <li>Pappa NALLATHAMBI</li> <li>Caveat AE111778 by         Perpetual Nominees             Limited     </li> <li>Caveat AE174352 by Juno         Australia Pty Ltd     </li> </ol>	Lot 20, DP 19336, 62 Goondiwindi Street, Mungindi NSW 2406	\$2,802.42 Interest \$178.39	\$6,723.69 Interest \$491.54	\$10,196.04
1. Uri MOGILEVSKY	Lot 10, DP 258378, 86 Jones Avenue, Moree NSW 2400	\$576.10 Interest \$374.90	\$3,709.60 Interest \$523.19	\$5,183.79

1. Owner/s 2. Registered Interest 3. Other	Description of land (Lot, DP and Address)	Amount of rates and charges	Amount of all other rates and charges due and interest accrued on that sum	Total Amount due
1. Uri MOGILEVSKY	Lot 51, DP 261979, 94 Jones Avenue, Moree NSW 2400	\$0.00	\$15,335.41 Interest \$631.20	\$15,966.61
1. Graphread Pty Ltd	Lot 13, DP 826556, 80A Amaroo Drive, Moree NSW 2400	\$6,885.31 Interest \$230.83	\$13,366.06 Interest \$879.79	\$21.361.99
Kenneth James MUNRO     Wendy Louise MUNRO     Mortgage No. W573238 to     National Australia Bank	Lot 2, DP 218841, 7 Balo Street, Moree NSW 2400	\$6,885.31 Interest \$230.83	\$13,366.06 Interest \$879.79	\$21.361.99
1. Catherine HEFFERNAN	Lot 2, Sec 19, DP 758824, 40 Bingera Street, Pallamallawa NSW 2399	\$6,001.50 Interest \$382.63	\$3,612.96 Interest \$446.56	\$10,443.65
1. Tracey Lee TICEHURST	Lot 40, DP 261979, 33 Boland Drive, Moree NSW 2400	\$5,915.90 Interest \$447.09	\$11,188.63 Interest \$1077.83	\$18,629.45
NSW Trustee & Guardian     Mortgage No. Y177712 to     Aboriginal Development     Commission	Lot 60, DP 235103, 4 Krui Place, Moree NSW 2400	\$5,988.49 Interest \$446.51	\$3,646.52 Interest \$532.31	\$10,613.83

Date and Time Fixed for Proposed Sale: 16 November 2013 at 11.00am

Place of Proposed Sale: Moree Plains Shire Council Committee Room, Level 1, The Max Centre, 30 Heber Street, Moree NSW 2400

Agent (Auctioneer) Appointed for the Proposed Sale: Moree Real Estate, 82 Balo Street, Moree NSW 2400 Ph: (02) 6751 1100

Contact Person: Tim Gleeson, Email: tim@moreerealestate.com.au, Mobile: 0407 111 775

Moree Plains Shire Council requests that any persons with an interest in any of the above lands that wants to make enquiries or payment of the outstanding rates and charges (in a lump sum or by arrangement) should contact their Rates Department care of:

Email: council@mpsc.nsw.gov.au

Phone: (02) 6757 3222

Persons with an interest in any of the above lands and potential purchasers should make themselves familiar with Chapter 17, Part 2, Division 5 of the Local Government Act 1993 (NSW) and are required to make their own enquiries with respect to any land with which they are concerned.

Moree Plains Shire Council now gives express notice that:

- 1. Subject to applicable legislation, it makes no warranty, representation or guarantee with respect to any of the lands above including, but not limited to, their location, condition, accessibility to services and whether or not vacant possession will be obtained by any purchaser of same;
- 2. It expects that potential purchasers will place a cash deposit of 50% of the sale value at the time of sale;
- 3. It requires any potential purchaser to register with the Agent Appointed for Sale by close of business on 9 November 2013;
- 4. It retains absolute discretion to reject any bid by any potential purchaser (for any reason it deems fit); and
- 5. It reserves the right to negotiate terms with any potential purchaser without prejudice to its rights as a seller under applicable legislation and whether or not they have registered in accordance with 3 above.

Any potential purchaser seeking clarification or information regarding the proposed sale should direct their requests to the Appointed for the Proposed Sale.

If all rates and charges payable (including overdue rates and charges) are not paid to Moree Plains Shire Council or an arrangement satisfactory to Moree Plains Shire Council is not entered into by the rateable person before the time fixed for the sale, Moree Plains Shire Council will proceed with the sale.

DAVID ABER, General Manager, Moree Plains Shire Council, PO Box 420, Moree NSW 2400.

[7156]

Authorised to be printed TONY DUCKMANTON, Government Printer.

ISSN 0155-6320