

Government Gazette

OF THE STATE OF

NEW SOUTH WALES

Week No. 32/2013

Published under authority by Department of Premier and Cabinet Level 11, Bligh House 4-6 Bligh Street, SYDNEY NSW 2000 Phone: 9228 3120 Fax: 9372 7422 Email: nswgazette@dpc.nsw.gov.au Friday, 9 August 2013

Containing numbers 98, 99, 100 and 101 Pages 3661 – 3694

CONTENTS

Number 98

SPECIAL SUPPLEMENT	
Ministerial Resignations and	
Ministerial Appointments	3661
6	3661

Number 99

Special Supplement	
Senators' Elections Act 1903	3663

Number 100

LEGISLATION	
Online notification of the making of Statutory Instruments	3665
Official Notices	
Roads and Maritime Services	3666
Department of Trade and Investment, Regional Infrastructure and Services	3670
Primary Industries	3673
Lands	3674
Water	3686
Other Notices	3687
PRIVATE ADVERTISEMENTS (Council, Probate, Company Notices, etc)	3691

Number 101

Public Sector Notices	
Chief Executive Service – Appointment	3693

DEADLINES

Attention Advertisers . . . Government Gazette inquiry times are: Monday to Friday: 8.30 am to 4.30 pm Phone: (02) 9228 3120 Fax: (02) 9372 7422 Email: nswgazette@dpc.nsw.gov.au

GOVERNMENT GAZETTE DEADLINES

Close of business every Wednesday Except when a holiday falls on a Friday, deadlines will be altered as per advice given on this page.

Special Supplements

A Special Supplement or Extraordinary Supplement is a document which has a legal requirement to commence on a certain date and time. Release of Publication is required on the same day. The request for a Supplement is received from the department to the *Government Gazette* by telephone. The copy must be accompanied by a letter or email requesting the Supplement and signed by a Minister or Head of a Department.

NOTE: Advance notice of a Special Supplement is essential as early as possible on the day required. On Thursdays early notice is a priority and when possible notice should be given a day prior being the Wednesday.

Please Note:

• Only electronic lodgement of Gazette contributions will be accepted. If you have not received a reply confirming acceptance of your email by the close of business on that day please phone 9228 3120.

Department of Finance and Services Tenders

SUPPLIES AND SERVICES FOR THE PUBLIC SERVICE

Information in relation to the Department of Finance and Services proposed, current and awarded tenders is available on:

http://www.tenders.nsw.gov.au

SEE the Government Gazette website at: http://nsw.gov.au/gazette



SPECIAL SUPPLEMENT

Department of Premier and Cabinet, Sydney 2 August 2013

HER Excellency the Governor directs that it be notified that she has accepted the resignation of:

- The Hon. Gregory Stephen PEARCE, M.L.C., as Minister for Finance and Services, and Minister for the Illawarra; and
- The Honourable Andrew James CONSTANCE, M.P., as Minister for Ageing, and Minister for Disability Services.

By Her Excellency's Command,

BARRY O'FARRELL, M.P., Premier

HER Excellency the Governor has been pleased to appoint:

- The Hon. Andrew James CONSTANCE, M.P., as Minister for Finance and Services; and
- The Hon. John George AJAKA, M.L.C., as Minister for Ageing, Minister for Disability Services, and Minister for the Illawarra.

By Her Excellency's Command,

BARRY O'FARRELL, M.P., Premier ISSN 0155-6320

Authorised to be printed TONY DUCKMANTON, Government Printer.



Government Gazette

OF THE STATE OF

NEW SOUTH WALES

Number 99

Monday, 5 August 2013

Published under authority by the Department of Premier and Cabinet

SPECIAL SUPPLEMENT

SENATORS' ELECTIONS ACT 1903

Order Under Section 3

WHEREAS in section 3 of the Senators' Elections Act 1903, it is provided that, for the purpose of elections of Senators for New South Wales of the Parliament of the Commonwealth, the Governor may, from time to time, by Order published in the *New South Wales Government Gazette*, fix the dates for the issue of the writ; the close of the electoral rolls; the nomination of the candidates; the polling; and the return of the writ: NOW, therefore, I Professor MARIE BASHIR, Companion of the Order of Australia, Commander of the Royal Victorian Order, Governor of the State of New South Wales, with the advice of the Executive Council, and pursuant to the provisions of section 3 of the said Act, do, by this Order, fix the following dates for the undermentioned purposes, viz.,

The issue of the writ	
The close of the electoral rolls	
The nomination of the candidates	
The polling	
The return of the writ	no later than 13 November 2013

GIVEN under my hand and seal this fifth day of August in the year of Our Lord, two thousand and thirteen.

MARIE BASHIR, Governor

By Her Excellency's Command,

BARRY O'FARRELL, M.P., Premier ISSN 0155-6320

Authorised to be printed TONY DUCKMANTON, Government Printer.





NEW SOUTH WALES

Number 100

Friday, 9 August 2013

Published under authority by the Department of Premier and Cabinet

LEGISLATION

Online notification of the making of statutory instruments

Week beginning 29 July 2013

THE following instruments were officially notified on the NSW legislation website (www.legislation.nsw.gov.au) on the dates indicated:

Proclamations commencing Acts

Local Land Services Act 2013 No 51 (2013-407) — published LW 2 August 2013

Regulations and other statutory instruments

Allocation of the Administration of Acts 2013 (No 3—Amendment) (2013-415) — published LW 2 August 2013 First State Superannuation Amendment (Employers) Order 2013 (2013-402) — published LW 31 July 2013 Public Sector Employment and Management (Housing) Order 2013 (2013-416) — published LW 2 August 2013 Road Transport (Vehicle Registration) Amendment (Heavy Vehicles) Regulation 2013 (2013-406) published LW 1 August 2013

State Authorities Non-contributory Superannuation Amendment (Employers) Order 2013 (2013-403) — published LW 31 July 2013

State Authorities Superannuation Amendment (Employers) Order 2013 (2013-404) — published LW 31 July 2013 Superannuation Amendment (Employers) Order 2013 (2013-405) — published LW 31 July 2013

Environmental Planning Instruments

Bega Valley Local Environmental Plan 2013 (2013-408) — published LW 2 August 2013 Blacktown Local Environmental Plan 1988 (Amendment No 235) (2013-409) — published LW 2 August 2013 Cessnock Local Environmental Plan 2011 (Amendment No 4) (2013-410) — published LW 2 August 2013 North Sydney Local Environmental Plan 2013 (2013-411) — published LW 2 August 2013 Sutherland Shire Local Environmental Plan 2006 (Amendment No 15) (2013-412) — published LW 2 August 2013

The Hills Local Environmental Plan 2012 (Amendment No 4) (2013-413) — published LW 2 August 2013 Wyong Local Environmental Plan 1991 (Amendment No 188) (2013-414) — published LW 2 August 2013

OFFICIAL NOTICES

Roads and Maritime Services

ROAD TRANSPORT ACT 2013

Order Fixing Fees

I, PETER DUNCAN, Chief Executive of Roads and Maritime Services, pursuant to Clause 102 of the Road Transport (General) Regulation 2013, do by this Order fix the fees set out in the Schedule to this Order in respect of the services shown adjacent to them.

This Order takes effect on and from 1 July 2013.

Note: This Order replaces the Order published in *New South Wales Government Gazette* No. 73 of 21 June 2013, at page 2514.

PETER DUNCAN, Chief Executive, Roads and Maritime Services

SCHEDULE

Services	\$
Fee for the issue of an individual or organisational mobility parking scheme authority (except where the applicant is an eligible pensioner)	\$38 per authority
Fee for the issue of a temporary mobility parking scheme authority (except where the applicant is an eligible pensioner)	\$13 per authority
Fee for the issue of a replacement mobility parking scheme authority (except where the applicant is an eligible pensioner in items (a) to (d) below)	\$13 per authority
Fee for the issue of a replacement mobility parking scheme authority where the applicant is an eligible pensioner in items (a) to (d) below	\$6 per authority

In this Schedule, an eligible pensioner means a person:

- (a) who is entitled to hold any of the following cards issued by the Commonwealth:
 - (i) a card known as a pensioner concession card,
 - (ii) a card known as a gold repatriation health card that is embossed with TPI, EDA, WAR WIDOW or WAR WIDOWER,

Note: TPI refers to totally and permanently incapacitated and EDA refers to extreme disablement adjustment. (iii) a card prescribed by the regulations as being equivalent to any of those cards, or

- (b) who is entitled to receive, in respect of any injury or disease, a pension, or other amount, approved by the Authority that is payable under the Veterans' Entitlements Act 1986 of the Commonwealth or the Military Rehabilitation and Compensation Act 2004 of the Commonwealth, or
- (c) who is a war widow or war widower (within the meaning of section 5E of the Veterans' Entitlements Act 1986 of the Commonwealth), or
- (d) who is under 16 years of age and named as a dependant on the current New South Wales Pensioner Concession Card in (a) above, or
- (e) who is under 16 years of age and holds a current New South Wales Centrelink Health Care Card.

ROAD TRANSPORT (VEHICLE AND DRIVER MANAGEMENT) ACT 2005

Notice under Clause 20 the Road Transport (Mass, Loading and Access) Regulation 2005

SINGLETON COUNCIL, pursuant to Clause 20 of the Road Transport (Vehicle and Driver Management) Act 2005. hereby amend the Class 2 B-Double Notice 2010, as published in the *New South Wales Government Gazette* No. 108 on 27 August 2010, at pages 4033 to 4284, as set out in the Schedule of this notice.

Dated: 6th August 2013.

L. HYAM, General Manager, Singleton Council (by delegation from the Minister for Roads)

SCHEDULE

1. Citation

This Notice may be cited as Singleton Council Class 2 B-Double Route Notice No. 1/2013.

2. Commencement

This Notice takes effect on the date of gazettal.

3. Effect

This Notice remains in force until 1st September 2015, unless it is amended or repealed earlier.

4. Application

This Notice applies to those Class 2 B-Double vehicles which comply with Schedule 1 of the Road Transport (Mass, Loading and Access) Regulation 2005 and Schedule 2 of the Road Transport (Vehicle Registration) Regulation 2007.

5. Route

Insert the following route into the Table at Appendix 1 under the heading Singleton Council.

Туре	Road Name	Starting Point	Finishing Point	Conditions
25.	Rixs Creek Lane, Rixs Creek.	New England Highway (HW9).	Entry to Lot 253, DP 752455 (Rixs Creek Mine).	No right turn from Rixs Creek Lane into the New England Highway.

ROADS ACT 1993

Order - Sections 46, 49, 54 and 67

Greater Hume Shire Council area

Dedication of Land as Public Road and Declaration as a Controlled Access Road of part of the Hume Highway at Mullengandra

I, the Minister for Roads, pursuant to Sections 46, 49, 54 and 67 of the Roads Act, 1993, by this order -

- 1. dedicate as public road the land described in Schedules 1 and 2 under;
- 2. declare to be a main road the said public road described in Schedule 2 and the public road described in Schedule 3 under;
- 3. declare to be a controlled access road the said main road described in Schedules 2 and 3;
- 4. declare that access to the said controlled access road is restricted; and
- 5. specify in Schedule 4 under, the points along the controlled access road at which access may be gained to or from other public roads.

HON DUNCAN GAY MLC MINISTER FOR ROADS AND PORTS

SCHEDULE 1

ALL those pieces or parcels of land situated in the Greater Hume Shire Council area, Parishes of Yambla and Mullengandra and County of Goulburn, shown as:

Lot 87 Deposited Plan 1160669;

Lot 33 Deposited Plan 1125683; and

Lot 21 Deposited Plan 1150298.

The above Lots are shown in RMS Plan 0002 186 AC 4021.

SCHEDULE 2

ALL those pieces or parcels of land situated in the Greater Hume Shire Council area, Parishes of Yambla and Mullengandra and County of Goulburn, shown as:

Lot 78 Deposited Plan 1160669;

Lot 13 Deposited Plan 1127906;

Lots 22 and 23 Deposited Plan 1150298; and

Lots 16 and 17 Deposited Plan 1110642.

The above Lots are shown in RMS Plan 0002 186 AC 4021.

SCHEDULE 3

ALL those pieces or parcels of land situated in the Greater Hume Shire Council area, Parish of Mullengandra and County of Goulburn, shown as:

Lots 25 to 28 inclusive Deposited Plan 1125683;

Lot 61 Deposited Plan 1001471;

Lot 24 Deposited Plan 1150298; and

Lots 101 and 102 RMS Plan 0002 186 AC 4021.

The above Lots are all shown in RMS Plan 0002 186 AC 4021.

SCHEDULE 4

Between the points A and B; and

between the points C and D; all shown in RMS Plan 0002 186 AC 4021.

(RMS Papers: SF2013/80465)

ROADS ACT 1993

LAND ACQUISITION (JUST TERMS COMPENSATION) ACT 1991

Notice of Compulsory Acquisition of Land at Dunmore in the Shellharbour City Council area

Roads and Maritime Services by its delegate declares, with the approval of Her Excellency the Governor, that the land described in the schedule below is acquired by compulsory process under the provisions of the Land Acquisition (Just Terms Compensation) Act 1991 for the purposes of the Roads Act 1993.

T D Craig Manager, Compulsory Acquisition & Road Dedication Roads and Maritime Services

SCHEDULE

ALL that piece or parcel of land situated in the Shellharbour City Council area, Parish of Terragong and County of Camden, shown as Lot 14 Deposited Plan 1133804, being the whole of the land in Certificate of Title 14/1133804.

The land is said to be in the possession of Rail Corporation New South Wales.

(RMS Papers: SF2013/139058; RO 1/401.1507)

Department of Trade and Investment, Regional Infrastructure and Services

COAL MINE HEALTH AND SAFETY ACT 2002

Instrument of Appointment

I, BRAD MULLARD, Executive Director, Mineral Resources, Department of Trade and Investment, Regional Infrastructure and Services, pursuant to section 145(1)(b) of the Coal Mine Health and Safety Act 2002, hereby appoint Michael John CUNNION as an Inspector.

Dated this 6th day of August 2013.

BRAD MULLARD, Acting Executive Director, Mineral Resources, Department of Trade and Investment, Regional Infrastructure and Services (under subdelegation from Director-General of authority delegated by Minister for Resources and Energy)

COAL MINE HEALTH AND SAFETY ACT 2002

Instrument of Appointment

I, BRAD MULLARD, Executive Director, Mineral Resources, Department of Trade and Investment, Regional Infrastructure and Services, pursuant to section 145(1)(d) of the Coal Mine Health and Safety Act 2002 (the Act), hereby appoint as an Investigator the person named in Column 1 of the Schedule below, subject to the limitation of functions specified in Column 2 of the Schedule opposite the person's name.

SCHEDULE

Column 1	Column 2
Name of Person	Limitation of Functions
Cherie BUNT.	The person appointed is not to have any function under section 150 of the Act.

Dated this 29th day of July 2013.

BRAD MULLARD, Executive Director, Mineral Resources, Department of Trade and Investment, Regional Infrastructure and Services (under subdelegation from Director-General of authority delegated by the Minister)

MINE HEALTH AND SAFETY ACT 2004

Instrument of Appointment

I, BRAD MULLARD, Executive Director, Mineral Resources, Department of Trade and Investment, Regional Infrastructure and Services, pursuant to section 127(1)(d) of the Mine Health and Safety Act 2004 (the Act), hereby appoint as an Investigator the person named in Column 1 of the Schedule below, subject to the limitation of functions specified in Column 2 of the Schedule opposite the person's name.

Column 1	Column 2
Name of Person	Limitation of Functions
Cherie BUNT.	The person appointed is not to have any function under section 131 of the Act.

Dated this 29th day of July 2013.

BRAD MULLARD, Executive Director, Mineral Resources, Department of Trade and Investment, Regional Infrastructure and Services (in exercise of the Minister's function under section 127(1)(d), delegated with authority to sub-delegate to the Director-General of the Department of Trade and Investment, Regional Infrastructure and Services, under section 182, and subdelegated under section 184(2))

MINING ACT 1992

Instrument of Appointment

I, BRAD MULLARD, Executive Director, Mineral Resources, Department of Trade and Investment, Regional Infrastructure and Services, pursuant to section 361 of the Mining Act 1992, appoint Stephen James ORR as an inspector for the purpose of that Act.

Dated this 29th day of July 2013.

BRAD MULLARD, Executive Director, Mineral Resources, Department of Trade and Investment, Regional Infrastructure and Services (under delegation)

MINING ACT 1992

Instrument of Appointment

I, BRAD MULLARD, Executive Director, Mineral Resources, Department of Trade and Investment, Regional Infrastructure and Services, pursuant to section 361 of the Mining Act 1992, appoint Cherie BUNT as an inspector for the purpose of that Act.

Dated this 29th day of July 2013.

BRAD MULLARD, Executive Director, Mineral Resources, Department of Trade and Investment, Regional Infrastructure and Services (under delegation)

MINERAL RESOURCES

NOTICE is given that the following applications have been received:

EXPLORATION LICENCE APPLICATIONS

(T13-1119)

No. 4857, SILVER CITY MINERALS LIMITED (ACN 130 933 309), area of 8 units, for Group 1, dated 2 August 2013. (Broken Hill Mining Division).

(T13-1120)

No. 4858, SOC2 PTY LTD (ACN 158 331 296), area of 100 units, for Group 1, dated 2 August 2013. (Inverell Mining Division).

(T13-1121)

No. 4859, SOC2 PTY LTD (ACN 158 331 296), area of 100 units, for Group 1, dated 2 August 2013. (Armidale Mining Division).

(T13-1122)

No. 4860, CTK CONSTRUCTIONS PTY LTD (ACN 001 889 836), area of 4 units, for Group 2, dated 2 August 2013. (Coffs Harbour Mining Division).

MINING LEASE APPLICATIONS

(13-2052)

No. 452, ASTON COAL 2 PTY LTD (ACN 139 472 567), ICRA MC PTY LTD (ACN 147657074) and J-POWER AUSTRALIA PTY LTD (ACN 002 307 682), area of about 232.02 hectares, to mine for coal, dated 30 May 2013. (Armidale Mining Division).

The Hon. CHRIS HARTCHER, M.P., Minister for Resources and Energy

NOTICE is given that the following applications have been granted:

EXPLORATION LICENCE APPLICATIONS

(T13-1003)

No. 4744, now Exploration Licence No. 8133, LACHLAN METALS PTY LTD (ACN 163 580 603), Counties of King and Murray, Map Sheet (8727, 8728), area of 100 units, for Group 1, dated 8 July 2013, for a term until 8 July 2015.

(T13-1023)

No. 4763, now Exploration Licence No. 8143, BROKEN HILL PROSPECTING LIMITED (ACN 003 453 503), County of Yancowinna, Map Sheet (7133), area of 4 units, for Group 1, dated 26 July 2013, for a term until 26 July 2015.

> The Hon. CHRIS HARTCHER, M.P., Minister for Resources and Energy

NOTICE is given that the following application has been refused:

EXPLORATION LICENCE APPLICATION

(T11-0102)

No. 4222, Anthony Gilbert MARTIN, County of Auckland, Map Sheet (8723, 8823). Refusal took effect on 6 May 2011.

> The Hon. CHRIS HARTCHER, M.P., Minister for Resources and Energy

NOTICE is given that the following applications have been withdrawn:

EXPLORATION LICENCE APPLICATION

(T13-1051)

No. 4791, ALKANE RESOURCES LTD (ACN 000 689 216), County of Wellington, Map Sheet (8731, 8732). Withdrawal took effect on 5 August 2013.

MINING LEASE APPLICATION

(T11-0122)

Orange No. 401, WESTLIME PTY LIMITED (ACN 090 152 828), Parish of Nelungalong, County of Ashburnham, (8431-1-S). Withdrawal took effect on 19 July 2013.

The Hon. CHRIS HARTCHER, M.P., Minister for Resources and Energy

NOTICE is given that the following applications for renewal have been received:

(05-0210)

Exploration Licence No. 6459, SCORPIO RESOURCES PTY LTD (ACN 109 158 769), area of 25 units. Application for renewal received 5 August 2013.

(12-0043)

Exploration Licence No. 6854, EMX EXPLORATION PTY LTD (ACN 139 612 427), area of 20 units. Application for renewal received 31 July 2013.

(T11-0094)

Exploration Licence No. 7825, GFM EXPLORATION PTY LTD (ACN 150 033 042), area of 35 units. Application for renewal received 1 August 2013.

The Hon. CHRIS HARTCHER, M.P., Minister for Resources and Energy

RENEWAL OF CERTAIN AUTHORITIES

NOTICE is given that the following authorities have been renewed:

(T00-0185)

Exploration Licence No. 5830, ALKANE RESOURCES LTD (ACN 000 689 216), County of Narromine, Map Sheet (8532), area of 4 units, for a further term until 4 April 2016. Renewal effective on and from 31 July 2013.

(04-0534)

Exploration Licence No. 6328, GOLD FIELDS AUSTRALASIA PTY LTD (ACN 087 624 600) and CLANCY EXPLORATION LIMITED (ACN 105 578 756), County of Lincoln, Map Sheet (8633, 8733), area of 14 units, for a further term until 24 October 2015. Renewal effective on and from 31 July 2013.

(05-0155)

Exploration Licence No. 6521, RENISON COAL PTY LTD (ACN 100 163 942), Counties of Arrawatta and Gough, Map Sheet (9138), area of 9840 hectares, for a further term until 9 March 2014. Renewal effective on and from 2 July 2014.

(06-0097)

Exploration Licence No. 6616, GLENELLA QUARRY PTY LTD (ACN 117 019 155), Counties of Bathurst, Forbes, King and Monteagle, Map Sheet (8630), area of 10 units, for a further term until 22 August 2014. Renewal effective on and from 1 August 2013.

(06-4147)

Exploration Licence No. 6727, RAPTOR MINERALS LIMITED (ACN 101 168 343), Counties of Killara and Landsborough, Map Sheet (7736, 7836), area of 20 units, for a further term until 5 March 2016. Renewal effective on and from 31 July 2013.

(T11-0062)

Exploration Licence No. 7885, M. A. ROCHE GROUP PTY LTD (ACN 060 536 441), Counties of Dudley and Raleigh, Map Sheet (9436), area of 13 units, for a further term until 12 January 2015. Renewal effective on and from 2 August 2013.

The Hon. CHRIS HARTCHER, M.P., Minister for Resources and Energy

NOTICE is given that the following application has been received:

REQUEST FOR CANCELLATION OF AUTHORITY

(T12-1056)

Exploration Licence No. 7983, GFM EXPLORATION PTY LTD (ACN 150 033 042), County of Wallace, Map Sheet (8624, 8625), area of 14 units. Application for cancellation was received on 2 August 2013.

The Hon. CHRIS HARTCHER, M.P., Minister for Resources and Energy

NOTICE is given that the following application has been received:

REQUEST FOR CANCELLATION OF AUTHORITY

(T97-1270)

Mining Lease No. 1527, WILSON GEMS & INVESTMENTS PTY LTD (ACN 001 155 755), County of Gough, Map Sheet (9238-4-S) area of 162 hectares. Application for cancellation was received on 15 June 2013.

The Hon. CHRIS HARTCHER, M.P., Minister for Resources and Energy

PRIMARY INDUSTRIES

ANIMAL DISEASES AND ANIMAL PESTS (EMERGENCY OUTBREAKS) ACT 1991

Appointments under Section 66

Deputy Chief Veterinary Officers

I, RICHARD FREDERICK SHELDRAKE, AM, Director General of the Department of Primary Industries, with the delegated authority of the Director-General of the Department of Trade and Investment, Regional Infrastructure and Services pursuant to section 67(2) of the Animal Diseases and Animal Pests (Emergency Outbreaks) Act1991 ("the Act") and pursuant to section 66 (1) of the Act hereby:

- 1. Revoke the following appointments:
 - (a) the appointment of Marilyn EVERS as a Deputy Chief Veterinary Officer dated 15 October 2010 and published in *New South Wales Government Gazette* No. 122 on 22 October 2010, at page 5291; and
 - (b) the appointment of the person who from time to time occupies the position of Manager, Animal Health Programs and Field Veterinary Services within the Department of Industry and Investment as a Deputy Chief Veterinary Officer dated 15 October 2010 and published in *New South Wales Government Gazette* No. 122 on 22 October 2010, at page 5291; and
 - (c) any appointment revived as a result of these revocations.
- 2. Appoint the officers employed in the Department who from time to time hold, occupy or perform the functions of:
 - (a) Manager, Animal Biosecurity Strategy & Standards; and
 - (b) Manager, Animal Biosecurity Services & Response,

as Deputy Chief Veterinary Officers for the purposes of the Act.

Pursuant to section 66 (2) of the Act the persons appointed as Deputy Chief Veterinary Officers pursuant to paragraph 2 of this instrument of appointment may exercise the functions of the Chief Veterinary Officer on any terms and in all circumstances.

Dated this 2nd day of August 2013.

R. F. SHELDRAKE, AM, Director General, Department of Primary Industries (an office within the Department of Trade and Investment, Regional Infrastructure and Services)

9 August 2013

LANDS

ARMIDALE CROWN LANDS OFFICE 108 Faulkner Street (PO Box 199A), Armidale NSW 2350 Phone: (02) 6770 3100 Fax (02) 6771 5348

NOTICE OF ADDITIONAL PURPOSE PURSUANT TO SECTION 34A(2)(B) OF THE CROWN LANDS ACT 1989

PURSUANT to section 34A(2)(b) of the Crown Lands Act 1989, the Crown reserve specified in Column 2 of the Schedule is to be occupied for the additional purpose specified in Column 1 of the Schedule.

> ANDREW STONER, M.P., Minister for Regional Infrastructure and Services

SCHEDULE

Column 1

Column 2 Reserve No.: 754

Grazing (Relevant Interest – Section 34A – Licence RI 385076). Reserve No.: 754861. Public Purpose: Future public requirements. Notified: 29 June 2007. File No.: 13/11255.

OFFICIAL NOTICES

NOTICE OF ADDITIONAL PURPOSE PURSUANT TO SECTION 34A(2)(B) OF THE CROWN LANDS ACT 1989

PURSUANT to section 34A(2)(b) of the Crown Lands Act 1989, the Crown reserve specified in Column 2 of the Schedule is to be occupied for the additional purpose specified in Column 1 of the Schedule.

ANDREW STONER, M.P., Minister for Regional Infrastructure and Services

SCHEDULE

Column 1

Grazing (Relevant Interest – Section 34A – Licence RI 514202). *Column 2* Reserve No.: 1013432. Public Purpose: Future public requirements. Notified: 22 June 2007. File No.: 13/09643.

REVOCATION OF RESERVATION OF CROWN LAND

PURSUANT to section 90 of the Crown Lands Act 1989, the reservation of Crown land specified in Column 1 of the Schedule hereunder, is revoked to the extent specified opposite thereto in Column 2 of the Schedule.

> ANDREW STONER, M.P., Minister for Regional Infrastructure and Services

SCHEDULE

Column 1

Land District: Dubbo. Local Government Area: Dubbo. Locality: Brocklehurst. Reserve No.: 754328. Public Purpose: Future public requirements. Notified: 29th June 2007. File No.: DB89 H 49. *Column 2* Lot: 168. DP No.: 722841. Parish: Terramungamine. County: Lincoln. An area of about 1.085 hectares.

NOTIFICATION OF CLOSING OF A ROAD

IN pursuance of the provisions of the Roads Act 1993, the road hereunder described is closed and the lands comprised therein cease to be public road and the rights of passage and access that previously existed in relation to the road is extinguished. Upon closing, title to the land, comprising the former public road, vests in the body specified in the Schedule hereunder.

ANDREW STONER, M.P., Minister for Regional Infrastructure and Services

Description

Parish – Terramungamine; County – Lincoln; Land District – Dubbo; L.G.A. – Dubbo

Road Closed: Road located within Lot 168, DP 722841 as identified in the plan of DP 722841.

File No.: DB89 H 49.

Schedule

On closing, the land identified as road within Lot 168, DP 1186630 is vested in the State of New South Wales as Crown land.

NEW SOUTH WALES GOVERNMENT GAZETTE No. 100

GRAFTON OFFICE 49-51 Victoria Street, Grafton NSW 2460 (PO Box 2185, Dangar NSW 2309) Phone: 1300 886 235 Fax: (02) 6642 5375

NOTIFICATION OF CLOSING OF A ROAD

IN pursuance of the provisions of the Roads Act 1993, the road hereunder described is closed and the lands comprised therein cease to be public road and the rights of passage and access that previously existed in relation to the road is extinguished. Upon closing, title to the land, comprising the former public road, vests in the body specified in the Schedule hereunder.

> ANDREW STONER, M.P., Minister for Regional Infrastructure and Services

> > Description

Parish – Tyalgum; County – Rous; Land District – Murwillumbah; L.G.A. – Tweed

Road Closed: Lot 1, DP 1166486.

File No.: GF05 H 942.

Schedule

On closing, the land within Lot 1, DP 1166486 remains vested in the State of New South Wales as Crown land.

Description

Parish – Muttama; County – Baradine; Land District – Narrabri; L.G.A. – Walgett

Road Closed: Lot 1, DP 1186991.

File No.: ME07 H 91.

Schedule

On closing, the land within Lot 1, DP 1186991 remains vested in the State of New South Wales as Crown land.

Description

Parish – Billinudgel; County – Rous; Land District – Murwillumbah; L.G.A. – Byron

Road Closed: Lots 1-2, DP 1187038.

File No.: GF05 H 789.

Schedule

On closing, the land within Lots 1-2, DP 1187038 remains vested in the State of New South Wales as Crown land.

APPOINTMENT OF TRUST BOARD MEMBERS

PURSUANT to section 93 of the Crown Lands Act 1989, the persons whose names are specified in Column 1 of the Schedule hereunder, are appointed for the terms of office specified, as members of the trust board for the reserve trust specified opposite thereto in Column 2, which has been established and appointed as trustee of the reserve referred to opposite thereto in Column 3 of the Schedule.

> ANDREW STONER, M.P., Minister for Regional Infrastructure and Services

> > Column 3

SCHEDULE

Column 1 Column 2 Elaine Mary Dirawong SAUNDERS Reserve Trust. (re-appointment). Neville David BOFINGER (new member). Ronald Leslie DOYLE (re-appointment). Gordon Richard GATES (re-appointment). Trevor Francis WALSH (new member). George Andrew HENDERSON (re-appointment). Elena Cambridge MARTY (re-appointment).

Reserve No.: 140012. Public Purpose: Conservation of aboriginal heritage, preservation of native flora, preservation of fauna and public recreation. Notified: 9 January 1987. File No.: 08/0981.

Term of Office

For a term commencing the date of this notice and expiring 8 August 2018.

MAITLAND OFFICE 141 Newcastle Road, East Maitland NSW 2323 (PO Box 2215, Dangar NSW 2309) Phone: (02) 1300 886 235 Fax: (02) 4934 2252

ESTABLISHMENT OF RESERVE TRUST

PURSUANT to section 4 of the Commons Management Act 1989, the reserve trust specified in Column 1 of the Schedule hereunder, is established under the name in that Column and is appointed as trustee of the reserves specified opposite thereto in Column 2 of the Schedule.

ANDREW STONER, M.P., Minister for Regional Infrastructure and Services

SCHEDULE

Column 1 Glennies Creek Common Trust. Column 2 Reserves Nos: 1027028 and 1027048. Public Purpose: Rural services. Notified: 16 April 2010. File No.: MD95 R 5-002.

APPOINTMENT OF ADMINISTRATOR TO MANAGE A RESERVE TRUST

PURSUANT to section 5 (1), Commons Management Act 1989, the person specified in Column 1 of the Schedule hereunder, is appointed as administrator for the term also specified, of the reserve trust specified opposite thereto in Column 2, which is trustee of the reserves referred to in Column 3 of the Schedule.

ANDREW STONER, M.P., Minister for Regional Infrastructure and Services

SCHEDULE

Column 1	Column 2	Column 3
Kathleen	Glennies Creek	Reserves Nos: 1027028 and
OLDMAN.	Common Trust.	1027048.
		Public Purpose: Rural
		services.
		Notified: 16 April 2010.
		File No.: MD95 R 5-002.

For a term commencing 9 August 2013 and expiring 8 November 2013.

ROADS ACT 1993

Dedication of Crown Land as Public Road

IN pursuance of the provisions of section 12 of the Roads Act 1993, the Crown land specified hereunder in Schedule 1 is dedicated as public road under the control of the Roads Authority specified in Schedule 2, as from the date of publication of this notice.

> ANDREW STONER, M.P., Minister for Regional Infrastructure and Services

SCHEDULE 1

Parish of Rowan; County of Durham; Land District of Maitland; L.G.A. of Muswellbrook

Land Dedicated: Lots 271 and 272, DP 1065478.

SCHEDULE 2

Roads Authority: Muswellbrook Shire Council.

Council Reference: 593.045.

File No.: MD04 H 111.

Note: Part Reseve 752484 for future public requirements, notified 29 June 2007 (Folios 4182 and 4193), over Lots 271 and 272, DP 1065478, is auto revoked.

OFFICIAL NOTICES

NEWCASTLE OFFICE 437 Hunter Street, Newcastle NSW 2300 (PO Box 2185, Dangar NSW 2309) Phone: (02) 1300 052 637 Fax: (02) 4925 3517

NOTIFICATION OF CLOSING OF A ROAD

IN pursuance of the provisions of the Roads Act 1993, the road hereunder described is closed and the lands comprised therein cease to be public road and the rights of passage and access that previously existed in relation to the road is extinguished. Upon closing, title to the land, comprising the former public road, vests in the body specified in the Schedule hereunder.

ANDREW STONER, M.P.,

Minister for Regional Infrastructure and Services

Description

Parish – Bell; County – Ashburnham; Land District – Molong; L.G.A. – Cabonne

Road Closed: Lot 1, DP 1187109.

File No.: CL/00762.

Schedule

On closing, the land within Lot 1, DP 1187109 remains vested in the State of New South Wales as Crown land.

Description

Parish – Methul; County – Bourke; Land District – Wagga Wagga; L.G.A. – Coolamon

Road Closed: Lot 5, DP 1186265.

File No.: WA05 H 251.

Schedule

On closing, the land within Lot 5, DP 1186265 remains vested in the State of New South Wales as Crown land.

Description

Parish – Osborne; County – Urana; Land District – Urana; L.G.A. – Lockhart

Road Closed: Lot 1, DP 1187127.

File No.: WA05 H 164.

Schedule

On closing, the land within Lot 1, DP 1187127 remains vested in the State of New South Wales as Crown land.

Description

Parish – Cookamidgera; County – Ashburnham; Land District – Forbes; L.G.A. – Parkes

Road Closed: Lot 1, DP 1187077 (subject to easement created by Deposited Plan DP 1187077).

File No.: CL/00653.

Schedule

On closing, the land within Lot 1, DP 1187077 remains vested in the State of New South Wales as Crown land.

Description

Parish – Blenheim; County – Westmoreland; Land District – Bathurst; L.G.A. – Oberon

Road Closed: Lot 2, DP 1178561 (subject to easement created by Deposited Plan 1178561).

File No.: CL/00657:JT.

Schedule

On closing, the land within Lot 2, DP 1178561 remains vested in the State of New South Wales as Crown land.

Description

Parish – Methul; County – Bourke; Land District – Wagga Wagga; L.G.A. – Coolamon

Road Closed: Lots 6-7, DP 1186265.

File No.: WA05 H 251.

Schedule

On closing, the land within Lots 6-7, DP 1186265 remains vested in the State of New South Wales as Crown land.

Description

Parish – Goimbla; County – Ashburnham; Land District – Molong; L.G.A. – Cabonne

Road Closed: Lot 1, DP 1186826.

File No.: CL/00852.

Schedule

On closing, the land within Lot 1, DP 1186826 remains vested in the State of New South Wales as Crown land.

Description

Parish – Hay; County – Northumberland; Land District – Maitland; L.G.A. – Cessnock

Road Closed: Lot 4, DP 1185000 (subject to rights of carriageway created by Deposited Plan 1185000).

File No.: 10/16201.

Schedule

On closing, the land within Lot 4, DP 1185000 remains vested in the State of New South Wales as Crown land.

Description

Parishes – Methul and Brangalgan; County – Bourke; Land District – Wagga Wagga; L.G.A. – Coolamon

Road Closed: Lot 3, DP 1186265.

File No.: 12/06590.

Schedule

On closing, the land within Lot 3, DP 1186265 remains vested in the State of New South Wales as Crown land.

Description

Parishes – Brangalgan and Methul; County – Bourke; Land District – Wagga Wagga; L.G.A. – Coolamon

Road Closed: Lots 1-2, DP 1186265 (subject to easement created by Deposited Plan DP 1186265).

File No.: 12/06599.

Schedule

On closing, the land within Lots 1-2, DP 1186265 remains vested in the State of New South Wales as Crown land.

Description

Parishes – Boorongagil and Jingerangle; County – Bland; Land District – Grenfell; L.G.A. – Bland

Road Closed: Lots 3-4, DP 1182378.

File No.: 11/13205.

Schedule

On closing, the land within Lots 3-4, DP 1182378 remains vested in the State of New South Wales as Crown land.

Description

Parish – Nimmitabel; County – Wellesley; Land District – Cooma; L.G.A. – Cooma-Monaro

Road Closed: Lots 1-2, DP 1180471 (subject to easement for transmission line and right of carriageway created by Deposited Plan 1180471).

File No.: 12/03805:AD.

Schedule

On closing, the land within Lots 1-2, DP 1180471 remains vested in the State of New South Wales as Crown land.

Description

Parish – Hay; County – Northumberland; Land District – Maitland; L.G.A. – Cessnock

Road Closed: Lot 1, DP 1186934.

File No.: 12/04688:NB.

Schedule

On closing, the land within Lot 1, DP 1186934 remains vested in the State of New South Wales as Crown land.

Description

Parish – Munderoo; County – Selwyn; Land District – Tumbarumba; L.G.A. – Tumbarumba

Road Closed: Lot 1, DP 1187477.

File No.: 12/04809:NB.

Schedule

On closing, the land within Lot 1, DP 1187477 remains vested in the State of New South Wales as Crown land.

NOWRA OFFICE 5 O'Keefe Avenue (PO Box 309), Nowra NSW 2541 Phone: (02) 4428 9100 Fax: (02) 4421 2172

NOTIFICATION OF CLOSING OF A ROAD

IN pursuance of the provisions of the Roads Act 1993, the road hereunder described is closed and the lands comprised therein cease to be public road and the rights of passage and access that previously existed in relation to the road is extinguished. Upon closing, title to the land, comprising the former public road, vests in the body specified in the Schedule hereunder.

> ANDREW STONER, M.P., Minister for Regional Infrastructure and Services

> > Description

Parishes – Rugby and Ware; County – King; Land District – Boorowa; L.G.A. – Boorowa

Road Closed: Lot 4, DP 1186361 (subject to easement for access created by Deposited Plan 1186361).

File No.: 12/05893.

Schedule

On closing, the land within Lot 4, DP 1186361 remains vested in the State of New South Wales as Crown land.

SYDNEY METROPOLITAN OFFICE Level 12, Macquarie Tower, 10 Valentine Avenue, Parramatta 2150 (PO Box 3935, Parramatta NSW 2124) Phone: (02) 8836 5300 Fax: (02) 8836 5365

NOTICE OF ADDITIONAL PURPOSE PURSUANT TO SECTION 34A(2)(B) OF THE CROWN LANDS ACT 1989

PURSUANT to section 34A(2)(b) of the Crown Lands Act 1989, the Crown reserve specified in Column 2 of the Schedule is to be occupied for the additional purpose specified in Column 1 of the Schedule.

ANDREW STONER, M.P., Minister for Regional Infrastructure and Services

Column 2

SCHEDULE

Column 1

Site Investigation (Relevant Interest – Section 34A – Licence RI 517544). Reserve No.: 1031728. Public Purpose: Environmental protection, community purposes, government purposes, heritage purposes and public recreation.

Notified: 4 March 2011. Public Purpose: Access and public recreation. Notified: 24 February 2012. File No.: 13/11556.

TAMWORTH OFFICE 25-27 Fitzroy Street (PO Box 535), Tamworth NSW 2340 Phone: (02) 6764 5100 Fax: (02) 6766 3805

WITHDRAWAL OF RESERVE FROM CONTROL OF LIVESTOCK HEALTH AND PEST AUTHORITY

PURSUANT to section 86(1) of the Rural Lands Protection Act 1998, the Part reserve specified in Column 1 of the Schedule hereunder, is withdrawn from the control of the authority specified opposite thereto in Column 2 of the Schedule.

> ANDREW STONER, M.P., Minister for Regional Infrastructure and Services

SCHEDULE

Column 1

Land District: Quirindi.

Column 2 Central North Livestock Health and Pest Authority.

Livestock Heath and Pest Authority District: Central North. Local Government Area: Liverpool Plains Shire Council. Locality: Warrah Creek. Being part of Reserve 56826 for water supply, camping and gravel pit purposes, notified in the New South Wales Government Gazette of 15 February 1924, being an area of about 575 square metres and identified as Lot 1 in DP 1088159, Parish Gregson, County Buckland, revoked this day. File No.: TH79 R 9.

ADDITION TO RESERVED CROWN LAND

PURSUANT to section 88 of the Crown Lands Act 1989, the Crown land specified in Column 1 of the Schedule hereunder, is added to the reserved land specified opposite thereto in Column 2 of the Schedule.

> ANDREW STONER, M.P., Minister for Regional Infrastructure and Services

SCHEDULE

Column 1

Land District: Quirindi. Local Government Area: Liverpool Plains Shire Council. Locality: Warrah Creek. Lot 1, DP No. 1088159, Parish Gregson, County Buckland. Area: About 575 square metres. File No.: TH79 R 9. Column 2

Reserve No.: 88668. Public Purpose: Public hall and public recreation. Notified: 14 July 1972. Lot 88, DP No. 751016, Parish Gregson, County Buckland. Lot 92, DP No. 751016, Parish Gregson, County Buckland. Lot 93, DP No. 751016, Parish Gregson, County Buckland. New Area: 1.879 hectares. File No.: TH79 R 9. Note: This addition does not revoke any current reservations associated with the lots identified in columns 1 and 2.

ORDER – AUTHORISATION OF ADDITIONAL PURPOSE UNDER S121A

PURSUANT to s121A of the Crown Lands Act 1989, I authorise by this Order, the purpose specified in Column 1 to be an additional purpose to the declared purpose of the reserves specified opposite thereto in Column 2 of the Schedule.

ANDREW STONER, M.P., Minister for Regional Infrastructure and Services

SCHEDULE

Column 1 Rural Services. *Column 2* Reserve No.: 88668. Public Purpose: Public hall and public recreation. Notified: 14 July 1972. File No.: TH79 R 9.

NOTIFICATION OF CLOSING OF A ROAD

IN pursuance of the provisions of the Roads Act 1993, the road hereunder described is closed and the lands comprised therein cease to be public road and the rights of passage and access that previously existed in relation to the road is extinguished. Upon closing, title to the land, comprising the former public road, vests in the body specified in the Schedule hereunder.

> ANDREW STONER, M.P., Minister for Regional Infrastructure and Services

Description

Parish – Benelabri; County – Pottinger; Land District – Gunnedah; L.G.A. – Gunnedah

Road Closed: Lot 1, DP 1186630.

File No.: 09/01142.

Schedule

On closing, the land within Lot 1, DP 1186630 remains vested in the State of New South Wales as Crown land.

NOTICE OF ADDITIONAL PURPOSE PURSUANT TO SECTION 34A(2)(B) OF THE CROWN LANDS ACT 1989

PURSUANT to section 34A(2)(b) of the Crown Lands Act 1989, the Crown reserve specified in Column 2 of the Schedule is to be occupied for the additional purpose specified in Column 1 of the Schedule.

> ANDREW STONER, M.P., Minister for Regional Infrastructure and Services

SCHEDULE

Commin 1	Col	umn	1
----------	-----	-----	---

Agriculture, Grazing and Pipeline (Relevant Interest – S34A – Licence 517146). Column 2 Reserve No.: 83901. Public Purpose: Future public requirements. Notified: 6 July 1962. File No.: 13/11404.

WESTERN REGION OFFICE 45 Wingewarra Street (PO Box 1840), Dubbo NSW 2830 Phone: (02) 6883 5400 Fax: (02) 6884 2067

ALTERATION OF PURPOSE/CONDITIONS OF A WESTERN LANDS LEASE

IT is hereby notified that in pursuance of the provisions of section 18J, Western Lands Act 1901, the purpose and conditions of the undermentioned Western Lands Lease have been altered as shown.

> ANDREW STONER, M.P., Minister for Regional Infrastructure and Services

Administrative District – Balranald; Shire – Balranald; Parish of Euston; County of Taila

The purpose/conditions of Western Lands Lease 9829, being the land contained within Folio Identifier 4/1059036 have been altered from "Grazing" to "Conservation" effective from 1 August 2013.

As a consequence of the alteration of purpose and conditions rent will be assessed annually in line with the Western Lands Act 1901 and Regulations.

The conditions previously annexed to Western Lands Lease 9829 have been revoked and the following conditions have been annexed thereto.

CONDITIONS AND RESERVATIONS ATTACHED TO WESTERN LANDS LEASE WLL No. 9829

- (1) In the conditions annexed to the lease, the expression "the Minister" means the Minister administering the Western Lands Act 1901, and any power, authority, duty or function conferred or imposed upon the Minister by or under those conditions may be exercised or performed either by the Minister or by such officers of the Department of Trade and Investment as the Minister may from time to time approve.
- (2) In these conditions and reservations the expression "the Commissioner" means the Commissioner charged with the administration of the Western Lands Act 1901 ("the Act") in accordance with section 4(2) of the Act.
- (3) (a) For the purposes of this clause the term Lessor shall include Her Majesty the Queen Her Heirs and Successors the Minister and the agents servants employees and contractors of the Lessor Her Majesty Her Majesty's Heirs and Successors and the Minister.
 - (b) The lessee covenants with the Lessor to indemnify and keep indemnified the Lessor from and against all claims for injury loss or damage suffered by any person or body using or being in or upon the Premises or any adjoining land or premises of the Lessor arising out of the Holder's use of the Premises and against all liabilities for costs charges and expenses incurred by the Lessor in respect of the claim of any such person or body except to the extent that any such claims and demands arise wholly from any negligence or wilful act or omission on the part of the Lessor.
 - (c) The indemnity contained in this clause applies notwithstanding that this Lease authorised or required the lessee to undertake or perform the activity giving rise to any claim for injury loss or damage.

- (d) The lessee expressly agrees that the obligations of the Holder under this clause shall continue after the expiration or sooner determination of this Lease in respect of any act deed matter or thing occurring before such expiration or determination.
- (4) The rent of the lease shall be assessed in accordance with Part 6 of the Western Lands Act 1901.
- (5) The rent shall be due and payable annually in advance on 1 July in each year.
- (6) (a) "GST" means any tax on goods and/or services, including any value added tax, broad-based consumption tax or other similar tax introduced in Australia.

"GST law" includes any Act, order, ruling or regulation, which imposes or otherwise deals with the administration or imposition of a GST in Australia.

- (b) Notwithstanding any other provision of this Agreement:
 - (i) If a GST applies to any supply made by either party under or in connection with this Agreement, the consideration provided or to be provided for that supply will be increased by an amount equal to the GST liability properly incurred by the party making the supply.
 - (ii) If the imposition of a GST or any subsequent change in the GST law is accompanied by or undertaken in connection with the abolition of or reduction in any existing taxes, duties or statutory charges (in this clause "taxes"), the consideration payable by the recipient of the supply made under this Agreement will be reduced by the actual costs of the party making the supply that are reduced directly or indirectly as a consequence of the abolition of or reduction in taxes.
- (7) The lessee must pay all rates and taxes assessed on or in respect of the land leased during the currency of the lease.
- (8) The lessee must hold and use the land leased bona fide for the lessee's own exclusive benefit and shall not transfer, convey or assign the land or any portion thereof without having first obtained the written consent of the Minister.
- (9) The lessee must not enter into a sublease of the land leased unless the sublease specifies the purpose for which the land may be used under the sublease, and it is a purpose which is consistent with the purpose for which the land may be used under this lease.
- (10) If the lessee enters into a sublease of the land leased, the lessee must notify the Commissioner of the granting of the sublease within 28 days after it is granted.
- (11) The land leased must be used only for the purpose of **Conservation**.
- (12) The lessee must maintain and keep in reasonable repair all improvements on the land leased during the currency of the lease and must permit the Minister or

the Commissioner or any person authorised by the Minister or the Commissioner at all times to enter upon and examine the whole or any part of the land leased and the buildings or other improvements thereon.

- (13) The lessee must ensure that the land leased is kept in a neat and tidy condition to the satisfaction of the Commissioner and not permit refuse to accumulate on the land.
- (14) Upon termination or forfeiture of the lease the Commissioner may direct that the former lessee remove any structure or material from the land at his own cost and without compensation. Where such a direction has been given the former lessee must leave the land in a clean and tidy condition free from rubbish and debris.
- (15) The lessee must, within 1 year from the date of commencement of the lease or such further period as the Commissioner may allow, enclose the land leased, either separately or conjointly with other lands held in the same interest, with a suitable fence to the satisfaction of the Commissioner.
- (16) The lessee must undertake any fuel management and/ or provision of fire trail access in accordance with fire mitigation measures to the satisfaction of the NSW Rural Fire Service.
- (17) The lessee must ensure that any access tracks must be arranged in such a manner as to minimise the disturbance of any land surface.
- (18) The lessee must not erect or permit any person to erect any buildings or extend any existing buildings on the land leased except in accordance with plans and specifications approved by the Council of the local government area.
- (19) The lessee shall ensure that any European heritage sites, artefacts, buildings or other areas of significance will not be damaged, destroyed or defaced by either the lessee or other persons present on the leased land.
- (20) The lessee shall undertake any appropriate measures, at his/her own expense as ordered by the Commissioner to rehabilitate any degraded or disturbed areas.
- (21) The lessee must not destroy populations or any endangered or threatened species, damage the critical habitat of endangered species, populations and ecological communities or damage the habitat of any threatened species, populations or ecological communities scheduled in the Threatened Species Conservation Act 1995 on any part of the lease whilst using the lands for the purpose of "recreational hunting" and shall prevent any other person from doing the same.
- (22) The lessee must within three months from the date of addition of these conditions to the lease erect and maintain to the satisfaction of the Commissioner a stock proof fence around the whole of the lease.
- (23) The lessee must ensure that during the term of the lease all domestic stock is excluded from the lease.
- (24) The Conservation Area partly covers Travelling Stock Reserve 30108 and suitable arrangements must be made with the relevant Livestock Health & Pest Authority. If suitable arrangements cannot be made with the Livestock Health & Pest Authority, the matter will be determined by the Commissioner.

- (25) The lessee must not clear any vegetation or remove and timber, fallen logs or rocks within the leased area unless written approval has been granted by either the Commissioner or the Minister.
- (26) These conditions are in addition to any and all conditions set out in Property Vegetation Plan for Euston Station (17PVP00105) approved 16 August 2013.
- (27) The area set aside for Conservation covers the whole of the lease and occupies 1383 ha.
- (28) The lessee is permitted to undertake activities that are directly associated with either Scientific Research, Field Studies or Education purposes.

ORDER – AUTHORISATION OF ADDITIONAL PURPOSE UNDER S121A

PURSUANT to s121A of the Crown Lands Act 1989, I authorise by this Order, the purpose specified in Column 1 to be an additional purpose to the declared purpose of the reserves specified opposite thereto in Column 2 of the Schedule.

ANDREW STONER, M.P., Minister for Regional Infrastructure and Services

SCHEDULE

Column 1 Urban Services. Column 2 Reserve No :

Reserve No.: 230050. Public Purpose: Public recreation. Notified: 23 September 1988. File No.: WL88 R 148.

NOTICE OF ADDITIONAL PURPOSE PURSUANT TO SECTION 34A(2)(B) OF THE CROWN LANDS ACT 1989

PURSUANT to section 34A(2)(b) of the Crown Lands Act 1989, the Crown reserve specified in Column 2 of the Schedules is to be occupied for the additional purpose specified in Column 1 of the Schedules.

> ANDREW STONER, M.P., Minister for Regional Infrastructure and Services

SCHEDULE 1

Column 1	
Storage Area and	Busin

Storage Area and BusinessReserve No.: 1013830.Purposes (Relevant Interest –Public Purpose: FutureSection 34A –public requirements.Licence RI 515141).Notified: 29 June 2007.File No.: 13/09858.

Column 2

SCHEDULE 2

Column 1

Dugout (Relevant Interest – S34A – Licence 515828).

Column 2 Reserve No.: 1013834. Public Purpose: Future public requirements. Notified: 29 June 2007.

File No.: 13/10915.

WATER

WATER ACT 1912

Gradys Creek Water Source, Collins Creek and Unnamed Watercourse

AN application for a water supply work and use approval has been received from Darshan SINGH and Surinder SINGH for 65mm centrifugal pump and dam for irrigation and farming purposes on Lot 1, DP 965621.

Objections to the granting of this approval must be registered in writing to NSW Office of Water, PO Box 796, Murwillumbah NSW 2484, within 28 days of this notice. The objection must include your name and address and specify the grounds of objection (A002019).

Any queries please call (02) 6676 7381.

BRETT McCULLOCH, Water Regulation Officer.

Other Notices

ANTI-DISCRIMINATION ACT 1977 NSW

Exemption Order

UNDER section 126 of the Anti-Discrimination Act 1977, an exemption is granted from sections 8 and 51 of the Anti-Discrimination Act 1977 NSW, to Sydney Story Factory, to advertise, recruit and employ an Indigenous person for a paid part-time (two days per week) Internship.

This exemption will remain in force for a period of two years from the date given.

Dated this 5th day of August 2013.

STEPAN KERKYASHARIAN, AO, President, Anti-Discrimination Board of NSW

APPRENTICESHIP AND TRAINEESHIP ACT 2001

NOTICE is given that the following recognised traineeship vocation has been repealed under section 5 of the Apprenticeship and Traineeship Act 2001:

• Manufacturing Production Support.

ASSOCIATIONS INCORPORATION ACT 2009

Cancellation of Incorporation pursuant to Section 72

TAKE notice that the incorporation of the following associations is cancelled by this notice pursuant to section 72 of the Associations Incorporation Act 2009.

Cancellation is effective as at the date of gazettal.

Hornsby Anglican Chinese Church in the Community Incorporated – INC9889151

Condor Flying Club Incorporated – INC9889192

The 40K Home Foundation Incorporated - INC9884630

The Climate Council Incorporated - INC9890359

Woodstock Harmonica Association Australia Incorporated - INC9897808

Armidale Baby Expo Incorporated - INC9895243

Parkes Rural Women's Gathering Incorporated – INC9895942

Dated 7th day of August 2013.

ROBYNE LUNNEY, Delegate of the Commissioner, NSW Fair Trading

ASSOCIATIONS INCORPORATION ACT 2009

Cancellation of Incorporation pursuant to Section 76

TAKE notice that the incorporation of the following associations are cancelled by this notice pursuant to section 76 of the Associations Incorporation Act 2009.

The Most Noble Order of Rizal, NSW Commandery Incorporated – INC9881775

- Sydney Harbour Business Association Incorporated INC9889603
- Tacking Point Tavern 4wd Club Incorporated INC9884192
- Young Aero Club Incorporated Y2166429

East Bowral Baptist Church Incorporated - INC9877376

Makedon Ski Golf Club Incorporated - INC9886655

Coffs Harbour Ice Broomball Club Inc - INC9885381

- Get High On Life Inc INC9881626
- The Band Club Sydney Australia Incorporated INC9889417

Illawarra Tourism Incorporated - Y2315932

- Australian Holstein Genetics Incorporated INC9886621
- Public Affairs Education Centre Incorporated INC9888757
- The Zipper Club Incorporated INC9882180

Wakehurst Pistol Club Inc – Y0074105

- Aus-Pacific Social Club Incorporated INC9888918
- Sydney Wildlifeworld Conservation Foundation Incorporated – INC9886256
- H M G Cruising Club Incorporated INC9886410
- Australia Committee for Joint Construction of Beijing Aquatic Centre 2008 by Overseas Chinese Incorporated – INC9882163
- Sydney Social Forum Fund Incorporated INC9881761
- Nepean District Racing Pigeon Federation Incorporated - INC9881284
- Friends of the Central Coast Conservatorium Youth Band Inc – Y2538317
- Ruccus Incorporated INC9886869
- Lisa Entertainment Incorporated INC9888854
- Impact Evangelism Inc Y1218346
- Mortgage Brokers Association of Australia Incorporated - INC9881824
- Gunedoo Child and Family Trauma Counselling Incorporated – Y0498310
- Nelson Bay Blues Rugby League Football Club Incorporated – INC9885010

Original Moree Boomerangs Incorporated - INC9889985

Sydney Social Forum Fund Incorporated - INC9881761

Syrona Institute Incorporated - INC9886433

Arena Sorting Australia Incorporated - INC9897402

Bhavana Incorporated - INC9889498

Bourke/Brewarrina R.L.F.C. Incorporated - INC9887021

Nullica Lodge Incorporated - Y1013910

Cancellation is effective as at the date of gazettal.

Dated this 6th day of August 2013.

ROBYNE LUNNEY, Delegate of the Commissioner, NSW Fair Trading

CONTAMINATED LAND MANAGEMENT ACT 1997

Environment Protection Authority

Declaration of Significantly Contaminated Land (Section 11 of the Contaminated Land Management Act 1997)

Declaration Number 20131102; Area Number 3319

THE Environment Protection Authority (EPA) declares the following land to be significantly contaminated land under the Contaminated Land Management Act 1997 ("the Act"):

1. Land to which this declaration applies ("the site")

This declaration applies to Lot 191, DP 1066404 known as 161 Fallon Street, Albury, in the local government area of Albury City Council. A map of the site is available for inspection at the offices of the Environment Protection Authority, 59 Goulburn Street, Sydney NSW 2000.

2. Nature of contamination affecting the site:

The EPA has found that the site is contaminated with the following substances ("the contaminants"):

• Chlorinated hydrocarbons including dichloromethane and tetrachloroethene.

3. Nature of harm that the contaminants have caused:

The EPA has considered the matters in s.12 of the Act and for the following reasons has determined that the land is contaminated and that the contamination is significant enough to warrant regulation under the Act:

- groundwater is contaminated with chlorinated hydrocarbons including dichloromethane and tetrachloroethene;
- the contaminated groundwater has migrated offsite beneath the adjoining roadway and footpath and may continue to migrate towards industrial areas;
- trichloroethene and tetrachloroethene soil vapour concentrations exceed environmental health criteria;
- there is a risk to workers undertaking excavations from exposures to chlorinated hydrocarbon vapours which may occur in excavations/ service utilities in the impacted areas; and,
- there may be risks to any users of groundwater in the impacted areas.

4. Further action under the Act

The making of this declaration does not prevent the carrying out of voluntary management of the site and any person may submit a voluntary management proposal for the site to the EPA.

5. Submissions invited

The public may make written submissions to the EPA on:

- Whether the EPA should issue a management order in relation to the site; or
- Any other matter concerning the site.

Submissions should be made in writing to:

Manager Contaminated Sites, Environment Protection Authority, PO Box A290, Sydney South NSW 1232, or faxed to (02) 9995 5930, by not later than 6th September 2013. Dated: 6th August 2013.

NIALL JOHNSTON, Manager, Contaminated Sites, Environment Protection Authority

Note:

Management order may follow

If management of the site or part of the site is required, the EPA may issue a management order under s.14 of the Act.

Amendment/Repeal

This declaration may be amended or repealed. It remains in force until it is otherwise amended or repealed. The subsequent declaration must state the reasons for the amendment or repeal (s.44 of the Act).

Information recorded by the EPA

Section 58 of the Act requires the EPA to maintain a public record. A copy of this significantly contaminated land declaration will be included in the public record.

Information recorded by councils

Section 59 of the Act requires the EPA to give a copy of this declaration to the relevant local council. The council is then required to note on its planning certificate issued pursuant to s.149 (2) of the Environmental Planning and Assessment Act 1979 that the land is declared significantly contaminated land. The EPA is required to notify council as soon as practicable when the declaration is no longer in force and the notation on the s.149 (2) certificate is no longer required.

Relationship to other regulatory instrument

This declaration does not affect the provisions of any relevant environmental planning instruments which apply to the land or provisions of any other environmental protection legislation administered by the EPA.

CONTAMINATED LAND MANAGEMENT ACT 1997

Environment Protection Authority

Declaration of Significantly Contaminated Land (Section 11 of the Contaminated Land Management Act 1997)

Declaration Number 20131103; Area Number 3318

THE Environment Protection Authority (EPA) declares the following land to be significantly contaminated land under the Contaminated Land Management Act 1997 ("the Act"):

1. Land to which this declaration applies ("the site")

The site includes the land listed below;

• All of Lot 1000 in DP 1168068.

The site is in the Parish of Kahibah, which fall within the area bounded by the thick black line marked on the attached map – Figure 1: Declared area.

2. Nature of contamination affecting the site:

The EPA has found that the site is contaminated with petroleum including the following substances ("the contaminants"):

- Benzene
- Total Petroleum Hydrocarbons (TPH)

- Polycyclic Aromatic Hydrocarbons; and
- Lead

3. Nature of harm that the contaminants may cause:

The EPA has considered the matters in s.12 of the Act and for the following reasons has determined that the land is contaminated and that the contamination is significant enough to warrant regulation under the Act:

- groundwater is contaminated with volatile aromatic hydrocarbons at concentrations exceeding relevant criteria;
- the contaminants include benzene
- the contaminants in groundwater have migrated offsite and may continue to migrate offsite towards residential areas, and
- workers may become exposed to vapours when working in excavations.

4. Further action under the Act

The making of this declaration does not prevent the carrying out of voluntary management of the site and any person may submit a voluntary management proposal for the site to the EPA. If the proposal satisfies the requirements of s.17 of the Act, the EPA may agree not to issue a management order to the person or persons bringing the proposal.

5. Submissions invited

The public may make written submissions to the EPA on:

- Whether the EPA should issue a management order in relation to the site; or
- Any other matter concerning the site.

Submissions should be made in writing to:

Manager Contaminated Sites, Environment Protection Authority, PO Box A290, Sydney South NSW 1232, or faxed to (02) 9995 5930,

by not later than 6 September 2013.

Dated: 6 August 2013.

NIALL JOHNSTON, Manager Contaminated Sites, Environment Protection Authority

Note:

Management order may follow

If management of the site or part of the site is required, the EPA may issue a management order under s.14 of the Act.

Amendment/Repeal

This declaration may be amended or repealed. It remains in force until it is otherwise amended or repealed. The subsequent declaration must state the reasons for the amendment or repeal (s.44 of the Act).

Information recorded by the EPA

Section 58 of the Act requires the EPA to maintain a public record. A copy of this significantly contaminated land declaration will be included in the public record.

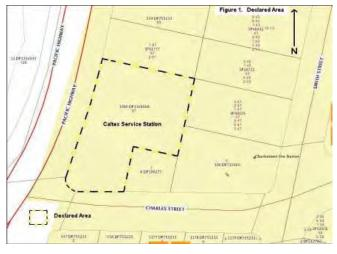
Information recorded by councils

Section 59 of the Act requires the EPA to give a copy of this declaration to the relevant local council. The council is then

required to note on its planning certificate issued pursuant to s.149 (2) of the Environmental Planning and Assessment Act that the land is declared significantly contaminated land. The EPA is required to notify council as soon as practicable when the declaration is no longer in force and the notation on the s.149 (2) certificate is no longer required.

Relationship to other regulatory instrument

This declaration does not affect the provisions of any relevant environmental planning instruments which apply to the land or provisions of any other environmental protection legislation administered by the EPA.



PASSENGER TRANSPORT REGULATION 2007

Clause 76(1)(c) Designation of Routes and Railway Lines

Orders

Ferry Services operated by Harbour City Ferries

TRANSPORT for NSW, pursuant to Clause 76 of the Passenger Transport Regulation 2007, does by this Order designate each of the following routes as a route for which a smartcard may be used:

- 1. Neutral Bay service between Circular Quay, Kirribilli, North Sydney, Neutral Bay and Kurraba Point operated by Harbour City Ferries.
- 2. Mosman Bay service between Circular Quay, Mosman Bay, Old Cremorne, South Mosman and Cremorne Point operated by Harbour City Ferries.
- 3. Taronga Zoo service between Circular Quay and Taronga Zoo operated by Harbour City Ferries.
- 4. Eastern Suburbs service between Circular Quay, Watsons Bay, Rose Bay, Double Bay, Darling Point and Garden Island operated by Harbour City Ferries.

Rail passenger services

Transport for NSW, pursuant to Clause 76 of the Passenger Transport Regulation 2007, does by this Order designate each of the following railway lines as a railway line for which a smartcard may be used:

- 1. The Eastern Suburbs line from Central station to Bondi Junction station, including Town Hall station, Martin Place station, Kings Cross station, Edgecliff station and Bondi Junction station.
- 2. The City Circle line between Central, Town Hall, Wynyard, Circular Quay, St James and Museum stations

Date of effect and revocation of previous Orders

These Orders take effect on 12 August 2013.

All previous Orders designating a route or railway line under Clause 76(1)(c) are revoked.

Dated: 5 August 2013.

FERGUS GAMMIE, Deputy Director-General, Transport Services (a Delegate of Transport for NSW)

RURAL FIRES ACT 1997

Local Bush Fire Danger Period Variation

PURSUANT to section 82 of the Rural Fires Act 1997, as amended, the Commissioner of the NSW Rural Fire Service, following consultation with the local stakeholders, declares the following Local Bush Fire Danger Period Variation:

Area of Variation:

Cessnock City Council.

Maitland City Council.

The Local Bush Fire Danger period has been revoked for the period 1 September until 30 September each year.

During this period permits pursuant to section 87 of the Rural Fires Act 1997, as amended, will not be required for the lighting of fire for the purposes of land clearance or fire breaks.

Dated: 5 August 2013.

ROB ROGERS, AFSM, Deputy Commissioner, Director Operational Services (delegate)

RURAL FIRES ACT 1997

Local Bush Fire Danger Period Variation

PURSUANT to section 82 of the Rural Fires Act 1997, as amended, the Commissioner of the NSW Rural Fire Service, following consultation with the local stakeholders, declares the following Local Bush Fire Danger Period Variation:

Area of Variation:

Mid Coast District Incorporating:

Greater Taree City Council.

Port Macquarie-Hastings Council.

The Local Bush Fire Danger period has been extended for the period 1 September until 30 September 2013.

During this period permits pursuant to section 87 of the Rural Fires Act 1997, as amended, will be required for the lighting of fire for the purposes of land clearance or fire breaks.

Dated: 5 August 2013.

ROB ROGERS, AFSM, Deputy Commissioner, Director Operational Services (delegate)

PRIVATE ADVERTISEMENTS

COUNCIL NOTICES

BALLINA SHIRE COUNCIL

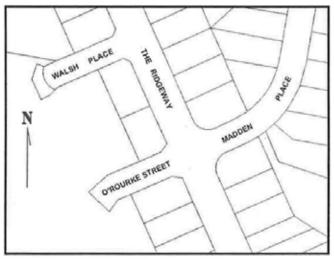
Roads Act 1993, Section 162

Naming of Public Roads

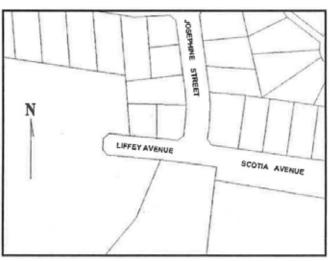
NOTICE is hereby given that Ballina Shire Council in accordance with the Roads Act 1993, has approved names for renamed roads at Cumbalum:

Previous Road Name New Road Name

Chilcott Circuit (shown on O'Rourke Street. DP 1058129, opposite Madden Place).



Previous Road Name Scotia Avenue (shown on DP 1170182, west from Josephine Street). New Road Name Liffey Avenue.



P. HICKEY, General Manager, Ballina Shire Council, PO Box 450, Ballina NSW 2478. [7125]

BLACKTOWN CITY COUNCIL

Local Government Act 1993

Land Acquisition (Just Terms Compensation) Act 1991

Notice of Compulsory Acquisition of Land

BLACKTOWN CITY COUNCIL declares with the approval of Her Excellency the Governor that the land described in the Schedule 1 below, excluding the interests described in Schedule 2 below and excluding any mines or deposits of minerals in the land is acquired by compulsory process in accordance with the provisions of the Land Acquisition (Just Terms Compensation) Act 1991, for infrastructure drainage. Dated at Blacktown, this 24th day of July 2013. GLENNYS JAMES, Acting General Manager, Blacktown City Council, PO Box 63, Blacktown NSW 2148.

SCHEDULE 1

Lot 1, DP 1183618.

SCHEDULE 2

Easement for transmission line 30.48 wide affecting part of the land above described shown so burdened in DP 641562, registered under number G592643.

Easement vested in Prospect Electricity registered under number O631646.

Easement for water supply appurtenant to the land above described, DP 641562.

Right of Carriageway appurtenant to the land above described, DP 641562. [7126]

GOLDENFIELDS WATER COUNTY COUNCIL

Local Government Act 1993

Land Acquisition (Just Terms Compensation) Act 1991

Notice of Compulsory Acquisition of Land

GOLDENFIELDS WATER COUNTY COUNCIL declares with the approval of Her Excellency the Governor that the land and easements described in the Schedule below, excluding any mines or deposits of minerals in the land, are acquired by compulsory process in accordance with the provisions of the Land Acquisition (Just Terms Compensation) Act 1991, for water supply for pipeline, access and a reservoir. Dated at Temora, this 2nd day of August 2013. ANDREW GRANT, General Manager, Goldenfields Water County Council, PO Box 220, Temora NSW 2666.

SCHEDULE

Lot 3, DP 1176726.

Easement for water supply 6 wide over Lot 4, DP 1176726. Right of access 10 wide over Lot 4, DP 1176726. [7127]

SUTHERLAND SHIRE COUNCIL

Roads Act 1993

Roads (General) Regulation 2008, Part 2, Division 2

Naming of Roads

NOTICE is hereby given that Sutherland Shire Council, in pursuance of section 162 of the Roads Act 1993 and Part 2 of the Roads (General) Regulation 2008, has named the following road:

Location	Name
Unnamed pathway between	Claire Hargreaves
12-14 Beachcomber Avenue and	Walk.
11-13 Bombora Avenue, Bundeena.	

The above road names were advertised and no objections to the proposed names have been received. JOHN RAYNER, General Manager, Sutherland Shire Council, Locked Bag 17, Sutherland NSW 1499. [7128]

TENTERFIELD SHIRE COUNCIL

Local Government Act 1993, Section 553

Extension of Water mains

NOTICE is given in accordance with section 553 of the Local Government Act 1993, by Tenterfield Shire Council that water mains have been extended as described in the accompanying Schedule in Tenterfield and Jennings. Properties located within the prescribed distance of the new water mains will be liable for water supply service availability charge as from the expiration of twenty-one (21) days after the publication of this notice, or the date of connection of the property to the water main, whichever is earlier. A separate notice will be issued to affected property owners within 21 days of this notice confirming this notification. ALLAN SHORTER, Acting General Manager, Tenterfield Shire Council, PO Box 214, Tenterfield NSW 2372.

SCHEDULE

East Street, Tenterfield

From the existing water mains located on the northern footpath of Cowper Street at the intersection of East Street for a distance of 329 metres in a southerly direction along the eastern footpath of East Street. [7129]

TENTERFIELD SHIRE COUNCIL

Local Government Act 1993, Section 553

Extension of Sewer mains

NOTICE is given in accordance with section 553 of the Local Government Act 1993, by Tenterfield Shire Council that sewer mains have been extended as described in the accompanying Schedule. Properties located within the prescribed distance and are capable of being connected to the new sewer mains will be liable for the annual sewerage charge. Land which is not connected to these mains shall become liable for the sewerage local rate after sixty (60)

days from the date of this notice. Land connected before the expiration of the sixty (60) days shall be liable for the local rate from the date of connection. A separate notice will be issued to affected property owners within 60 days of this notice confirming this notification. ALLAN SHORTER, Acting General Manager, Tenterfield Shire Council, PO Box 214, Tenterfield NSW 2372.

SCHEDULE

East Street, Tenterfield

From existing sewer mains on western side of the road reserve on East Street adjacent to Lot 3, DP 1116643, south for 38.74 metres to road reserve adjacent to Lot 4, DP 1116643. Then east for 120.39 metres through East Street road reserve and proposed Lots 1 and 2 of Lot 18, DP 1153064. At the point where the sewer mains enters the western boundary of proposed Lot 2 of Lot 18, DP 1153064, continues south for 270.24 metres, within proposed Lots 3, 4, 5, 6, 7 and 8 of Lot 18, DP 1153064. [7130]

COMPANY NOTICES

Notice of appointment as liquidator.–GIRILAMBONE RSL CIVIC CLUB CO-OPERATIVE LIMITED.–Take notice that following upon the giving by the Registrar on 18 July 2013, of a certificate under section 324 of the Co-operatives Act 1992, in relation to the abovementioned co-operative, the undersigned was on 18 July 2013, appointed as the liquidator of the co-operative. Dated 1 August 2013. PAUL CAMPION, Liquidator, 10 Bank Street, Wellington NSW 2820. [7131]

NOTICE of dissolution of partnership.–BELOW PAR RECORDS PARTNERSHIP.–Notice is hereby given that the partnership known as the "Below Par Records Partnership" previously subsisting between EMI BP Investment Pty Ltd (ACN 123 536 247) of 18 Hutchinson Street, Surry Hills NSW 2010 and Bill and Teds Excellent Adventure Pty Ltd (ACN 123 539 784), has been dissolved as of 29 July 2013. DAVID VINCENT, Company Secretary, EMI BP Investment Pty Ltd, of 18 Hutchinson Street, Surry Hills NSW 2010, tel. (02) 9320 3000. [7132]

NOTICE of final general meeting.-KUDAT PTY LIMITED, ACN 000 413 967 (in voluntary liquidation).-In accordance with section 509 of the Corporations Act notice is hereby given that the Final General Meeting of the above named Company will be held at 2/131 Clarence Street, Sydney NSW 2000, on 11th September 2013, at 10:00 a.m., for the purpose of having laid before it by the liquidator an account showing how the winding up has been conducted and the manner in which the assets of the company have been distributed and a hearing of an explanation of the account by the liquidator and to authorise the Liquidator to destroy all books and records of the Company on completion of all duties. Dated 5th August 2013. F. MacDONALD, Liquidator, c.o. K. B. Raymond & Co, Chartered Accountants, Level 2, 131 Clarence Street, Sydney NSW 2000 (GPO Box 4684, Sydney NSW 2001), tel. (02) 9299 6521. [7133]



Government Gazette

OF THE STATE OF NEW SOUTH WALES

Number 101

Friday, 9 August 2013

Published under authority by the Department of Premier and Cabinet

PUBLIC SECTOR NOTICES

CHIEF EXECUTIVE SERVICE

Appointment under Section 12

THE Public Service Commissioner, under delegation from the Premier and pursuant to the provisions of the Public Sector Employment and Management Act 2002, has appointed the officer listed below to the chief executive service position as specified:

Fire and Rescue NSW

Mr Gregory MULLINS, Commissioner [5 July 2013 to 4 July 2018].

The Hon. M. GALLACHER, M.L.C., Minister for Police and Emergency Services ISSN 0155-6320

Authorised to be printed TONY DUCKMANTON, Government Printer.